Magmatic Evolution and Alteration Geochemistry of the Black Mountain Southeast Porphyry Copper-Gold Deposit, Baguio Mineral District, Luzon, Philippines

Gabriel Sweet, BA



Submitted in fulfillment of the requirements for the degree of Masters of Science

May, 2011

The Black Mountain porphyry Cu-Au deposit is located in the central-western portion of the Baguio mineral district, Philippines, approximately six kilometers southwest of Baguio City in the Upper Bued River. It consists of two orebodies hosted within the Black Mountain Intrusive Complex (BMIC). The 'Main' or 'Kennon' orebody occurs at the northwest end of the elongate intrusive complex. Main was block caved from 1969 - 1983 and had a preproduction reserve of 47 Mt at 0.38% Cu and 0.35 g/t Au + 0.01% Mo. The Southeast orebody was block caved from 1977 – 1983 from surface at 790 meters to a subsurface elevation of 560 meters and had a preproduction reserve of 15 Mt ~0.37% Cu + 0.26 g/t Au. The Southeast orebody has a surface expression that is approximately 150 meters wide and 600 meters long, trending northwest.

Sampling and detailed mapping at a 1:1000 scale of the Black Mountain Southeast area has identified six intrusive phases, termed the Black Mountain Southeast Intrusive Suite (BMSIS). From oldest to youngest, these are: the hornblende megacrystic Liw-Liw Creek basaltic dikes (LLC), the quartz vein stockworked and quartz flooded early mineralization diorite plug that is the main host of mineralization at Black Mountain Southeast (EMD), the plagioclase and variably hornblende-phyric diorite stock and dikes (PHD), the hornblende megacrystic and clotted gabbro dikes (HMG), the hornblende clotted basalt dikes (HCB), and a series of young aphanitic to plagioclase microphenocrystic mafic dikes (AM). Over the lifetime of the porphyry system, they mark a temporal shift in composition from mafic to felsic to mafic. These rocks are derived from low- to medium-K calc-alkaline island arc melts. U-Pb and ⁴⁰Ar-³⁹Ar dating has confirmed the relative chronology of intrusive phases, and major and trace element whole rock geochemistry confirms the temporal shift from mafic to felsic to mafic magmas. Isotope systematics (Rb-Sr and Sm-Nd) show that both radiogenic Sr and Nd increase during the lifetime of the Black Mountain Southeast system. Major element geochemistry of hornblende phenocrysts indicate two spatially and/or temporally distinct crystallization events; one occurred at shallower levels as a product of quenching

i

intermediate magma, whereas the other occurred at deeper crustal levels in the presence of mafic magmas.

The magmas of Black Mountain Southeast porphyry system are a product of complex sub-arc generative mechanisms and intra-crustal modification: Liw-Liw Creek magmas were generated and emplaced prior to ~3.2 Ma, possibly as a product of resumed subduction of an aseismic seamount chain. Locally compressive tectonics facilitated intra-crustal stagnation and the subsequent fractional crystallization of a Liw-Liw Creek magma chamber. A second mafic melt (a hybrid mixture of evolved slab-derived basalt and primitive depleted mantle wedge material) was generated and, upon ascension into the crust, underplated the crystallizing Liw-Liw Creek magma chamber. The additional heat and volatiles provided by the hybrid melt resulted in partial melting at the base of the magma chamber and possibly energized the remaining melt within the intrusion, giving rise to felsic and intermediate partial melt products (as a mixture of the hybrid magma and partial melt product) as well as mineralizing fluids. A shift to local extension allowed for the emplacement of the partial melt products, and a gradual increase in the representation of the hybrid mafic melt in the upper porphyry system.

Alteration associated with the Black Mountain Southeast orebody constitutes an early sub-circular zone of potassic alteration (quartz+biotite) imposed over the central plug of EMD that is spatially and temporally linked to mineralization, followed outward by a contemporaneous propylitic alteration halo (epidote+chlorite+carbonates). A later northwest-elongate zone of pyritic and sericitic alteration overprinted both of the earlier alteration assemblages. Weak phyllic alteration is present locally in quartz-pyrite veins crosscutting the Black Mountain Southeast area.

Trace element analysis of alteration epidote demonstrated a spatial chemical zonation within the propylitic alteration halo of the Black Mountain Southeast system for a suite of pathfinder elements, originally defined by the AMIRA P765 project to be used for regional porphyry exploration (Zn, Sn, Mo, Cu, La, Y, Zr, Sr, As, Pb, Sb, U, Bi). Comparison of the alteration epidote trace element compositions with the trace element compositions of the host rocks and host phenocrysts suggested that for the majority of the suite of elements examined, host rock chemistry did not have an impact on epidote trace

ii

element composition. However, a weak correlation between epidote, whole rock and plagioclase phenocryst Sr composition was detected. It is therefore recommended that Sr be discarded from the possible suite of pathfinder elements.

Acknowledgements

I would like to extend my heartfelt gratitude to my primary advisor, Dr. Peter Hollings, for the help, the advice, the encouragement, the patience and most of all the opportunity. Your facilitation of this project and all of the travel, lab work and wonderful experiences it entailed was (and will continue to be) deeply appreciated. To my second supervisor, Dr. David Cooke, I cannot thank you enough for the guidance you gave me while in Tasmania and the Philippines, as well as the continued input and encouragement throughout my work. Again, I thank you both for what has been an amazing formal introduction to economic geology.

All of the AMIRA P765A research team members for their input, support and friendliness towards this American standing out like a sore thumb in Tasmania; Zhaoshan Chang, Jeff Hedenquist, Nick Jansen, Bruce Gemmell, Huayong Chen, Noel White, Jamie Wilkinson and Clara Wilkinson. My thanks to Mike Baker for providing support and knowledge in the field and lab, as well as a place to live while in Hobart.

My gratitude to all of the sponsors of the P765A project, AMIRA (especially Alan Goode), the NSERC CRD program and the SEG, for providing and facilitating the financial backing for the project and my research. I would like to thank Anglo American geologists Paddy Waters and Rene Gonzales for their input on much of my work and their support in providing field materials, and Norman Tamayo for his help in Manila.

My deepest appreciation goes to the entire CODES faculty and students (and those related to them) who provided input, guidance and a much-needed break from time-to-time, and made me feel at home while in Hobart; Isa, Jam, Anita, Nathan, Lindsey, Helen, Nick, Hugo, Sarah, Karsten, Heidi, Keith, Emily, Reed, Steve, Tony, Anthony, Leonid and everyone else.

My thanks to the Lakehead University faculty, students and alumni for their support and friendship during my time there; Dr. Kissin, Dr. Conly, Dr. Hill, Scott, Corey, Marc, Ben, Larissa, John, Maura, Adam, Shankie and Roisin.

My thanks to the staff of MIT and Carleton University (Ottawa) for the use of their Laboratory equipment.

Finally, I would like to thank my family and friends back home for their seemingly unyielding support and encouragement over the last two and a half years. Thank you guys...

Table of Contents

Chapter 1	
Introduction	1
1.2 This Thesis	3
1.2.1 Objectives	3
1.2.2 Methods	3
Chapter 2	
Background Geology	5
2.1 Geography and Location	5
2.2 Tectonic Framework	
2.2.1 Regional Tectonic History of the Philippines and Southeast Asia	8
2.2.2 Local Tectonics and Magmatism of the Baguio Mineral District	10
2.3 Geology of the Baguio Mineral District	14
2.3.1 Volcanic and Sedimentary Units	14
2.3.2 Intrusive Units	21
2.4 Baguio Mineral District Deposits and Mineralization	
2.4.1 History of Exploration and Development	27
2.4.2 Porphyry Centers and Related Skarn Mineralization	
2.5.3 Epithermal-type mineralization	
2.5 Summary	
Chapter 3	
Chapter 3 Intrusive History of the Black Mountain Porphyry Southeast Cu-Au Deposit	
Intrusive History of the Black Mountain Porphyry Southeast Cu-Au Deposit	
Intrusive History of the Black Mountain Porphyry Southeast Cu-Au Deposit 3.1 Introduction	
Intrusive History of the Black Mountain Porphyry Southeast Cu-Au Deposit 3.1 Introduction	
Intrusive History of the Black Mountain Porphyry Southeast Cu-Au Deposit 3.1 Introduction 3.2 Previous work 3.3 Methodology	38 38 40 42
Intrusive History of the Black Mountain Porphyry Southeast Cu-Au Deposit 3.1 Introduction 3.2 Previous work 3.3 Methodology	
 Intrusive History of the Black Mountain Porphyry Southeast Cu-Au Deposit 3.1 Introduction	
 Intrusive History of the Black Mountain Porphyry Southeast Cu-Au Deposit 3.1 Introduction	
 Intrusive History of the Black Mountain Porphyry Southeast Cu-Au Deposit 3.1 Introduction	
 Intrusive History of the Black Mountain Porphyry Southeast Cu-Au Deposit 3.1 Introduction	
 Intrusive History of the Black Mountain Porphyry Southeast Cu-Au Deposit 3.1 Introduction	
 Intrusive History of the Black Mountain Porphyry Southeast Cu-Au Deposit 3.1 Introduction	
 Intrusive History of the Black Mountain Porphyry Southeast Cu-Au Deposit 3.1 Introduction	
 Intrusive History of the Black Mountain Porphyry Southeast Cu-Au Deposit 3.1 Introduction	
 Intrusive History of the Black Mountain Porphyry Southeast Cu-Au Deposit 3.1 Introduction	
 Intrusive History of the Black Mountain Porphyry Southeast Cu-Au Deposit 3.1 Introduction	
 Intrusive History of the Black Mountain Porphyry Southeast Cu-Au Deposit 3.1 Introduction 3.2 Previous work 3.3 Methodology 3.3.1 Intrusive Phase Classification	
 Intrusive History of the Black Mountain Porphyry Southeast Cu-Au Deposit 3.1 Introduction	$ \begin{array}{cccccccccccccccccccccccccccccccccccc$
 Intrusive History of the Black Mountain Porphyry Southeast Cu-Au Deposit 3.1 Introduction 3.2 Previous work 3.3 Methodology 3.3.1 Intrusive Phase Classification	$ \begin{array}{r} 38\\38\\40\\42\\43\\43\\43\\43\\43\\47\\57\\61\\63\\63\\64\\64\\64\\64\\64\\64\\64\\64\\69\\69$

eochemistry and Petrogenesis	71
5.1 Introduction	
5.2 Previous Work	7
5.3 Whole Rock Geochemistry	
5.3.1 Element Mobility within the Black Mountain Southeast Intru	sive Suite7
5.3.2 Geochemistry of the Black Mountain Southeast Intrusive Sui	ite7
5.3.3 Geochemistry of Intrusive Phases	
5.4 Isotope Geochemistry	
5.5 Discussion	
5.5.1 The Black Mountain Porphyry Southeast System within the G	Context of the
Baguio mineral district	
5.5.2 Geochemical Evolution of the Black Mountain Porphyry Sou	theast System9
5.5.3 Isotopic Evolution of the Black Mountain Porphyry Southeas	st System9
5.5.4 Genesis of High-Si Melts in the Black Mountain Porphyry Se	outhoast System

Chapter 6	
Hornblende Geochemistry	
6.1 Introduction	
6.2 Methodology	
6.3 Geochemistry	
6.3.1 Micrprobe Variability	
6.3.2 Hornblende	
6.3.3 Plagioclase Feldspar	115
6.4 Discussion	118
6.4.1 Implications for Magmatic Components and Their Interactions	
6.4.2 Implications for Intra-crustal Magma Pooling and Crystallization	
6.5 Summary	

Chapter 7

Alteration and Green Rock Geochemistry of the Black Mountain Southeast Porph	nyry
System	123
7.1 Introduction	123
7.2 Alteration of the Black Mountain Southeast Porphyry System	123
7.2.1 Previous Research: A Model for Porphyry System Alteration	123
7.2.2 Alteration Assemblages at Black Mountain Southeast	125
7.2.3 Spatial and Temporal Implications	131
7.2.4 Summary	135
7.3 Whole Rock and Mineral Geochemistry	135
7.3.1 Previous Research	136
7.3.2 Methodology and Techniques	138
7.3.3 Geochemical Zonation Defined by Epidote Geochemistry	140

7.3.4 Epidote and Whole Rock Chemistry	145
7.3.5 Epidote and Primary Phenocryst Chemistry	
7.3.6 Chemical Mapping	
7.3.7 Summary and Implications	
Chapter 8	
A Paragenetic Model for the Black Mountain Porphyry Southeast System	
8.1 Introduction	170
8.2 The Mafic Underplating Model	
8.3 Mafic Underplating at Black Mountain Southeast	
8.3.1 Indications for Mafic Underplating	
8.3.2 Paragenetic Model for the Black Mountain Southeast	
8.3.2 Summary	
8.3 Implications for Magmatism within the Baguio District	
References	

APPENDICES

Appendix 1: Methodology and Laboratory Procedures

Appendix 1.1 – U-Pb Geochronlogy
Appendix 1.2 – ⁴⁰ Ar- ³⁹ Ar Geochronology
Appendix 1.3 – Whole Rock Geochemistry
Appendix 1.4 – Rb/Sr and Sm/Nd Isotopic Geochemistry
Appendix 1.5 – Electron Microprobe (University of Tasmania)
Appendix 1.6 – Electron Microprobe (Massachusetts Institute of Technology)
Appendix 1.7 - Laser Ablation-Inductively Coupled Plasma Mass Spectrometry

Appendix 2: Data

Appendix 2.1 – Whole rock geochemistry (Black Mountain Southeast)

- Appendix 2.2 Whole rock geochemistry (Pliocene intrusive centers of the Baguio mineral district)
- Appendix 2.3 Major element oxide compositions of hornblende rims and cores from Black Mountain Southeast (EMP)
- Appendix 2.4 Atoms per formula unit (a.p.f.u.) calculations for major element oxide compositions of hornblende rims and cores from Black **Mountain Southeast**

- Appendix 2.5 Major element oxide compositions of plagioclase rims and cores from Black Mountain Southeast (EMP)
- Appendix 2.6 Major and trace element compositions of epidote from the Black Mountain area (LA-ICPMS)
- Appendix 2.7 Major and trace element compositions of plagioclase from the Black Mountain area (LA-ICPMS)
- Appendix 2.8 Major and trace element compositions of hornblende from the Black Mountain area (LA-ICPMS)

List of Figures

Figure 2.1 Map of the Philippine arc system	6
Figure 2.2 Geology map of the Baguio mineral district	
Figure 2.3 Geodynamic model of late Miocene onwards evolution of the Taiwan-Luz	
Arc	
Figure 2.4 Generalized stratigraphic column for the volcano-sedimentary units of the	
Baguio district	16
Figure 2.5 Pugo formation field photographs	17
Figure 2.6 Zig-Zag formation field photographs	
Figure 2.7 Mirodor limestone field photograph	
Figure 2.8 Klondyke Formation field photographs	20
Figure 3.1 Lithological map of the Black Mountain Intrusive Complex	
Figure 3.2 Outline of the 2008 Black Mountain Southeast map area	
Figure 3.3 Field photography of access issues in the 2008 map area	
Figure 3.4 Lithological map of Black Mountain Southeast	
Figure 3.5 Liw-Liw Creek mafic dikes field photographs	
Figure 3.6 Liw-Liw Creek mafic dike photomicrographs	
Figure 3.7 Early mineralization diorite sample and field photographs	
Figure 3.8 Early mineralization diorite field photographs	
Figure 3.9 Plagioclase and variably hornblende-phyric diorite field photographs	
Figure 3.10 Plagioclase and variably hornblende-phyric diorite photomicrographs	
Figure 3.11 Aplite dikes cutting plagioclase and variably hornblende-phyric diorite	54
Figure 3.12 Field photography of hornblende megacrystic and clotted gabbro dikes	55
Figure 3.13 Photomicrographs of hornblende megacrystic and clotted gabbro dikes	56
Figure 3.14 Field photograph illustrating relative timing relationships	57
Figure 3.15 Photomicrographs of hornblende clotted basalt	
Figure 3.16 Field photographs illustrating relative timing relationships	61
Figure 4.1 Reported ages for the Black Mountain Intrusive Complex	
Figure 4.2 Sample locations of new U-Pb and Ar-Ar samples	. 67
Figure 4.3 Concordia plots for new U-Pb samples	
Figure 4.4 Ar-Ar plateau plots for new Ar-Ar samples	
Figure 5.1 Plots of major and trace element mobility in the Black Mountain Southeas	t
sample suite	. 73
Figure 5.2 Affinity classification for the Black Mountain Southeast sample suite	. 74
Figure 5.3 Total alkali-silica diagram for the Black Mountain Southeast sample suite	75
Figure 5.4 Aluminum-oxide normalized discriminator diagram	.76
Figure 5.5 Major element oxides vs. silica oxide	. 77
Figure 5.6 Primitive mantle normalized plots of individual intrusive phases	. 78
Figure 5.7 Chondrite normalized La/Sm ratios vs. silica oxide	. 79
Figure 5.8 Primitive mantle normalized high field strength element anomalies	
Figure 5.9 Trace elements vs. silica oxide	. 80
Figure 5.10 Compilation of Nd and Sr isotopic compositions for Pliocene intrusive re-	ocks
of the Baguio district	

Figure 5.11 Affinity classification for the Pliocene intrusive centers of the Baguio
mineral district
Figure 5.12 Total alkali-silica classification of the Pliocene intrusive centers of the
Baguio mineral district
Figure 5.13 Mafic indicator elements (MgO and V) vs. silica oxide for the Pliocene
intrusive centers of the Baguio mineral district
Figure 5.14 Temporal trends of Nd and Sr isotopic data for Pliocene intrusive rocks of the
Baguio mineral district
Figure 5.15 Temporal trends of Nd and Sr isotopic data within the Black Mountain
Intrusive Complex
Figure 6.1 Comparison of hornblende major element oxide compositions between the
University of Tasmania and MIT electron microprobe facilities
Figure 6.2 Group 1 hornblendes in LA puck and outcrop 105
Figure 6.3 Group 2 hornblendes in LA puck and outcrop 106
Figure 6.4 Location of hornblende samples 107
Figure 6.5 Major element classification of Black Mountain Southeast hornblendes 110
Figure 6.6 Major element variation between Group1 and Group 2 hornblendes 111
Figure 6.7 Major element oxide variations between hornblende rims and cores 114
Figure 6.8 Map of plagioclase feldspar sample locations
Figure 6.9 Major element compositional variation of feldspar phenocrysts 117
Figure 6.10 LA puck of zoned plagioclase phenocrysts with high Ca cores
Figure 7.1 Map of alteration and sample locations in the 2008 field area 126
Figure 7.2 Field and sample photography of potassic alteration
Figure 7.3 Photomicrographs of potassic alteration
Figure 7.4 Photomicrographs of propylitic alteration
Figure 7.5 Chlorite and carbonate alteration photomicrographs
Figure 7.6 Phyllic alteration photomicrographs and field photography
Figure 7.7 Photomicrographs of phyllic and propylitic alteration overlap
Figure 7.8 Epidote sample locations in the 2008 field area
Figure 7.9 Spatial zonation of pathfinder elements in epidote from Black Mountain
Southeast
Figure 7.10 Spatial zonation of pathfinder elements in epidote from Black Mountain
Southeast
Figure 7.11 Whole rock versus epidote pathfinder element concentrations
Figure 7.12 Whole rock versus epidote pathfinder element concentrations
Figure 7.13 Plagioclase versus epidote pathfinder element concentrations
Figure 7.14 Plagioclase versus epidote pathfinder element concentrations
Figure 7.15 Hornblende versus epidote pathfinder element concentrations
Figure 7.16 Hornblende versus epidote pathfinder element concentrations
Figure 7.17 Chemical map BA08GS026-A
Figure 7.18 Chemical map BA08GS026-B
Figure 7.19 Chemical map BA08GS035-A
Figure 7.20 Chemical map BA08GS035-B
Figure 7.21 Chemical map BA08GS036-A
Figure 7.22 Chemical map BA08GS047-A
Figure 7.23 Chemical map BA08GS047-B

Figure 7.24 Chemical map BA08GS052B-A	. 166
Figure 7.25 Example of variation in LA-ICPMS data collection due to surface irreg	gularity
on LA puck	. 168
Figure 8.1 Schematic model for the intrusive history and intracrustal evolution of the	he
Black Mountain Southeast porphyry system	. 175

List of Tables

Table 4.1 Summary of new and previously reported U-Pb and Ar-Ar ages for Black
Mountain Intrusive Complex rocks
Table 5.1 Compilation of Nd and Sr isotopic data for Pliocene intrusive rocks of the
Baguio district
Table 6.1 Mean sample average major element oxide compositions for hornblende 108
Table 6.2 Mean sample average atoms per formulat unit for hornblende
Table 7.1 Mean sample average pathfinder element concentrations in epidote, plagioclase
feldspar and hornblende, and corresponding whole rock values
Table 7.2 Individual LA-ICPMS spot analyses used to quantify chemical grain map
images

Introduction

1.1 The Baguio Mineral District and Black Mountain Southeast Over the last three million years, porphyry (e.g., Santo Tomas II; Imai, 2001), epithermal (e.g., Acupan; Cooke et al., 1996) and skarn (e.g., Thanksgiving; Callow, 1967) mineralization has made the Baguio mineral district of Northern Luzon, Philippines, one of the world's most prolific mineral provinces (Waters and Gonzales, 2005). Current estimates of total mineral wealth contained within these deposit types are in excess of 35 million ounces of gold and over 2.7 million tons of copper (Waters and Gonzales, 2005). Active mining and production for much of the 20th century focused on gold extraction from epithermal veins, leaving the porphyry Cu-Au-(Mo) mineralization underdeveloped and the region under-explored. However, recent exploration by AngloAmerican in the 1990s lead to the discovery of multiple porphyry prospects (e.g., Mexico and Nugget Hill; Waters, 1999; Waters and Gonzales, 2005), suggesting that there are substantial Cu and Au resources yet to be uncovered.

Early research into porphyry-style mineralization noted a broad genetic relationship between the low-grade, high tonnage deposits and stocks, plugs and dikes of intermediate to felsic calc-alkaline to alkaline magmas in island and continental arcs world-wide (e.g., Sillitoe, 1972; Sillitoe, 1973; Gustafson and Hunt, 1975). Later research into the generation of the porphyry mineralization specific to the Baguio district confirmed this connection, and established a genetic link between Pliocene calc-alkaline magmatism and onset of mineralization in the Baguio district (Sillitoe and Gappe, 1984; Sillitoe, 1989). More recent work has taken this connection a step further, and attempted to identify and track the changes in the geodynamics of the northern Philippine Arc system, as they pertain to sub-arc generation and intra-crustal emplacement of fertile magmas (e.g., Defant et al., 1989; Yumul et al., 1995; Sajona et al., 1999; Hollings, 2006; Polve et al., 2007; Hollings et al., in press). As such, numerous theories have been proposed for the Pliocene tectonic and magmatic history of the northern Philippine Arc and generation of fertile magmatism in the Baguio district. These include an arc polarity reversal in the late-Miocene from dominantly westward subduction to dominantly

1

eastward subduction (Yang et al., 1996), tearing in the down-going slab of South China Sea below the arc in the late-Miocene to early-Pliocene (Yang et al., 1996; Bautista et al., 1996, 2001), eastward subduction of an aseismic seamount chain below northern Luzon during the early-Pliocene (Yang et al., 1996; Hollings and Cooke, 2005) and shallowing of the eastward subducting slab (Yang et al., 1996; Hollings et al., in press). Despite the abundance of models for the late-Miocene to Pliocene magmatic and tectonic evolution of the Philippine Arc, there is one aspect of the geodynamic history that appears to be a common theme linked to the onset of mineralization: a major change in arc dynamics around five million years ago.

The Black Mountain Southeast Cu-Au-(Mo) porphyry system of the Black Mountain Intrusive Complex (Waters and Gonzales, 2005) lies at the southeast end of the Baguio mineral district's westernmost Pliocene intrusive cluster. Along with the Mexico prospect (Waters, 1999; Waters and Gonzales, 2005), the Black Mountain Kennon orebody (Bureau of Mines and Geosciences, 1986) and the Thanksgiving skarn (Callow, 1967), the Black Mountain Southeast orebody represents the emergence of mineralization in the Baguio mineral district. Similarly, the magmatism genetically linked to the mineralization at Black Mountain represents the earliest fertile product of a major shift in the geodynamics of the northern Philippine Arc system. This distinct temporal setting makes the intrusive rocks of the Black Mountain system particularly attractive for a petrological study investigating the northern Philippine Arc's changing dynamics. In particular, what new processes or changes in ongoing sub-arc and intra-crustal processes could have given rise to fertile magma generation? Prior to the work presented herein, there has been little-to-no petrological data generated for the Black Mountain Southeast system or the greater Black Mountain Intrusive Complex, and no inquiry into the magmatic history of the Baguio district's mineralization through the lens of its earliest mineralized intrusive center.

1.2 This Thesis

1.2.1 Objectives

The work presented herein focuses on two aspects of Black Mountain Southeast's generation and evolution:

- 1. The petrogenesis of the Black Mountain Southeast's intrusive rocks, examining their sub-arc origins, their intra-crustal evolution and their intrusive history within the context of the Black Mountain Southeast system itself, and the Pliocene magmatism of the Baguio mineral district.
- 2. The control of host rock geochemistry on the composition of propylitic epidote. As part of AMIRA P765A, the alteration anatomy and epidote geochemistry of the Black Mountain Southeast system is given special attention in order to better constrain controlling factors on pathfinder element zonation around porphyry deposits (a method of geochemical exploration developed by the AMIRA P765 project, 2006).

Ultimately, the goal of this study was to provide insight into what aspect of the sub-arc and/or intra-crustal environment changed in the late Miocene to facilitate the production of magmas that were fertile for porphyry mineralization, and to quantify the potential control of protolith trace element composition on the trace element content of alteration epidote.

1.2.2 Methods

These topics were investigated using data collected from laboratory and field techniques, including:

- 1. Mapping of the lithology and alteration of the Black Mountain Southeast orebody at a scale of 1:1000, and collection of rock samples (in March of 2008; Baguio mineral district, Luzon, Northern Philippines).
- Thin section petrography (performed at the University of Tasmania, Hobart, Tasmania; Lakehead University, Thunder Bay, Ontario; MIT University, Boston, Massachusetts).

- 3. Uranium-lead dating utilizing ID-TIMS zircon techniques (performed at the Pacific Centre for Isotopic and Geochemical Research at the Department of Earth and Ocean Sciences, University of British Columbia, British Columbia).
- Argon³⁹-argon⁴⁰ dating utilizing noble gas mass spectrometry (performed at the College of Oceanic and Atmospheric Sciences, Oregon State University, Corvallis, Oregon).
- 5. Analysis of Rb-Sr and Sm-Nd isotope systematics within the Black Mountain Southeast intrusive rocks (performed at the Carleton University laboratory, Ottawa, Ontario).
- Geochemical analysis of whole rock samples using inductively coupled plasma mass spectrometry (ICPMS; performed by Acme Labs, Vancouver, British Columbia).
- Analysis of phenocryst population major element compositions utilizing electron microprobe techniques (EMP; performed using microprobe equipment at the University of Tasmania, Hobart, Tasmania; MIT University, Boston, Massachusetts).
- 8. Analysis of trace element compositions of epidote and phenocryst populations using laser ablation-inductively coupled plasma mass spectrometry (LA-ICPMS; performed at the University of Tasmania, Hobart, Tasmania).
- Analysis of trace element compositions of epidote and phenocrysts utilizing LA-ICPMS grain mapping techniques (performed at the University of Tasmania, Hobart, Tasmania).

Chapter 2

Background Geology

2.1 Geography and Location

The Baguio mineral district is located approximately 220 kilometers north of Manila in the Benguet subprovince in the southern foothills of the Central Cordillera mountain range (Fig. 2.1). The mineral district includes a wide variety of deposit types, spanning the range of epithermal (e.g., Antomok and Acupan deposits), porphyry (e.g., Santo Tomas II and Black Mountain) and skarn (e.g., Thanksgiving) style mineralization, all of which are spatially and temporally associated with the eastward subduction of the South China Sea (Waters and Gonzales, 2005; Waters et al., in press). The host stratigraphy is a volcano-sedimentary fold belt forming a 300-kilometer long, 50-kilometer wide mountain range. The topography of the Baguio mineral district is characterized by steepwalled drainage valleys and rugged peaks up to 2,900 meters above sea level. The climate is tropical monsoonal and can produce daily rainfall in excess of one meter during peak wet season (generally between June and October), contributing significantly to high regional erosion rates.

The Black Mountain Copper-Gold Porphyry system (16°21'13.99"N; 120°36'32.63"E) is located in the central-western portion of the Baguio mineral district, approximately five kilometers southwest of Baguio City in the Upper Bued River (Fig. 2.2). It consists of two ore bodies hosted within the Black Mountain Intrusive Complex (discussed later in this chapter). The 'Main', or 'Kennon' ore body occurs at the NW end of the elongate Black Mountain Intrusive Complex and extends into the Southeast ore body (Fig. 2.2). Associated deposits include the Thanksgiving gold and base metal skarn approximately 200 meters east of the Kennon ore body (Callow, 1967), and the Mexico copper-gold prospect two kilometers to the west (Waters and Gonzales, 2005; Fig. 2.2).

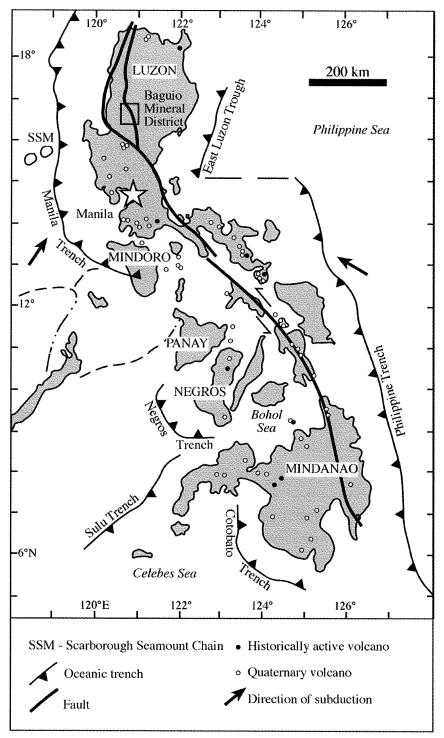
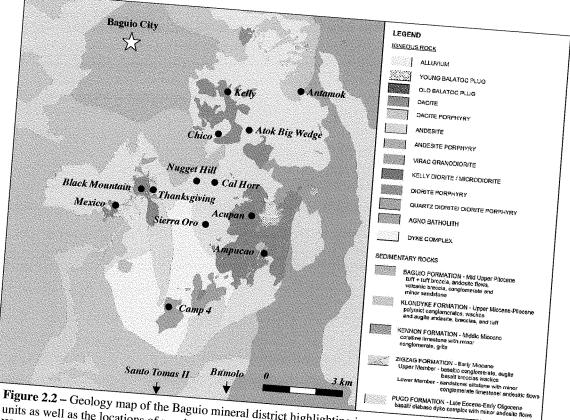
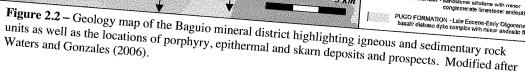


Figure 2.1 – Map of the Philippines showing submarine trenches, Philippine Fault and the subduction of the Philippine Sea and South China Sea below the northern island of Luzon, modified after Mitchell and Leach (1991). The location of the Baguio Mineral District is denoted by the black box approximately 220 kilometers north of Manila.





2.2 Tectonic Framework

The history of the Philippine Arc over the last 50 million years is marked by a complicated procession of plate rotations, aseismic ridge subduction and obduction, collision, arc reversal and ophiolite emplacement. However, the development of a comprehensive reconstruction of the Luzon Arc and the Baguio mineral district's local tectonic history is complicated by multiple competing interpretations of the geological record (Hall, 1996, 1997a, 1997b, 2001; Yang et al., 1996; Bautista et al., 2001; Yumul et al., 2003; Hollings et al., in press). The debate over the local tectonic nature of Luzon is very much active. A tectonic reconstruction of Southeast Asia and the greater South Pacific was proposed by Hall (1996, 1997a, 1997b, 2001) based on paleomagnetic data. However, Yang et al. (1996), Bautista et al. (2001), Yumul et al. (2003) and Hollings et al. (in press) have proposed differing interpretations of the evolution of the Philippine Arc based on local stratigraphy and igneous products. Below is a summary of the

proposed reconstructions, highlighting the similarities and differences between the regional interpretations and the local models.

2.2.1 Regional Tectonic History of the Philippines and Southeast Asia

Hall (1996, 1997a, 1997b, 2001) modeled the tectonic evolution of southeast Asia and the South Pacific. The following section summarizes his work, highlighting the development of the Philippine Arc and its post-Miocene evolution in the context of the region. For more detail and visual schematics for Hall's reconstruction, the reader is referred to Hall (1996, 1997a, 1997b, 2001).

50+ Ma – 10 Ma

Following the breakup of the Gondwana super continent prior to 50 million years ago, the eastern Philippine islands were situated at the southern overriding subduction margin of the clockwise-rotating Philippine Sea Plate. The islands formed in an intra-oceanic arc setting of Cretaceous age (Hall, 1997b). Southward subduction of the North New Guinea-Pacific ridge beneath the Philippine Sea Plate prior to 45 Ma resulted in extension-related boninitic volcanism and the production of the Izu-Bonin-Mariana arc systems. The ophiolitic Zambales complex on Luzon is thought to be the western extent of this boninitic volcanic arc (Hall, 1997a). The east Philippines and Halmahera arcs, located on the southern margin of the Philippine Sea Plate were incorporated as the basement rocks of a growing arc system above the northward subducting Indian-Australian plate.

Between 50 and 40 Ma, Hall (1997a) suggested that extensive clockwise rotation (up to 50 degrees) of the Philippine Sea Plate was possibly linked to the aforementioned subduction of the North New Guinea-Pacific spreading ridge beneath the Philippine Sea Plate. The development of a spreading ridge in the center of the Philippine Sea Plate, resulting in the opening of the West Philippine-Celebes Sea has also been cited as a product of the North New Guinea-Pacific ridge subduction. However, Hall (1997b) also noted that the new spreading center could have also been a product of initiated southward subduction of the South China Sea beneath Luzon and Sulu arc. Between 40 and 30 Ma, the Philippine Sea Plate ceased clockwise rotation, but was now situated such that a transform fault separated the formerly continuous Luzon and Izu-Bonin arcs. Southward subduction of the South China Sea continued beneath the Luzon arc. However, the period from 30 to 20 Ma was marked by multiple large-scale plate collisions. Collision of the New Guinea passive margin with the east Philippines-Halmahera arc system occurred at 25 Ma. This was followed immediately by the arrival of the Australian margin at the southern boundary of the Philippine Sea Plate, causing clockwise rotation of the Philippine Sea Plate. This termination and subsequent rotation initiated subduction beneath the Sulawesi-Sangihe arc extending north to Luzon, and enabling the northward migration of the east Philippine islands (Hall, 1997b)

Ongoing clockwise rotation of the Philippine Sea Plate and subduction beneath the Sulawesi-Sangihe arc between 20 and 10 Ma, drove Luzon northwestward into the Eurasian plate. The collision between Luzon and the Cagayan ridge with the passive margin in Mindoro and Palawan, forced subduction southward below the Sulu arc, continuing until approximately 10 Ma. The rest of the Philippine islands continued to migrate northwestward as the Philippine Sea Plate's clockwise rotation continued. Hall (1997a) proposed that intra-plate strike-slip and subduction structures within the east Philippine islands (linked to torsion forces derived from the plate's rotation) produced localized volcanic activity.

10 Ma – present

Hall (1997b) noted that by 10 Ma, Southeast Asia was by-and-large recognizable in its present form. During this period, the pole of the Philippine Sea Plate's clockwise rotation shifted north. Coupled with the continuing northward movement of the Australian plate, the collision of the Luzon arc with Eurasia, and the cessation of Borneo's rotation, this initiated new subduction at the Philippine and Negros trenches at approximately 5 Ma. Continued subduction at the Manila, Sangihe and Halmahera trenches was linked to the new subduction zones via a series of strike-slip systems running through the Philippine islands. Hall (1997b) inferred that these transform fault

systems produced local intra-plate deformation by effectively breaking the Philippine islands into small fragments.

The present day Philippine arc system is defined by a double arc, with the older (Miocene-Pliocene) Western Volcanic Chain (WVC) and the younger (Quaternary) Eastern Volcanic Chain (EVC) separated by 50 kilometers north of Luzon (18°N) and converging near 20°N (Yang et al., 1996). The Philippine Arc is a composite terrain, comprised of the aseismic Palawan microcontinental block and the Philippine Mobile Belt (Gervasio, 1971; McCabe et al., 1985; Yumul et al., 2003). The arc is situated between two major subduction zones (Fig. 2.1): to the west, the South China Sea plate is subducting eastward along the Manila Trench beneath Luzon, accompanied by the Southeast Sulu Sea subducting eastward along the Negros Trench further to the south. Eastward subduction/obduction of the Scarborough Ridge (an extinct spreading center) along the top of the South China Sea plate has been cited by Yang et al. (1996) and Bautista et al. (2001) as having a major role in shaping the Luzon Arc (discussed below). The eastern margin of the Philippine arc is characterized by westward subduction of the Philippine Sea at the East Luzon Trough in the north, and the Philippines Trench in the south. A series of transform faults cut the arc and are visible in Figure 2.1 as the northnorthwest trending, sinistral transcurrent Philippine Fault. A series of splays off the Philippine Fault through northern Luzon, have produced a highly complex arrangement of "fragments" (Hall, 1997b).

2.2.2 Local Tectonics and Magmatism of the Baguio Mineral District

Despite the extensive paleomagnetic data set presented in work by Hall (1996, 1997a, 1997b, 2001), the regional reconstruction detailed above cannot explain the local geological record of Luzon's Central Cordillera. Based on geochemical and petrological studies of the intrusive suites across Luzon, Yang et al. (1996), Bellon and Yumul (2000), Bautista et al. (2001) and Yumul et al. (2003) proposed a different reconstruction of the Philippine Arc, noting an arc polarity reversal in the early Miocene and the subsequent subduction of the Scarborough Seamount Chain.

In contrast to the proposal that westward subduction at the Philippine Trench was not initiated until 5 Ma (Hall, 1996, 1997a, 1997b, 2001), local tectonic/magmatic

10

reconstructions by Yang et al. (1996) and Bautista et al. (2001) inferred a major early Miocene arc-polarity reversal in which dominant subduction shifted from westward along the pre-existing Philippine Trench, to eastward along the newly developed Manila Trench. Hall (1997a) proposed that the Philippine Trench was not active during the early Miocene, negating the possibility of a polarity reversal. Coupled with the later subduction/obduction of the aseismic Scarborough Ridge, this transition to eastward subduction has been cited as a driving force behind the Miocene double-arc development, emplacement of post-Oligocene intrusives and major local uplift (Yang et al., 1996; Bautista et al., 2001; Cooke et al., 2006). It has also been linked to the widespread mineralization of the Baguio and Mankayan Mineral Districts (e.g. Cooke et al., 2006). Noting the geodynamic model of the similar double arc system of the Lesser Antilles Arc (Bouysse and Westercamp, 1990) and the effects of ridge subduction on arc-trench systems (Vogt, 1973; Kelleher and McCann, 1976; Bogt et al., 1976; Nur and Ben-Avraham, 1983, 1989; McCann and Sykes, 1984; McGeary et al., 1985; Cloos, 1993), Yang et al. (1996) proposed a three-stage ridge subduction model (Fig. 2.3a-c) for the development of the northern Taiwan-Luzon Arc over the last six million years:

Stage 1 (6 Ma) (Fig. 2.3a)

Eastward subduction of the South China Sea Plate below the Philippine Sea Plate during the Miocene led to the formation of the West Volcanic Chain, a typical intra-oceanic island arc system. Yang et al. (1996) noted that the newly formed arc was approaching the Eurasian plate margin as the Philippine Sea Plate moved in a northwesterly direction. This northwesterly movement is consistent with the model of Hall (1997a). The Scarborough Ridge, a young, low-density extinct spreading center, had not yet reached the arc (Yang et al., 1996).

Stage 2 (5-4 Ma) (Fig. 2.3b)

After reaching the northern Philippines arc, the relatively buoyant Scarborough ridge resisted subduction and was accreted to the base of the overlying plate. This underplating was cited by Yang et al. (1996) as a driving force behind major uplift in the fore-arc basin, and the disruption of volcanic centers in northern Luzon resulting in a cessation of

11

volcanism. At the same time, the Taiwan-Luzon Arc collided with the Eurasion continental margin, terminating local volcanic activity in the north. Large amounts of continentally-derived sediments were subducted with the down going South China Sea Plate, enriching the mantle wedge sources of the arc magma (Defant et al., 1989, 1990; McDermott et al., 1993; Fourcade et al., 1994; Yang et al., 1994).

Stage 3 (<2 Ma) (Fig. 2.3c)

Subduction of the Scarborough Ridge resumed approximately two million years ago as the compressive forces and pull of the down going slab forced the ridge beneath the arc. However, the relative buoyancy of the ridge resulted in a significantly shallower angle of subduction for the South China Sea Plate, shifting volcanism to the east of the WVC. Continued upward forces driven by the buoyant ridge are theorized to have produced a tear in the South China Sea Plate at approximately 20°N, exposing the mantle wedge to an enriched mantle source (Yang et al., 1996).

Bautista et al. (1996, 2001) identified multiple issues stemming from the model of Yang et al. (1996), noting the lack of a seismic gap in the area of the proposed tear at 20°N, and that the WVC and EVC would diverge to the north if a tear was in fact located at 20°N. Instead, Bautista al. (2001) proposed an alternative model in which subduction of the buoyant Scarborough Ridge caused bending in the down going slab at approximately 20°N, generating extensional stresses in the overriding plate. Interpreting a seismic gap at 17°N as a trace of the down going Scarborough Ridge, Bautista et al. (2001) inferred that the slab tear was located at approximately 16°N. They concurred with Yang et al. (1996) that slab flattening produced the Taiwain-Luzon double arc feature, but discounted the Scarborough Ridge as the cause. Instead Bautista et al. (2001) invoked the subduction of a large, buoyant plateau (the Stewart Bank and Virgan High) at 20°N as the driving force behind slab flattening. They noted the Scarborough Ridge was a plane of weakness in the down going South China Sea Plate along which tearing could occur.

Recent work by Hollings et al. (in press) has challenged the arc polarity reversal from the models of Yang et al. (1996) and Bautista et al. (1996, 2001). Instead, Hollings et al. (in press) reported that the geochemistry and geochronology of the late-Oligocene

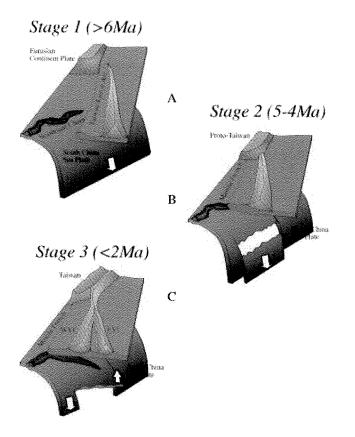


Figure 2.3 – Geodynamic model of the late Miocene onwards evolution of the Taiwan-Luzon Arc (after Yang et al., 1996). (A) Stage 1: Generation of the Taiwan-Luzon Arc by volcanism related to the eastward subduction of the South China Sea Plate. (B) Stage 2: Collision of the northern Taiwan-Luzon Arc with the Eurasian Continental margin produced proto-Taiwan. Resistance to subduction by the Scarborough Seamount Chain (and attachment beneath the overriding plate) yielded a localized cessation in volcanism. A tear in the down going slab may have occurred during this time period. (C) Stage 3: Continued downward pull by the South China Sea slab forced the aseismic Scarborough Ridge below the arc. However, the higher buoyancy of the ridge yielded a shallowing of the subduction angle, and shifted the centers of active volcanism eastward. This allowed for the distinction to be made between the older West Volcanic Chain (WVC) and the younger East Volcanic Chain (EVC). A slab break occurred at 20°N, allowing for enriched mantle component to enter the mantle wedge.

to early-Miocene intrusive rocks of the Baguio district are consistent with eastward subduction of the South China Sea plate, implying that subduction along the Manila trench generated magmatism prior to the proposed arc polarity reversal (Yang et al., 1996; Bautista et al., 1996, 2001). As well, Hollings et al. (in press) suggested that the mid Miocene-onwards geodynamic environment was largely a product of slab flattening rather than subduction of the Scarborough Ridge. In particular, they attributed the cessation in volcanism, uplift and exhumation of the Baguio district, and onset of porphyry and epithermal mineralization to shallowing of the subduction angle of the South China Sea below the Luzon arc.

2.3 Geology of the Baguio Mineral District

The stratigraphy of the Luzon Central Cordillera documents the evolution of a marginal basin depositional environment to an island arc setting. The progression from Cretaceous-Eocene marginal basin sedimentation and volcanism, to shallow marine sedimentation in the late Eocene to mid Miocene, to calc-alkaline magmatic arc construction in the mid Miocene is broadly consistent with the tectonic reconstructions of Yang et al. (1996), Bautista et al. (2001) and Hollings et al. (in press), as well as the regional models of Hall (1996, 1997a, 1997b). The shift from submarine deposition to subaerial volcanism (and the subsequent generation of a magmatic arc) is thought to be a product of the mid-Miocene initiation of the Manila Trench (Hollings and Cooke, 2005). Development of mid-Miocene and Pleistocene volcanic centers and intrusive suites described below are also directly related to the eastward subduction of the South China Sea beneath Luzon.

2.3.1 Volcanic and Sedimentary Units

Formal designation of the Baguio mineral district's stratigraphy was proposed by Pena (1970). Since then, challenges, refinements and correlative studies have been advanced by Balce et al. (1980), De los Santos (1982), UNDP (1987), Malaterre (1989), Mitchell and Leach (1991), Pena (1998), Gonzales (2004), and Waters et al. (in press). The division of units presented below represents modifications and refinements of the Pena's (1970) stratigraphy by Malaterre (1989), Pena (1998) and Waters and Gonzales (2006).

14

Pugo Formation

As the stratigraphic floor of the Baguio mineral district (Fig. 2.4), the Pugo Formation comprises basaltic and andesitic extrusive rocks with minor sandstone, argillite, chert and volcaniclastic interbeds (Fig. 2.5). It is laterally heterogeneous, exhibiting local greenschist facies metamorphism. The metamorphic nature of this heterogeneity has led to an internal division of the Pugo by some workers, with the metamorphosed rocks classified as the Dalupirip Schist (Balce et al., 1980). Surface exposure is prominent in the eastern margin of the Baguio mineral district as well as throughout the Bued River within and south of the Black Mountain Porphyry deposit (Fig. 2.2). The Pugo has been estimated to be 1100 to 1600 meters thick (Pena, 1998) and is correlated with the Lepanto Metavolcanic rocks and the Malitep Formation in the Cervantes-Bontoc area (Malaterre, 1989). Pena (1998) assigned the Pugo Formation a Cretaceous to Eocene age. The depositional environment is inferred to have been a subduction-related marginal basin, though Malaterre (1989) has interpreted the Pugo to be the sedimentary cover of an incomplete ophiolitic sequence.

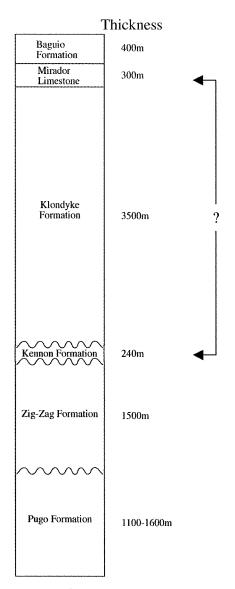


Figure 2.4 – Generalized stratigraphic column for the volcano-sedimentary units of the Baguio mineral district. After Pena (1970), Malaterre (1989), Pena (1998) and Waters and Gonzales (2006). The question mark and connecting brackets between the Mirador Limestone and the Kennon Formation indicates that these two units may be one and the same, as indicated by Balce (1980) and Malaterre (1989).




Figure 2.5 – Examples of Pugo Formation observed in the Baguio district: (A) vesicular pillow basalts in the Bued River (photo from field work conducted during the AMIRA P765 project); (B) an outcrop of extrusive mafic rock (photo by Mike Baker, 2008).

Zig-Zag Formation

The Zig-Zag Formation unconformably overlies the Pugo Formation (Fig. 2.4), and is a sequence of marine conglomerates, sandstones, shales, andesitic lavas and tuffs and rare limestones (Pena, 1970). Vertical variation within the Zig-Zag Formation has led to the recognition of an upper and lower subdivision. The lower Zig-Zag Formation is marked by inter-bedded conglomerates, wackes, siltstones and andesitic tuffs, whereas the upper Zig-Zag Formation includes conglomerates, basalt flows and minor wackes. The formation is exposed throughout the central Baguio district (Fig. 2.2), and is readily observed in the Bued River valley at Camp 6 where it appears as alternating beds of red and green-gray sandstone (Fig. 2.6). The alternation of bedding color reflects the cycling of depositional redox conditions from oxidizing to reducing (Waters and Gonzales, 2005). Correlative work by Malterre (1989) identified outcrops of Zig-Zag Formation in the western Bontoc-Cervantes area, and fossil-based dating suggests the Zig-Zag is of late Oligocene to early Miocene age. Pena (1998) estimated that the formation is between 1700 and 1800 meters thick.




Figure 2.6 – Examples of Zig-Zag Formation observed in the Baguio district: (A) clasts of diorite in a Zig-Zag Formation breccia (photo by Mike Baker, 2008); (B) alternating beds of red and green-gray sandstones in the Bued River, Camp 6 (photo by David R. Cooke, 2008).

Kennon Formation and the Mirador Limestone

The Kennon Formation unconformably overlies the Zig-Zag Formation (Fig. 2.4), and is characterized by shallow marine massive, gray, fossil-rich limestones, calcarenites and calcirudites (Pena, 1970; Gonzales, 2004; Fig. 2.7). Balce et al. (1980) noted that the Kennon Formation could be broken down into two formal units: the Kennon Limestone (massive, fossil-rich limestone) and the Twin Peaks (marl and calcareous mudstones). Exposure of the Kennon is widespread, outcropping west of the Mexico Prospect and in the northwest corner of the Baguio district (Fig. 2.2), and extending northwards into the Bontoc-Cervantes and Illocos areas (Malaterre, 1989). Pena (1998) determined that the Kennon is between 190 and 240 meters thick. Dating of faunal contents by Malaterre (1989) yielded an age of early to middle Miocene, representing a time of tectonic quiescence and reef building prior to middle Miocene volcanic arc construction.

The Mirador Limestone was originally documented by Leith (1938) to include the Kennon and Mirador limestones. Work by Corby et al. (1952) revised the stratigraphic designations of the Baguio district by establishing the Kennon Formation as an independent unit from the Mirador. However, more recent work by Balce (1980) and Malaterre (1989) indicated that due to the existence of Zig-Zag conglomerates at its base, the Mirador Limestone is analogous to the Kennon Formation, conformably overlying the Klondyke Formation at the western edge of the Baguio district (Fig. 2.2). A detailed description and correlation of specific outcrops of early-to-mid Miocene limestone in the

Baguio district was presented by Balce et al. (1980), wherein it was suggested that the classification name of "Mirador" be discontinued. Pena (1998) estimated the Mirador to be approximately 300 meters thick and to be of Miocene to Pliocene age. A second age of early-to-mid Miocene was reported by Tan (1994) based on the faunal content of the Mirador Limestone.



Figure 2.7 - Outcrop of Mirador limestone (photo by David R. Cooke, 2008).

Klondyke Formation

The Klondyke Formation was defined by Durkee and Pedersen (1961) and Gonzales (2004) as a thick sequence of terrestrial to shallow-marine clastic sedimentary and volcanic rocks, exposed in the western Baguio mineral district (Fig. 2.2). Unconformably overlying the Kennon Formation (Fig. 2.4), the Klondyke Formation is characterized by polymictic conglomerates interbedded with sandstones, siltstones, shales, pyroclastics, limestones and calcirudites (Fig. 2.8a). Many of the clasts in the conglomerate are well rounded, coarse boulders of the Central Cordilleran Diorite Complex (described below), possibly indicating a localized paleo-depositional setting proximal to the Central Cordilleran uplift. Dating of dacitic clasts yielded an age of 20 ± 1.0 Ma (Bellon and Yumul, 2000), indicating a maximum age of deposition for the Klondyke Formation. Lateral variation in the Klondyke's thickness is noted by Pena (1998), with a range of 1800 meters in the east-central section of the Baguio district (near Kennon Road) thickening westward to 3500 meters thick (near the Marcos Highway). Nano-fossil

dating by Leon et al. (1991) yielded an age of middle to late Miocene for the Klondyke Formation.

Baguio Formation

Identified by Smith and Eddingfield (1911), the Baguio Formation is a series of subaerial pyroclastic and siliciclastic rocks unconformably overlying the Mirador Limestone and Klondyke Formation (Fig. 2.4). The Baguio Formation is composed primarily of tuffs, tuff breccias, volcanic breccias, conglomerates, sandstones and andesite flows (De los Santos, 1982; Pena, 1998; Fig. 2.8b), with some outcrops containing the pyroclastic and siliciclastic rocks overlying the andesite flows (southeast of Baguio City, for example). Reported thickness ranges from 200 to 400 meters, with ages ranging from an Ar-Ar age of 3.66±0.11 Ma for an andesitic pyroclastic sample (Dunlap, 2002) to a K-Ar age of 3.57 Ma for a basaltic breccia clast (Malaterre, 1989).

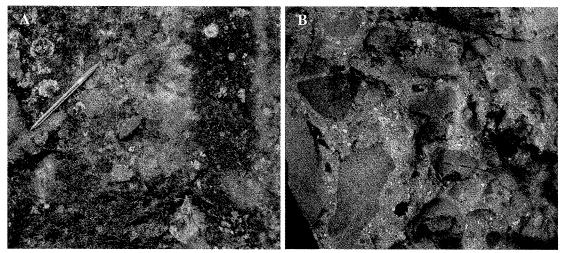


Figure 2.8 – Examples of Klondyke Formation conglomerate (A) and Baguio Formation dacitic sandstone (B) observed in the Baguio district: Both photos are from field work conducted during the AMIRA P765 project.

2.3.2 Intrusive Units

Due in part to their temporal and spatial association with porphyry, epithermal and skarn mineralization (addressed later in this chapter), the post-Oligocene intrusive rocks of the Baguio mineral district are well studied and documented. Previous work by Shannon (1979), Balce et al. (1980), JICA (1983), UNDP (1987), Pena (1998), Waters and Gonzales (2005), Waters et al. (in press) and others detailed the spatial and temporal relationship of the intrusive rocks with respect to the local stratigraphic column, whereas Bellon and Yumul (2000), Yumul et al. (2003), Polve et al. (2007) and others investigated the nature and origins of these magmas. The following descriptions of Baguio intrusive suites are based on the work of the aforementioned authors, and reflect the Miocene-onwards tectonic development of Luzon as detailed above.

A temporal division is present in the post-Oligocene igneous record of the Baguio mineral district. Specifically, a cessation of voluminous magmatism between approximately 17 and 5 Ma subdivides the intrusive suites into an early Miocene group, and a Pliocene group, the latter of which is associated temporally and spatially with the onset of mineralization within the Baguio district. However some authors have noted volumetrically minor adakitic magmatism occurring in central Luzon during the middle-to-late Miocene (Sajona et al., 1993, 1994, 1996; Sajona and Maury. 1998; Yumul et al., 2000; Castillo et al., 1999; Rae et al., 2004). Specifically within the Baguio district, Jego et al. (2005), Payot et al. (2007), and Gregoire et al. (2008) have identified the Monglo adakite.

Central Cordillera Diorite Complex

The eastern edge of the Baguio mineral district is marked by a north-south trending, elongate intrusive complex (Fig. 2.2). This multi-phase series of intermediate intrusive rocks was known as the Ango Batholith until Pena (1998) renamed it the Central Cordillera Diorite Complex (CCDC). Six intrusive phases have been recognized by Shannon (1979) in the CCDC:

 The Kadang Trondhjemite: a medium to coarse-grained, volumetrically minor constituent of the CCDC, containing significant anhedral quartz (30%-60% by volume) and minor mafic minerals such as hornblende and biotite, and occupying

21

"thin slivers" along the eastern and western margins of the complex (Shannon, 1979).

- 2. The Itogon Quartz Diorite: a volumetrically significant intrusive phase in the southern CCDC, exhibiting a mostly medium-grained texture and a gradational contact with the Kadang Trondhjemite where modal plagioclase increases at the expense of quartz.
- 3. The Antamok Diorite: a volumetrically dominant phase in the northern CCDC, characterized by gradational contacts with both the Itogon (to the south) and Kadang (to the east) as plagioclase and mafic mineral contents increase at the expense of quartz.
- 4. The Liang Gabbro: a minor, medium to coarse-grained, multi-phased stock characterized by a gradational contact with the Antamok Diorite over short distances. Modal minerals are dominated by plagioclase, hornblende and augite.
- 5. The Lucbuban Gabbro: a coarse-grained, small wedge shaped stock in the southern CCDC containing predominantly plagioclase, hornblende and augite, and exhibiting a sharp contact with the Itogon Quartz Diorite.
- 6. The Virac Granodiorite: a medium-grained, large intrusive body on the westcentral flank of the CCDC, exhibiting a subtle north-south heterogeneity and composed predominantly of plagioclase, hornblende, quartz and orthoclase. This unit was only recently included in the CCDC (Waters and Gonzales, 2005) and was formerly a member of the Virac Pluton (Shannon, 1979).

The age of the diorite complex ranges considerably, but Waters and Gonzales (2005) have inferred a middle Miocene age of emplacement for the overall complex via correlation of their Ar-Ar dates for the Lucbuban Gabbro (22.1 ± 0.2 Ma) and Virac Granodiorite (20.10 ± 0.13 Ma and 20.82 ± 0.32 Ma) with K-Ar dates from Malaterre (1989) for a quartz diorite intrusive (18.8 ± 0.9 Ma and 16.1 ± 1.0 Ma) and Sajona (2002) for samples of diorite phases (16.6 ± 0.8 Ma to 13.2 ± 0.7 Ma). With respect to the stratigraphy of the district, Waters and Gonzales (2005) noted that the Virac Granodiorite has intruded both the Pugo and Zig-Zag formations, emphasizing its emplacement in the middle Miocene.

Monglo Adakite

The Monglo adakite has been defined as a hornblende- and xenolith-bearing dacite (Jego et al., 2005; Payot et al., 2007). It crops out as a 50 meter-thick sheet in a rock quarry approximately 16 kilometers northwest of Baguio City where it is observed crosscutting the Klondike formation (Fig. 2.2). Three types of xenoliths have been identified by previous workers, and include (in order of abundance), spinel dunite xenoliths, amphibole-bearing gabbro xenoliths, and amphibolite xenoliths, all of which are between 1 and 10cm in diameter (Jego et al., 2005; Payot et al., 2007; Gregoire et al., 2008). A K-Ar age of 8.65±0.23 Ma was reported for the host adakitic dacite, and an age of 115.6±8.33 Ma for an amphibolite xenolith (Payot et al., 2007). Petrographic and geochemical studies of the xenolith populations have traced the generation of the Monglo adakite magmas to multiple episodes of South China Sea plate-derived melt percolation through ophiolitic sequences within the lower crust of Luzon (Jego et al., 2005; Gregoire et al., 2008).

Mafic Dike Complex

This series of heterogeneous, mafic, pyroxene and hornblende-megacrystic dikes includes diabase, lamprophyric and appinite intrusive rocks occupying the central portion of the Baguio district (Waters and Gonzales, 2005; Fig. 2.2). Previously termed the Kias Creek Dyke Complex (UNDP, 1989), the dikes occur in tight clusters and exhibit evidence for multiple injections of magma (Waters and Gonzales, 2005). Observation of hornblende megacrysts (up to 10 cm in diameter) concentrated towards the center of the dikes indicates rapid quenching at the margins and significant flow concentration (Waters and Gonzales, 2005). Additionally, widespread amphibolite inclusions in the dikes are interpreted to represent the xenoliths of Philippine arc basement rock (Waters and Gonzales, 2005). Work by Hollings et al. (in press) suggested that these magmas were mantle derived and a product of the subduction of the Scarborough Ridge below the Manila Trench.

Hornblende Ar-Ar dating of a diabase dike from the Dike Complex, as well as two similar dikes to the south (east of Camp 4) yielded ages of 4.12±0.22 Ma, 4.55±0.15

Ma and 4.03±0.08 Ma, respectively (Waters and Gonzales, 2005). Confirming this relatively young age are field observations by Waters and Gonzales (2005) noting that the Dike Complex intrudes the Pugo Formation, the Zig-Zag Formation and the Virac Granodiorite.

Black Mountain Intrusive Complex

Located in the west-central region of the Baguio district, and approximately five kilometers southwest of Baguio City (Fig. 2.2), the Black Mountain Intrusive Complex (BMIC) is composed of felsic to mafic porphyritic intrusive plugs and dikes. Previous work by Callow (1967), Balce (1980) and Waters and Gonzales (2005) identified two main intrusive centers: the western Mexico Diorite and the eastern Black Mountain quartz diorite porphyry. In their documentation of the BMIC, Waters and Gonzales (2005) noted four primary lithologies: hornblende quartz diorite, quartz diorite, plagioclase- and hornblende-phyric andesite and hornblende megacrystic andesites and basalts.

Waters and Gonzales (2005) utilized Ar-Ar methods to date five samples from both intrusive centers of the BMIC: hornblende from a hornblende-quartz diorite porphyry of the Black Mountain intrusive body yielded an age of 2.98 ± 0.30 Ma; secondary biotite from a quartz diorite porphyry of the Black Mountain intrusive body yielded an age of 2.95 ± 0.05 Ma; hornblende from a plagioclase-hornblende andesite porphyry of the Black Mountain intrusive body yielded an age of 2.81 ± 0.24 Ma; hornblende from a hornblende andesite porphyry of the Mexico intrusive body yielded ages of 3.09 ± 0.15 Ma and 2.90 ± 0.15 Ma. Dating of the multiple phases within the Black Mountain Intrusive Complex (both the Black Mountain and Mexico intrusive bodies) by Waters and Gonzales (2005) indicates that the BMIC was emplaced over the course of less than half a million years between approximately 2.70 and 3.20 Ma. This is slightly younger than the stratigraphy-based models of Balce et al. (1980) and Pena (1998) that assign a very late Miocene age to the Black Mountain Intrusive Complex.

Camp 4 Intrusive Complex

Located approximately ten kilometers south of Baguio City (Fig. 2.2), this intrusive suite contains at least seven separate intrusive phases (Waters and Gonzales, 2005). Rock type ranges from intermediate to mafic, and multiple phases of plagioclase hornblende andesite porphyry have been identified, as well as the Ubolan hornblende diorite porphyry, the Kidao quartz diorite porphyry, and a pyroxene hornblende lamprophyre dike (Waters and Gonzales, 2005). Dating of the complex was conducted by Waters et al. (in press): a hornblende andesite porphyry dike (previously determined to be an early intrusive phases on the basis of field observations; Waters and Gonzales, 2005), returned hornblende Ar-Ar ages of 4.56±0.28 Ma and 4.03±0.14 Ma.

Santo Tomas II-Bumolo-Clifton Cluster

Located in the southernmost Baguio mineral district (Fig. 2.2), this cluster of porphyritic intrusive rocks includes three separate intrusive centers of similar age and composition (Waters and Gonzales, 2005): the Santo Tomas II, Bumolo and Clifton intrusive centers.

Studies of drill core from Santo Tomas II (Imai, 2001) have identified three phases of pipe-like, intermediate intrusive rocks containing varying amounts of primary plagioclase and hornblende, and secondary biotite (Waters and Gonzales, 2005). Local terminology has dubbed two of these intrusive phases the "Dark Diorite" and the "Clear Diorite" (associated with mineralization at the Santo Tomas II mine, described below), the latter of which is distinguished by more pervasive silicification (Imai, 2001; Waters and Gonzales, 2005). The third intrusive phase is a quartz andesite porphyry. Age constraints on the Santo Tomas intrusive phases have been reported by multiple authors: Bellon and Yumul (2000) reported an age range of 3.71 to 2.31 Ma for the "light" and "dark" diorites based on seven K-Ar analyses; Imai (2001) reported eight Ar-Ar dates for minimally altered and biotite-altered diorites, yielding a range of 2.10-1.20 Ma; Waters and Gonzales (2005) utilized Ar-Ar dating methods on secondary biotite, reporting an age of 1.61 ± 0.13 Ma for the Dark Diorite, and 1.52 ± 0.17 Ma for the quartz and esite. However, it should be noted that some of these dates may reflect the age of secondary biotite alteration within the intrusive rocks, and not the age of emplacement. The Santo Tomas II intrusive suite has been emplaced within the Pugo Formation.

The Bumolo intrusive center is located approximately 1.5 kilometers to the northeast of Santo Tomas II in the southern Baguio mineral district (Fig. 2.2) and is composed of a small, multiphased quartz diorite porphyry intrusion. Waters and Gonzales (2005) and Waters et al. (in press) identified a series of four intrusive phases consisting of (from oldest to youngest) a plagioclase-hornblende diorite porphyry, two temporally distinguishable leucocratic and coarse-grained hornblende quartz diorites, and a microdiorite porphyry containing xenoliths of the aforementioned diorites. Imai (2001) reported a K-Ar age for a hornblende quartz diorite of 1.80±0.20 Ma, and Ar-Ar dating of a plagioclase-hornblende quartz diorite porphyry containing xenoliths of an earlier diorite yielded an age of 2.06±0.70 Ma.

The Clifton quartz diorite porphyry has intruded the Kennon and Klondike Formations (Waters and Gonzales, 2005; Waters et al., in press) and has been described as comprising two separate intrusive phases: a hornblende andesite porphyry and a later clinopyroxene-hornblende andesite porphyry (Imai, 2001). Dating of the later intrusive phase by K-Ar methods by Imai (2001) yielded an age of 1.70±0.60 Ma.

Ampucao-Hartwell-Balatoc Cluster

Located approximately 10 kilometers southeast of Baguio City (Fig. 2.2), this cluster includes two intrusive bodies and a major diatreme all of which have been emplaced within the last 1.5 million years. The Ampucao porphyry body (De Guzman, 1986; Cooke and Bloom, 1990) has intruded the Zig-Zag Formation and the Virac granodiorite and is crosscut by epithermal quartz veining. It is composed of three temporally distinguishable phases ranging from diorite to dacite (De Guzman, 1988; Cooke and Bloom, 1990). Dating by Waters and Gonzales (2005) of hornblende from a plagioclase-hornblende microdiorite yielded an Ar-Ar age of 0.99 ± 0.13 Ma. A fission track age of 2.40 ± 0.50 Ma was reported for secondary orthoclase alteration associated with the emplacement of the Ampucao in the Virac Granodiorite (Cooke and Bloom, 1990).

The Hartwell intrusive body is located approximately 400 meters north of the Ampucao porphyry (Fig. 2.2) and is a small hornblende-biotite dacite porphyry intruding the Virac granodiorite (Waters and Gonzales, 2005). Dating of hornblende via Ar-Ar methods yielded an age of 1.18±0.25 Ma (Waters and Gonzales, 2005).

The Balatoc Diatreme is located approximately 1.5 kilometers north of the Ampucao porphyry complex (Fig. 2.2) and is a subvertical polymict breccia pipe cutting through the Zig-Zag Formation and the Virac Granodiorite (De Guzman, 1988). It is represented at the surface as a 1 kilometer-wide ovoid and stretches down to a known depth of 2000 meters (Waters and Gonzales, 2005). Three phases of the diatreme were recognized by De Guzman (1988), and included two breccia facies and an intrusive dacitic plug. The breccia facies are divided into the "old breccia" and the "young breccia", both of which are polymict. The old breccia contains poorly sorted, polymictic, angular-to-rounded clasts of country rock within an andesitic matrix. The young breccia contains clasts of country rock and the old breccia, as well as carbonized wood, set in an andesitic to dacitic, fine-grained matrix (Waters and Gonzales, 2005). Sawkins et al. (1979) and Waters and Gonzales (2005) interpreted the organic content of the young breccia to indicate extensive vertical movement within the pipe, noting the presence of the charcoal at depths up to 650 meters below the present day surface. The aforementioned dacitic plug has intruded both of the breccia phases, and has truncated some epithermal veins. The dacitic plug has yielded a K-Ar age of 0.80 Ma (Defant and Drummond, 1990) and epithermal veins associated with the young breccia have yielded a K-Ar age of 0.65±0.07 Ma (Aoki et al., 1993). Carbon fourteen dating of the carbonized wood contained within the young breccia yielded an estimated age of 0.65 Ma (De Guzman, 1988).

2.4 Baguio Mineral District Deposits and Mineralization

2.4.1 History of Exploration and Development

The Baguio mineral district of Northern Luzon, Philippines, is one of the world's premier mineral provinces, with over 35 million ounces of gold and 2.7 million tons of copper contained in epithermal (e.g., Antamok; Sawkins et al., 1979; Cooke et al., 1996), porphyry (e.g., Santo Tomas II; Imai, 2001) and skarn resources (e.g., Thanksgiving; Callow, 1967). Baguio was the major gold producer in the Philippines for much of the 20th century, but mine closures in the 1990s led to a significant reduction of production. Approximately 23 million ounces of gold, 30 million ounces of silver and 1.5 million tons of copper have been recovered from the mineral district, with gold and copper

reserves of 12 million ounces and 1.2 million tons, respectively (Waters and Gonzales, 2005). In 2008, the only major mechanized mining operation in the district was the Santo Tomas II mine. Production from epithermal veins is restricted to small-scale local mines.

The porphyry, skarn and epithermal mineral deposits of the Baguio district are spatially and temporally linked to the late-Miocene to Pleistocene intrusive units described above: porphyry mineralization is centered directly above these intrusive centers while skarn and epithermal mineralization is generally more distal. Dating of alteration assemblages associated with mineralization (e.g., Ar-Ar dating of secondary biotite from the Black Mountain Kennon ore body by Waters and Gonzales, 2005) coupled with dating of primary intrusive phenocrysts (e.g., Ar-Ar dating of primary hornblendes from this study), has provided ample evidence that there is a temporal connection between the porphyritic intrusive bodies and the mineralization of the Baguio district.

2.4.2 Porphyry Centers and Related Skarn Mineralization

The majority of known copper-gold porphyry deposits of the Baguio mineral district occur in clusters around and above the Black Mountain Intrusive Complex, the Camp 4 Intrusive Complex, and the Santo Tomas II-Bumolo-Clifton intrusive cluster (Fig. 2.2). Of the identified centers of porphyry-type mineralization, only the Black Mountain deposit and the Santo Tomas II deposit have been mined on a large scale, leaving development of the associated prospects to small scale recovery. The work presented herein focuses on the Black Mountain Cu-Au Porphyry deposit, and as such the summary below emphasizes mineralization proximal to the Black Mountain Intrusive Complex.

Black Mountain Porphyry System

The Black Mountain porphyry Cu-Au deposit is located in the central western portion of the Baguio district approximately five kilometers southwest of Baguio City in the Upper Bued River (Fig. 2.2). It consists of two ore bodies hosted within the Black Mountain Intrusive Complex. The 'Main' or 'Kennon' ore body occurs at the northwest end of the elongate intrusive complex, and was block caved from 1969-1983. It had a pre-production reserve of 47mt at 0.38% Cu and 0.35g/t Au + 0.01% Mo (UNDP, 1987).

The Southeast ore body was block caved from 1977-1983 from surface at 790m to a subsurface elevation of 560 meters, and had a pre-production reserve of $15\text{mt} \sim 0.37\%$ Cu + 0.26g/t Au (Sillitoe and Gappe, 1984: UNDP, 1987). The Southeast ore body has a surface expression that is approximately 150 meters wide (SW/NE) and 600 meters long (NW/SE).

Sulfide mineralization is chiefly chalcopyrite and pyrite, with rare molybdenite and bornite (UNDP, 1987; Waters and Gonzales, 2005). Centered over the porphyry body, the pyrite alteration halo to the Black Mountain copper porphyry system is ovoid in shape, with a long axis approximately 2.75 kilometers in length (trending NW/SE), and a 1 kilometer-wide short axis (trending SW). The mineralization occurs as yellowish-rusty outcrops with pyrite-limonite veins and can be identified along the Bued River and in some road cuts along the Kennon Road (Waters and Gonzales, 2005).

The Thanksgiving skarn is located along the Kennon Road, approximately 0.5 kilometers E/SE of the Black Mountain Kennon ore body (Fig. 2.2). Benguet Exploration Inc. extracted a total of 108,457 tons of ore with a return of over 2.7 million grams of gold from the Thanksgiving Mine between 1957 and 1965. Assayed ore from 1965 contained 33.45 g/t gold, 156.49 g/t silver, 12.11% zinc, 0.6% copper, 0.36% lead and 0.01% cadmium (Callow, 1967). Ore bodies are found as pods and irregular veins along porphyry-limestone contacts within a Zig-Zag series limestone bed. The host carbonate is striking 160° and dipping west at approximately 50° (Callow, 1967). Skarn rock at Thanksgiving is recognized by Callow (1967) as widespread, irregular lenses and veins of garnet-clinozoisite skarn along the limestone-Black Mountain Intrusive Complex porphyry contacts. Sulfide mineralization is primarily massive sphalerite and pyrite, with minor chalcopyrite, galena, and arsenopyrite. Sparsely distributed throughout the sulfide minerals (as well as chlorite and calcite) are small (<0.1mm diameter) single and composite particles of altaite, hessite, petzite and sylvanite. Petzite is recognized as the primary source of gold in the Thanksgiving deposit (Callow, 1967).

Discovered in the late 1990's by AngloAmerican, the Mexico Prospect is located approximately 2 kilometers west of the Black Mountain South East ore body (Fig. 2.2). Copper and gold-rich skarn mineralization at Mexico was produced by the intrusion of hornblende diorites and hornblende-plagioclase andesites of the Black Mountain

Intrusive Complex into Klondyke and Zig-Zag Formation carbonates. As with the Thanksgiving Skarn, ore is located in lenses and pockets, possibly reflecting the lens-like geometry of calcareous units within the Zig-Zag Formation (Waters and Gonzales, 2005). Many of the skarn bodies were identified by Waters and Gonzales (2005) as prograde massive garnet skarn, sporadically retrograded locally to sulfide-bearing phases. Copper and gold mineralization occurs predominantly in magnetite-chalcopyrite skarn, with localized replacement of garnet skarn by bornite, with grades ranging up to 6 grams per ton Au and 5% Cu (Waters and Gonzales, 2005).

Porphyry-style mineralization has been recognized at Mexico and takes the form of pyrite, chalcopyrite and molybdenite-rich quartz veins cutting across a hornblende diorite porphyry (Waters and Gonzales, 2005). Localized potassic alteration associated with these quartz veins is also noted (Waters and Gonzales, 2005). The composition and distribution of alteration at the Mexico prospect reflects that of a porphyry Cu-Au deposit: a zoned alteration assemblage is exposed over approximately one square kilometer and is associated with the copper, gold, molybdenum and selenium enrichment (Waters and Gonzales, 2005).

Camp 4

The Camp 4 Intrusive Complex is located five kilometers south-southeast of the Black Mountain Porphyry system, and is host to the Kidao and Ubolan Cu-Au porphyry prospects (Fig. 2.2). The Kidao prospect is located in the Bidlag, Jaime and Pugo Creeks and occupies approximately two square kilometers (Waters and Gonzales, 2005). Mineralization and alteration varies considerably over the surface delineation, from pervasive weakly disseminated chalcopyrite associated with magnetite (5-10%) and propylitic alteration, to quartz stockworking containing localized disseminated molybdenite and chalcopyrite-bornite viens associated with biotite-actinolite-magnetite alteration (Waters and Gonzales, 2005). Average grades for the latter are 0.27% Cu and 0.25 grams per ton Au with local values extending to 1.18% Cu and 0.64 grams per ton Au (Waters and Gonzales, 2005). De Guzman (unpublished report to Benguet Corporation, 1986) and Waters and Gonzales (2005) noted peripheral quartz-molybdenite and magnetite veinlets peripheral to the Kidao prospect.

The Ubolan prospect is a low-grade Cu-Au porphyry prospect 500 meters southwest of Kidao. It was drilled by Filmag in the 1960's (Waters and Gonzales, 2005) and crops out in the Ubolan and Gawa creeks.

Santo Tomas-Bumolo-Clifton

The Santo Tomas II porphyry deposit and the Bumolo and Clifton porphyry prospects are located approximately 10 kilometers south of the Black Mountain deposits (Fig. 2.2). The Santo Thomas II Cu-Au porphyry deposit was block caved from 1958 to 2003, extracting 809,000 tons of copper and 4.70 million ounces of gold from 288 million tons of ore (Waters et al., in press). Sulfide mineralization is predominantly chalcopyrite, bornite and molybdenite, with the majority of gold contained within the sulfides. Alteration assemblages associated with Santo Tomas II reflect a "bull's-eye" pattern in which silicification and potassic alteration are centered over the mineralizing intrusive phases, followed outwards by a pyritic halo and propylitic alteration (Bureau of Mines and Geosciences, 1986).

The Bumolo Cu-Au porphyry prospect is 1.5 kilometers northeast of Santo Tomas II (Fig. 2.2), and is hosted by a small, multiphased quartz diorite porphyry. Sulfide mineralization is present as chalcopyrite within quartz stockwork as coarse grains, and disseminated throughout the early intrusive phases (Waters and Gonzales, 2005). Grades average 0.2% Cu and 0.5 grams per ton Au (Waters and Gonzales, 2005). Alteration associated with Bumolo includes texturally destructive potassic assemblages (biotite), actinolite and magnetite alteration, intermediate argillic assemblages, and weak chloritization (Waters et al., in press).

The Clifton porphyry Cu-Au prospect is defined by a small hornfelsed and pyritized zone associated with a quartz diorite intrusion. Localized skarn was been noted by Waters et al. (in press).

Ampucao-Hartwell-Balatoc

The Ampucao Cu-Au porphyry prospect is located approximately five kilometers southeast of the Black Mountain deposit (Fig. 2.2), and is associated with high grade porphyry copper and gold mineralization. Exploration drilling southward of the Acupan epithermal gold mine (north of the Ampucao prospect; Fig. 2.2), yielded interceptions of biotite-magnetite-orthoclase alteration and chalcopyrite-bornite mineralization, as well as chlorite-quartz-sericite alteration and pyrite-chalcopyrite mineralization (M. de Guzman, unpublished report to Benguet Corporation, 1986: Cooke and Bloom, 1990). An intercept over this interval returned assay grades of 0.18% Cu and 0.95 grams per ton Au (M. de Guzman, unpublished report to Benguet Corporation, 1986; Cooke and Bloom, 1986; Cooke and Bloom, 1990).

Clasts of copper-gold mineralized porphyry have been reported from the central section of the Balatoc Diatreme (Schafer, 1956; Waters and Gonzales, 2005). Coupled with reports of potassic alteration assemblages in the deeper levels of the nearby Acupan mine (more than a kilometer north of the potassic alteration of the Ampucao porphyry system), Waters and Gonzales (2005) and Waters et al. (in press) suggested that another porphyry copper-gold system may be located at the base of the diatreme.

Nugget Hill Cu-Au Porphyry Prospect

Discovered in the late 1990's by AngloAmerican, the Nugget Hill prospect is located 2.5 kilometers east of the Black Mountain deposit (Fig. 2.2), where porphyry copper and gold mineralization and alteration encompass an area of 0.5 square kilometers. Mineralization is hosted in hornfelsed andesitic breccias in the Zig-Zag Formation, as well as diabase dikes of the Dike Complex and occurs as magnetite veinlets cross-cut by quartz-magnetite-chalcopyrite-bornite stockwork veins. Assays of highly mineralized outcrops and float breccia from Liw-Liw Creek returned values up to 1.17% Cu and 4.58 grams per ton Au (Waters and Gonzales, 2005; Waters et al., in press). These high-grade veins and veinlets are associated with potassic alteration, which was then overprinted by high temperature propylitic alteration (diopside-albite) and and illite-pyrite-quartz alteration assemblage. Structurally-controlled epithermal base-metal veins (spalerite-galena-gold) overprint the porphyry system at Nugget Hill's peak (Waters and Gonzales, 2005; Waters et al., in press).

Chico Cu-Au Porphyry Prospect

Located three kilometers northeast of the Black Mountain deposit (Fig. 2.2), the Chico Cu-Au porphyry prospect hosts two zones of chalcopyrite-bornite mineralization associated with quartz-magnetite stockworking and potassic alteration. A small outcrop of porphyry-type mineralization defines the northern zone approximately 700 meters north of the Baguio Airport. Assays from this area yielded 0.97% Cu and 1.83 grams per ton Au (Waters and Gonzales, 2005). The second zone, recognized by Waters and Gonzales (2005) as porphyry-style alteration, is located approximately two kilometers southeast of the northern zone. Waters and Gonzales (2005) and Waters et al. (in press) proposed that the mineralization recognized at the Chico porphyry prospect is either part of a unique porphyry system, or related to the Nugget Hill porphyry system.

2.5.3 Epithermal-type mineralization

Development of at least seven bonanza-style epithermal veins in the Baguio mineral district has accounted for the majority of total gold production during the 20th century: of the 23 million ounces of gold extracted from Baguio, 19 million have been derived from the two largest epithermal veins systems, the Antamok and Acupan-Sangilo deposits (Waters et al., in press). Previous work by Aoki et al. (1993), Waters et al. (in press) and Cooke et al. (in press) has linked the emplacement of some of these epithermal systems with the youngest known porphyry center in the Baguio district (the Ampucao-Hartwell-Balatoc cluster).

Antamok

The Antamok mine is located seven kilometers east of Baguio City (Fig. 2.2) and was been mined by Benguet Corporation from 1907 until 1998 by open cut and underground methods. As the largest gold producer in the Philippines, Antamok yielded 11 million ounces of gold at an average grade of five grams per ton (Mitchel and Leach, 1991). Structurally controlled, northwest trending ore veins are characterized by multi-staged massive, vuggy quartz and hydrothermal breccias, hosted by the Zig-Zag Formation and the Antamok Diorite (Waters and Gonzales, 2005). Gold to silver ratios are approximately one to one, and are associated with rhodochrosite, calcite, sphalerite,

chalcopyrite, pyrite, galena and tellurides, with the sulfides occurring as colloform bands, veinlets and disseminations (Waters and Gonzales, 2005).

Acupan-Sangilo

The Acupan-Sangilo epithermal vein system is located less than a kilometer west of the Balatoc Diatreme (Fig. 2.2), and was mined underground by Benguet Corporation and Itogon-Suyoc Mines Inc. from 1929 to 1993. More than 8 million ounces of gold were extracted from the mine, with an estimated remaining resource of 3.5 million ounces (Waters and Gonzales, 2005). The epithermal veins trend northeast, with a subset trending east, and are hosted by the Virac Granodiorite and the Balatoc Diatreme. Ore bodies appear as veins, stockworks and breccias consisting of banded, vuggy quartz-adularia with calcite, sericite, pyrite, chalcopyrite, galena and sphalerite. Dating of illite by Aoki et al. (1993), yielded an age of 0.65 ± 0.07 Ma, indicating that mineralization at Acupan-Sangilo is associated with the Ampucao-Hartwell-Balatoc cluster, dated at 1.20 to 0.80 Ma (Defant and Drummond, 1990; Waters and Gonzales, 2005; Waters et al., in press).

Cal Horr

The Cal Horr epithermal vein system is located half a kilometer east of the Nugget Hill prospect (Fig. 2.2), and was developed as an underground mine by Benguet Corporation before World War II, and was reopened briefly as an open pit mine from 1984 to 1989 (Waters and Gonzales, 2005). Mineralization is hosted within the Klondyke and Zig-Zag formations, by two east trending quartz-calcite-magnetite veins separated by a quartz stockwork zone that has undergone clay-pyrite-silica alteration (UNDP, 1987; Mitchel and Leach, 1991).

Chico

The epithermal vein system associated with the Chico Cu-Au porphyry prospect is located immediately east of Baguio City (Fig. 2.2). Eight veins extend from the nearby Kelly and Atok Big Wedge properties onto the eastern Chico claims and extend along strike for approximately two kilometers (Waters and Gonzales, 2005). Hosted by the

Zig-Zag Formation, the vein system is associated with a three meter wide pyritic-clay alteration halo, followed outwards by chlorite and epidote-pyrite alteration. Mineralization is pyrite with minor sphalerite, galena, barite and electrum (Domasig, 1990). Mining of the Chico epithermal system has been confined to a single structure (the Camaso Vein), grading approximately 5 grams per ton gold (Waters and Gonzales, 2005).

Atok Big Wedge

The Atok Big Wedge epithermal vein system is located one kilometer east of the Chico porphyry prospect (Fig. 2.2). Mineralization is hosted in east-trending quartz veins cutting Zig-Zag Formation andesitic clasts and intruded by a chloritized diorite (Waters and Gonzales, 2005). Gold grades range from 7 to 17 grams per ton (UNDP, 1987; Mitchell and Leach, 1990).

Sierra Oro

The Sierra Oro epithermal vein system is located approximately one kilometer south of the Nugget Hill porphyry prospect (Fig. 2.2). Similar to the Cal Horr mine, underground mining was initiated prior to World War II, and re-initiated from 1984 to 1987 by Benguet Corporation. Hosted by the Zig-Zag formation, four east-trending quartz-calcite-manganite veins yield ore grades of 6 to 13 grams per ton Au (UNDP, 1987; Waters and Gonzales, 2005).

Kelly

The Kelly epithermal vein system occurs four kilometers north of the Nugget Hill porphyry prospect (Fig. 2.2), and is host to an atypical mineral assemblage including high sulfidation state copper-bearing minerals enargite, tennantite-tetrahedrite and bornite (Comsti et al., 1990; Deyell and Cooke, 2003). Comsti et al. (1990) reported both magmatic-hydrothermal advanced argillic alteration and illitic alteration assemblages associated with the mineralization at Kelly.

2.5 Summary

Over the last 3.5 million years, porphyry and epithermal mineralization in the Baguio mineral district has been driven by calc-alkaline magmatism associated with the subduction of the South China Sea plate and the aseismic Scarborough Ridge beneath northern Luzon, as well as flattening of the downgoing slab. Coupled with high uplift and exhumation rates related to slab flattening and the collision of Luzon with the Eurasian continental margin, mineralization in the Baguio district has been responsible for the emplacement of over 35 million ounces of gold.

A definitive genetic link between mineralization and the emplacement of porphyritic intrusive clusters has produced a unique pattern within the Baguio mineral district in which an eastward younging direction is coupled with increased economic endowment for Pliocene-Pleistocene intrusive rocks (Waters et al., in press). The late Miocene subduction of the Scarborough Ridge was contemporaneous with the intrusion of the Mafic Dike swarm in the center of the Baguio district (4.80 to 3.20 Ma; Waters et al., in press). Cessation of voluminous mafic magmatism after this time period was marked by the onset of the copper and gold mineralization associated with the emplacement of the dioritic Black Mountain Intrusive Complex in the western-most region of the Baguio district (approximately 3.20-2.75 Ma; Waters and Gonzales, 2005). As noted above, the metal grades and resource volume of the Black Mountain deposits, Thanksgiving Mine and Mexico prospect are relatively low compared to the other porphyry intrusive centers within the district. Emplacement of the Santo Tomas II-Bumolo-Clifton cluster in south central Baguio between 2.80-1.40 Ma (Waters et al., in press) yielded a marked increase in economic potential (evidenced by the highly productive Santo Tomas II porphyry deposit). The youngest and easternmost porphyry intrusive center, the Ampucao-Hartwell-Balatoc cluster, has been temporally and spatially linked to the most prolific gold deposits in the Baguio district: the Acupan and Antamok giant epithermal vein systems. Waters et al. (in press) proposed that the apparent eastward migration of magmatism coupled with increased mineral endowment is a product of multiple factors: continued slab flattening and compressional uplift, periodic movement along the left-lateral Philippine fault system and the subsequent facilitation of

magma emplacement in strike-slip relay basins. Thus, the initiation of early-Pliocene mineralization in the Baguio district coincided with the formation of the Black Mountain Porphyry system, suggesting a shift in the geodynamic environment of the Luzon arc and a change in magmatism.

Chapter 3

Intrusive History of the Black Mountain Porphyry Southeast Cu-Au Deposit

3.1 Introduction

The Black Mountain Intrusive Complex (BMIC) is an intermediate to mafic series of porphyritic intrusive plugs and dikes spatially and temporally associated with the Black Mountain Kennon and Southeast copper-gold porphyry deposits (Waters and Gonzales, 2005; Waters et al., 2006; Waters et al., in press), as well as the Thanksgiving skarn deposit (Callow, 1967) and the Mexico prospect (Waters and Gonzales, 2005; Fig. 3.1). The BMIC is hosted by the Pugo and Zig-Zag Formations, and locally by the Klondyke Formation (Waters and Gonzales, 2005). Despite the work of multiple authors (Callow, 1967; Balce, 1979; Waters and Gonzales, 2005; Waters et al., in press), there has been little documentation of the specific intrusive history of the Black Mountain Southeast deposit. Consequently, mapping was undertaken in order to define the lithologies and alteration styles associated with mineralization, and delineate a paragenetic sequence for the Black Mountain Porphyry Southeast system (BMPSE). This chapter focuses on the intrusive rocks identified within the Black Mountain Southeast, their relative timings of emplacement and temporal changes in lithology. Thin section petrography was used to supplement and confirm field observations.

3.2 Previous work

Earlier lithological studies by Callow (1967), Balce (1979), Waters and Gonzales (2005), and Waters et al. (in press) identified a series of dioritic to andesitic intrusive rocks spatially associated with mineralization within the greater Black Mountain Intrusive Complex. Generally, these intrusive rocks were recognized as two distinct diorite porphyry phases linked to mineralizing events (at either Black Mountain Kennon, Southeast, Mexico or Thanksgiving), followed by a series of crosscutting andesitic mafic dikes. For example, a study of the Thanksgiving Mine by Callow (1967) identified three intrusive phases based on textural character and phenocryst content and crosscutting relationships:

1. An Older Diorite-porphyry

- 2. A Younger Diorite-porphyry
- 2. A series of late andesite dikes

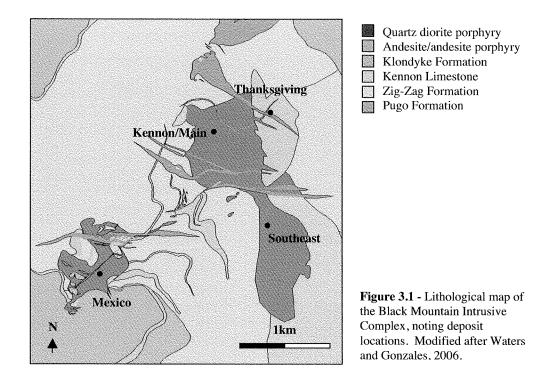
Similarly, Balce (1979) examined the Kennon ore body, noting spatially- and temporallyassociated stocks and dikes of quartz phenocryst-bearing quartz diorites. Waters and Gonzales (2005) mapped the greater Black Mountain Intrusive Complex during regional mapping of Baguio Mineral District, and confirmed the presence of a series of quartz diorites (Fig. 3.1). In particular, they delineated a succession of intrusive phases through crosscutting relationships, as well as Ar-Ar dating, to produce a rough chronology of magmatism. From oldest to youngest, these are:

- 1. A pre-mineralization hornblende quartz diorite porphyry at Kennon
- 1. An intra-mineralization quartz diorite porphyry at Kennon
- 1. A post-mineralization plagioclase hornblende andesite porphyry dike at Kennon

This chronology and series of rock types was corroborated by the findings of Waters et al. (in press), who also reported hornblende megacrystic dikes crosscutting (and thus post-dating) the mineralized intrusions. Though observed predominantly within the Kennon ore body, this series of intrusive rocks was inferred to represent magmatism at Southeast as well (Waters and Gonzales, 2005;Waters et al., in press).

Three intrusive rock types were recognized by Waters and Gonzales (2005) and Waters et al. (in press) at the Mexico prospect. These included hornblende diorites and plagioclase-phyric hornblende andesites, as well as stocks of the Black Mountain Intrusive Complex. The reference to stocks of "Black Mountain Intrusive Complex" is not specified in Waters et al. (in press), though it may refer to one or both of the voluminous quartz diorites identified at the Black Mountain Kennon ore body. As well, the designation of a hornblende andesite porphyry dike at Mexico as late mineral suggests that the andesitic magmatism took place after the emplacement of the dioritic intrusive bodies (Waters and Gonzales, 2005; Waters et al., in press). Waters and Gonzales (2005) and Waters et al. (in press) reported that mineralization of the Kennon, Southeast and Mexico ore bodies was a simultaneous, magmatically related event.

Previous studies of the BMIC (e.g., Waters and Gonzales, 2005; Hollings, 2006; Waters et al., in press; Hollings et al., in press) did not include the hornblende megacrystic mafic Liw-Liw Creek dikes as part of the BMIC, and have instead treated them as a preceding, separate intrusive event. However, Hollings (2006) and Hollings et al. (in press) noted that the Liw-Liw Creek magmas could represent a parental magma of the BMIC. This is discussed further in Chapter 5.



3.3 Methodology

Fieldwork was conducted during the first week of March 2008, and was centered in the Upper Bued River bed approximately five kilometers southwest of Baguio City center (16°21'07"N; 120°36'39"E). The mapping area was irregularly shaped, and extended northwards (up river) parallel to Kennon Road, and to the southeast up Liw-Liw Creek (Fig. 3.2). It covered a total area of approximately 0.5 km². Significant topographic relief and large, unstable landslide slopes (Fig. 3.3) limited outcrop documentation and examination to low-lying valley areas proximal to the Bued and Liw-Liw Creek rivers, and Kennon Road. Topographic base maps were provided by Anglo American Exploration (Philippines) Inc. at a scale of 1:1000 and were used in concert with GPS and pace and compass mapping techniques.

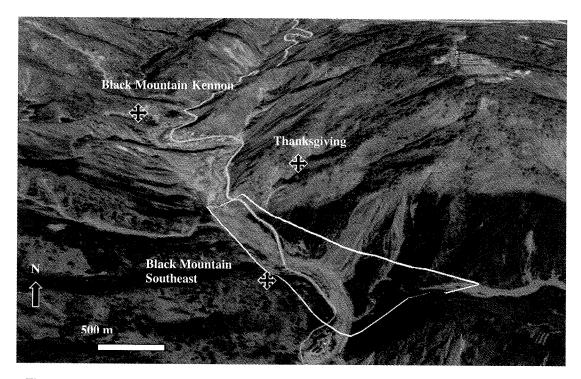


Figure 3.2 - Outline of the 2008 map area for this thesis, indicated by the white box projected on the ground. Note the location of Kennon Road (in yellow) as well as the gully leading up Liw-Liw Creek in the bottom right (Southeast) corner of the image. Image modified from Google Earth.




Figure 3.3 - The steep topography of the field area restricted the mapping area (Fig. 3.2) to the Bued River bed. (A) Facing southwards towards the Black Mountain field area from lookout along Kennon Road (photo by Peter Hollings, 2008); (B) facing northeast up a large landslide to the east of Kennon Road along the Bued River at the entrance to the Liw-Liw Creek runoff (photo by Peter Hollings, 2008).

3.3.1 Intrusive Phase Classification

The documentation of basic textural and mineralogical characteristics provided sufficient information to delineate unique intrusive phases at the Black Mountain Porphyry Southeast. In the field, phenocryst mineralogy and size, and overall textural character were used in conjunction with crosscutting relationships and spatial association with alteration and mineralization to distinguish intrusive events. A list of criteria, alone or in combination, was compiled by Sillitoe (2000) outlining textural, compositional and spatial characteristics for distinguishing unique intrusive phases in the field. This included: (1) abrupt truncation of early veinlets in older phases at the contacts with younger phases, (2) narrow zones of chilling in younger phases at the contacts with older phases, (3) narrow zones of flow-aligned phenocrysts in younger phases at the contacts with older phases, (4) xenoliths of older phases floating in younger phases, within close proximity to the contact with the older phase, (5) better textural preservation and lower fracture and veinlet densities in younger phases, and (6) abrupt decreases in Cu and Au content with decreasing age. Although not all pertinent to the intrusive rocks associated with the BMPSE, several of these criteria were assessed in delineating individual intrusive phases, serving as a supplement to basic textural and mineralogical characteristics.

Supplemental petrographic microscopy was used to further refine the field observations, noting:

- 1. Phenocrysts
 - a. Mineral(s)
 - a. Abundance: uncrowded (<50%) or crowded (>50%)
 - a. Size
- Groundmass character: aphanitic, very fine-grained (grain size 20-50μm), fine-grained (50-100μm), medium-grained (100-200μm)

3.4 Intrusive Phases of the Black Mountain Southeast Porphyry Deposit

Six major intrusive phases were defined through detailed (1:1000 scale) mapping of the Black Mountain Porphyry Southeast system (Fig. 3.4). In order of interpreted emplacement, these are:

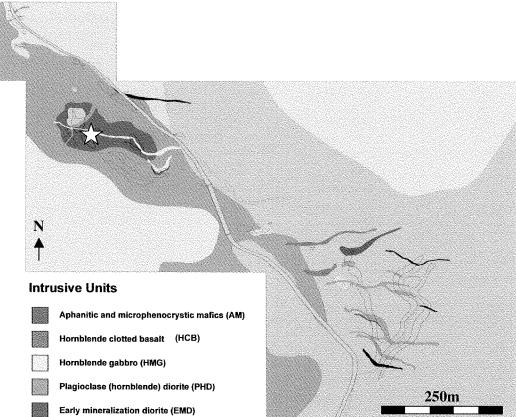
- 1. Liw-Liw Creek hornblende megacrystic basalt [LLC]
- 1. Early mineralization quartz diorite [EMD]
- 1. Plagioclase- and variably hornblende-phyric diorite [PHD]
- 1. Hornblende megacrystic and "clotted" gabbro [HMG]
- 1. Hornblende "clotted" basalt [HCB]
- 1. Aphanitic to plagioclase microphenocrysitc mafics [AM]

Each intrusive phase is described below based on its distribution within the field area, outcrop characteristics, petrographic characteristics (where available) and crosscutting relationships. Descriptions are listed in their interpreted order of emplacement, from oldest to youngest. Due to the scale of the map, many of the smaller crosscutting relationships cannot be displayed and are instead referred to through field photography where available. For spatial reference in the descriptive sections below, the center of the map area is signified by a star in Figure 3.4.

3.4.1 Liw-Liw Creek basalt [LLC]

The hornblende-phyric to megacrystic and variably plagioclase-phyric mafic Liw-Liw Creek (LLC) dikes were identified at four distinct localities in the field area (Fig. 3.4). The majority of outcrops of the LLC dikes are relatively distal to the center of the mapping area, with three outcrops identified along the Liw-Liw Creek runoff in the southeastern portion of the mapping area, crosscutting Pugo Formation basalt. One outcrop was identified along Kennon Road, approximately 125 meters northeast of the map center. All occurrences of the LLC intrusive rocks took the form of dikes (<3 meter wide), striking broadly E-W (Fig. 3.5a). Weathering of the dikes resulted in a light greenish gray appearance with a yellow rust-colored staining, whereas fresh rock faces were a dark gray (Fig. 3.5b and c).

The LLC dikes contain less than 35% phenocrysts by volume, the majority of which are hornblende (30-35% volume of the total rock). The hornblendes form




- Liw-Liw Creek mafic dikes (LLC)
- Pre-BMP diorite dike

Stratigraphic Units

Mirador Limestone - Marble - Skam Late Miocene to Early Pliocene Zig Zag Formation (lower member) Late Oligocene to Early Miocene Pugo Formation Cretaceous to Late Eocene

Figure 3.4 - Detailed lithological map of the Black Mountain Southeast field area (Fig. 3.1) produced during the March, 2008 field season. The white star indicates the map center and is used a spatial reference for lithological descriptions and outcrop locations throughout Chapter 3.



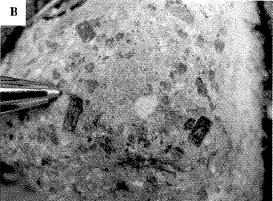


Figure 3.5 - Liw-Liw Creek mafic dikes at Black Mountain Southeast. (A) Dike width of less than one meter along Kennon Road, less than 150 meters from the map center; (B) light gray weathered surface of a boulder of Liw-Liw Creek mafic dike rock from the same outcrop; (C) rust colored staining on the exposed surface of a Liw-Liw Creek mafic dike up Liw-Liw Creek, and the dark gray fresh surface. All photos by David R. Cooke, 2008.

predominantly euhedral grains ranging from 2mm across, to more than 20mm and frequently exhibit twinning (Fig. 3.6a). Intergrowth of hornblende phenocrysts is also present, as some hornblende megacrysts are actually clusters of intergrown hornblende crystals (Fig. 3.6b). Prominent zonation is observed in a few hornblende phenocrysts, and is sometimes accompanied by degradation of the outer rim (Fig. 3.6c). Plagioclase feldspar phenocrysts (where present) represent less than 10% of the rock by volume, forming euhedral grains up to 5mm (Fig. 3.6d). The groundmass of the LLC dikes is characterized by fine- to medium-grained spindly plagioclase (>75%) crystals, with up to 25% hornblende and pyroxene.

The absence of clear crosscutting relationships makes it difficult to ascertain the temporal relationship of the LLC dikes to the rest of the Black Mountain Southeast intrusive suite. None of the dikes within the LLC runoff were observed in contact with younger Pliocene intrusive rocks. However, the dike observed closest to the map center above Kennon Road (Fig. 3.4) is implied to have been truncated by the younger intrusive

rocks. Despite the absence of a visible contact (it is paved over by the Kennon Road), there is no westward continuation of the east-striking LLC dike towards the map center (and the intrusive center). Directly below the Kennon Road outcrop in the Bued River bed, a presumably younger intrusive rock crops out without evidence of the LLC dike cutting it. The LLC dikes are therefore interpreted to be the oldest Pliocene intrusive phase present within the greater BMPSE system, in agreement with the observations and geochronology (Chapter 2; Chapter 4) of Waters and Gonzales (2005), Waters et al. (2006) and Waters et al. (in press).




Figure 3.6 - (A) Large, twinned hornblende phenocryst [BA08GS056; 2.5X mag., polarized light]; (B) cluster of hornblende phenocrysts [BA08GS056; 2.5X mag., polarized light; (C) compositional zonation in a degraded hornblende phenocryst [BA08GS056; 5X mag., polarized light]; (D) euhedral plagioclase phenocryst [BA08GS035; 2.5X mag., polarized light]. Pl – plagioclase feldspar; hbl – hornblende

3.4.2 Early mineralization quartz diorite [EMD]

The heavily quartz-vein stock worked Early Mineralization Diorite (EMD) is found only at the center of the mapping area in the form of a large, irregularly-shaped plug (Fig. 3.4) and is the main host of porphyry-type mineralization for the Black Mountain Southeast deposit. The outcrop is ovoid, with a long axis extending approximately 100 meters southeast. The EMD crops out as a light whitish-gray rock with "splotchy" rust-colored staining (Fig. 3.7a). Three distinct quartz vein orientations were identified in the field through displacement of crosscutting sets, indicating at least three stock working events (Fig. 3.7a and b). The earliest set of veins trend between 185 and 200 degrees, and are crosscut and displaced by a second set of quartz veins trending 150 to 160 degrees. A third set of quartz veins trending between 250 and 255 degrees were not as prevalent, and did not display any displacement where they crosscut the earlier veins (Fig. 3.7b).

The quartz vein stock work and ubiquitous quartz flooding have destroyed the primary textures of the EMD rocks. In slabbed and polished hand samples, primary mineral assemblages were not observed, and the overall texture of the rock is mottled and splotchy (Fig. 3.7c and d). Defining and identifying individual phenocryst and groundmass minerals was not possible. Mineralization is hosted by EMD, and occurs as very fine, disseminated pyrite and chalcopyrite throughout the rock. Replacement of what were presumably mafic phenocrysts (hornblende?) with sulfides is common and readily observable in polished slabs (Fig. 3.7c). Although rare, thin bands of molybdenite occur in the center of the quartz veins.

The EMD is crosscut by dikes or stocks from all of the other intrusive phases (aside from the LLC dikes and HCB; Fig. 3.4). For example, near the center of the mapping area it is cut by both a hornblende- and plagioclase-phyric diorite dike (intrusive unit PHD, described below) and a small (<0.25 meters wide) aphanitic andesite/basalt dike (intrusive unit AM, described below; Fig. 3.8a and b). Further to the southwest, a finely plagioclase-phyric basalt (AM) was observed cutting through the EMD outcrop (Fig. 3.8c). The prominent quartz vein stock working is unique to EMD and is truncated at all contacts with presumably younger phases, suggesting that the stock work followed the emplacement of EMD, but preceded emplacement of the remaining intrusive phases. The definite orientations of the quartz vein sets, along with their sharp contacts with the

EMD rocks, denote emplacement via infill of a series of fractures of the EMD stock. This requires that the unaltered EMD rocks had to have been emplaced and cooled enough to allow the brittle fracturing observed.

These observations suggest that emplacement of EMD followed that of the LLC dikes, but because its original mineral content cannot be ascertained, any compositional departure from the LLC magmatism is not detectable. However, the quartz flooding and veining of the original EMD rocks represents the first voluminous felsic/intermediate magmatism within the BMPSE system. This is consistent with the geochronology and observations of Waters and Gonzales (2005) and Waters et al. (in press) for the chronology of intrusive events at the Kennon ore body.

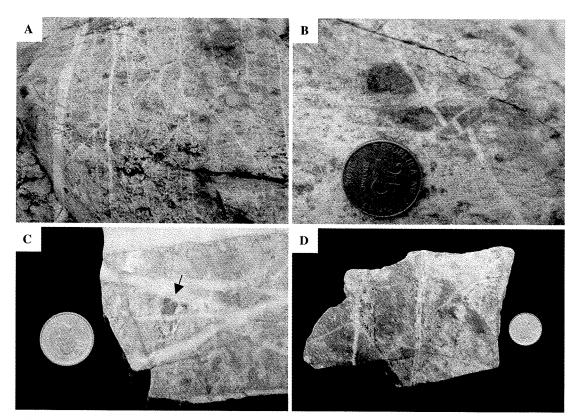


Figure 3.7 - (A) Quartz stock work veining in EMD accompanied by the typical rust-colored surface character (photo by Mike Baker, 2008); (B) offset of an early quartz vein by a later quartz veining event in the EMD (photo by Mike Baker, 2008); (C) polished slab of EMD, noting destruction of primary textures and replacement of a mafic phenocryst by very fine grained pyrite, indicated by the black arrow (sample BA08GS001); (D) destruction of primary textures in an EMD polished section (sample BA08GS012).




Figure 3.8 - (A) PHD dike crosscutting a plug of EMD; (B) fine grained andesite dike crosscutting an EMD plug; (C) plagioclase microphenocrystic dike displaying offset and crosscutting an outcrop of EMD. (All photos by Mike Baker, 2008)

3.4.3 Plagioclase and variably hornblende-phyric diorite (PHD)

The plagioclase and variably hornblende-phyric dioritic (PHD) rocks define the most surficially voluminous and texturally diverse intrusive phase at the BMPSE. The majority of PHD outcrop occurs as part of an irregular, oblong plug extending NW-SE through the map center, coincident with the Bued River bed (Fig. 3.4). Lateral dimensions of the plug are difficult to gauge as the long axis of the intrusive body exceeds the extent of the map area (approximately 1 km). However, the short axis (NE-SW) is approximately 100 meters at the center of the map area, covering the entire Bued River bed (Fig. 3.4). Confirmation of PHD rocks on the southwest bank of the Bued River through sampling was not possible due to the location of a river channel, however photographs of outcrop suggest that PHD extends westward beyond the riverbed (Figs.

3.4; 3.9a). As well, east-trending dikes of PHD exist in the Liw-Liw Creek runoff area, and are less than 4 meters wide. In outcrop, the rocks have a light to dark gray, mottled appearance, indicative of their relatively equigranular to crystal-crowded nature. Multiple phases of aplite and quartz dikes were identified in the central-western portion of the large PHD plug. They occur as thin (<50cm diameter), saccharoidal, pinkish-white, inter-fingering dikes (Fig. 3.9b).




Figure 3.9 • (A) PHD dikes cropping out on the west bank of the Bued River (photo by Mike Baker, 2008); (B) aplite dikes crosscutting PHD (photo by Mike Baker, 2008); (C) plagioclase phyric PHD demonstrating a clearly porphyritic texture (sample BA08GS054; photo by David R. Cooke, 2008); (D) outcrop of PHD demonstrating a more granitic, equigranular texture (photo by Mike Baker, 2008).

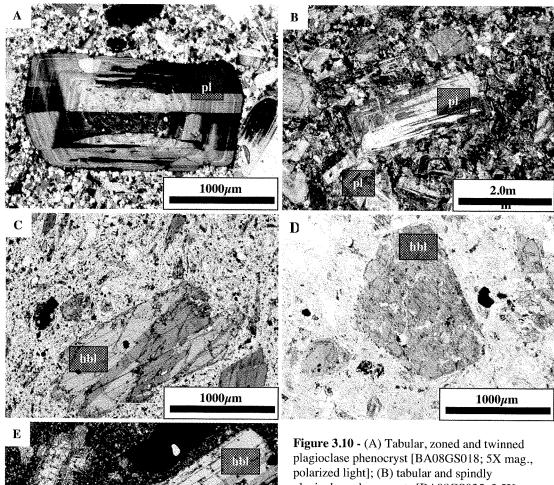
There is prominent textural and mineral mode variability in the PHD rocks. In the field, outcrop varied from clearly porphyritic rocks (Fig. 3.9c), to crystal crowded, equigranular rocks (Fig. 3.9d). The majority of granitic texture was identified within the southwestern section of the large plug of PHD (Fig. 3.4); the location of the distinctly porphyritic rocks was not specific to one section of the map area. The mineral mode of the PHD varies considerably, with plagioclase as the ubiquitous phenocrystic phase alongside varying hornblende phenocryst concentrations. The variation throughout this intrusive phase suggests the existence of multiple intrusive events. However, where observed together in outcrop, the contact between dominantly plagioclase-phyric diorites and plagioclase and hornblende-phyric diorites was gradational (e.g., 50 meters southeast of the map center, on the north bank of the Bued River). The contacts between the different textures identified within the PHD are also frequently gradational. Aplite dikes were observed in outcrops of PHD less than 100 meters south of the map area center. They were sparsely distributed, occurring as E-trending, thin (<0.5 meters wide), off-white dikes.

Cumulative phenocryst contents range from ~25% to 70% by volume. Plagioclase accounts for more than 60% of the phenocryst content of any PHD sample, and forms subhedral to euhedral, tabular, zoned phenocrysts ranging from 0.5 to 8mm in length (though ranges within individual samples tends to be smaller). Carlsbad twinning of plagioclase phenocrysts is common throughout the PHD sample suite (Fig. 3.10a). In some of the crystal crowded samples, a secondary group of smaller plagioclase phenocrysts (<1mm diameter) display concentric zoning but no twinning (Fig. 3.10b). Hornblende phenocryst contents range from 5% to 20% by volume with diameters of <1-6mm. They are generally euhedral to subhedral, with a few phenocrysts in each sample exhibiting compositional zonation or twinning (Fig. 3.10c). Crystal growth habits included a range of tabular, "stocky" crystals to and long, thin "spindly" crystals (Fig. 3.10d and e). Phenocryst size ranged from 1-6mm in diameter. Groundmass in both the equigranular and distinctly porphyritic samples is predominantly very fine- to mediumgrained quartz. The aplite dikes contained within PHD at the center of the map area are composed of fine- to medium-grained, equigranular, anhedral quartz (>95%; Fig. 3.11a). Trace hornblende phenocrysts were identified in a hand sample, wherein a hornblendebarren aplite dike truncated an aplite dike containing ~15% hornblende phenocrysts

(<250µm diameter; Fig. 3.11b). Thin chill margins (<1cm wide) were observed for both dikes.

Multiple dikes of PHD were observed crosscutting the plug of EMD (Fig. 3.4), suggesting a younger age of emplacement for the plagioclase- and hornblende- phyric diorites. For example, 15 meters south of the map center, a 0.75 meter wide dike of PHD displayed a chill margin at its contact with EMD (not displayed on the map due to scale). Because of its voluminous surface representation, there are also multiple examples of younger intrusives cutting across outcrops of PHD. A dike of hornblende megacrystic diorite (HMD) was observed crosscutting PHD rocks less than 200 meters southeast of the center of the map area (Fig. 3.4). A thin, plagioclase-phyric mafic dike (AM) approximately 30 meters northwest of the map center (not displayed on map due to scale) was also noted as cutting a dike of PHD. The series of aplite dike unique to the PHD outcrops at the center of the map area suggests multiple aplite dike events prior to the emplacement of the HMG. The chill margins present in hand sample imply emplacement into PHD after the host rock had cooled somewhat.

A 1-meter wide dike of plagioclase and hornblende-phyric diorite was observed approximately 125 meters north-northwest of the map center along Kennon Road (Fig. 3.4). Mineralogically and texturally it is indistinguishable from the PHD intrusive unit, containing similar phenocryst assemblages and crystal habits. However, it is significantly older than the PHD (Chapter 4) and is thus designated as a pre-Black Mountain Porphyry dike (pre-BMP).






Figure 3.10 - (A) Tabular, zoned and twinned plagioclase phenocryst [BA08GS018; 5X mag., polarized light]; (B) tabular and spindly plagioclase phenocrysts [BA08GS025; 2.5X mag., polarized light]; (C) twinned tabular hornblende [BA08GS005; 5X mag., plain light]; (D) tabular hornblende [BA08GS025; 5X mag., plain light]; (E) spindly hornblende [BA08GS023; 5X, polarized light]. Pl – plagioclase feldspar; hbl – hornblende

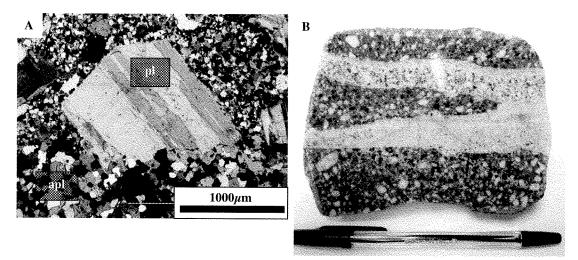


Figure 3.11 - (A) Tabular plagioclase feldspar phenocryst in PHD being cut by a dominantly quartz aplite dike; note the coarse-grained character of the aplite dike with respect to the PHD groundmass [BA08GS018; 5X mag., polarized light]; (B) a younger, hornblende-barren aplite dike cutting across an earlier hornblende-bearing aplite dike in PHD (BA08GS018). Pl – plagioclase feldspar; apl – aplite dike

3.4.4 Hornblende megacrystic and "clotted" gabbro [HMG]

Hornblende megacrystic and clotted gabbroic rocks were identified near the center of the mapping area as broadly E-trending dikes less than two meters wide (Fig. 3.4). In weathered outcrop, they appeared as off-white to gray mottled rocks with individual hornblende phenocrysts and megacrysts, as well as large (up to 15cm across) aggregates of hornblende megacrysts (Fig. 3.12a and b). Some of the clots were zoned with respect to hornblende phenocryst size, wherein the edges of the clot were composed of smaller, non-megacrystic hornblende (Fig. 3.12b).

Phenocryst content of HMG rocks includes the hornblende megacrysts and clots, plagioclase feldspar, and both orthopyroxene and clinopyroxene. However, phenocryst content and character varies depending on the scale of observation: examination at the outcrop and hand sample scales suggests sparse hornblende megacrysts (and megacrystic clots) in a coarse-grained (up to 5mm diameter) matrix of plagioclase, hornblende and pyroxenes. However, thin section petrographic study identified a fine to very fine-grained groundmass containing the hornblende, plagioclase and pyroxene phenocrysts. Similarly, cumulative approximations for phenocryst volume are difficult to determine based on the sparse spatial distribution of the hornblende megacrysts. There were

frequently only three or four examples of individual hornblende megacrysts within a given outcrop of HMG, and even fewer hornblende aggregates. Therefore, petrographic-

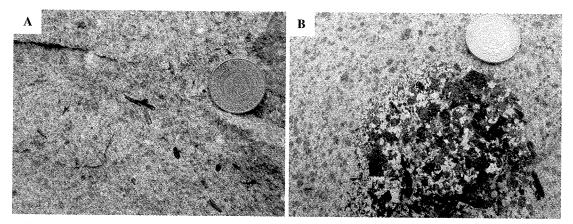



Figure 3.12 - (A) Individual hornblende megacrysts in a HMG dike; (B) hornblende megacrystic clot in HMG dike. Note the finer grained rim of the clot with respect to the coarser grained center. (Both photos by Mike Baker, 2008)

based volumetric approximations accounting for the plagioclase, non-megacrystic hornblende and pyroxene contents place total phenocryst volume between 40 and 60%. Plagioclase phenocrysts represent 30-45% of the total volume of the rock, and are between 1 and 2.5mm in diameter. They form euhedral to subhedral tabular and spindly phenocrysts, and exhibit distinct twinning (Fig. 3.13a). Unlike the previous intrusive phases, there is little-to-no zonation in the plagioclase phenocrysts of HMG. In thin section, patches of smaller (<0.5mm) spindly plagioclase crystals were observed (Fig. 3.13b). Hornblende phenocrysts account for less than 10% of total volume (not including the sparse megacrystic content), and form tabular and elongate euhedral to subhedral crystals with diameters between 1 and 7mm (Fig. 3.13c). Intergrown hornblendes are not uncommon, and compositional zoning was not identified (Fig. 3.13d). Pyroxene phenocrysts generally represent between 5 and 10% of the HMG rocks, with approximately equal concentrations of orthopyroxene and clinopyroxene. They occur as clusters of euhedral to subhedral phenocrysts with diameters between 1 and 2mm, and frequently exhibit twinning (Fig. 3.13e). The groundmass of HMG is fine-grained to very fine-grained, and is composed primarily of plagioclase feldspar.

The dikes of HMG were observed crosscutting the EMD plug in two locations: at the center of the mapping area, and about 75 meters to the east (Fig. 3.4). In both of

these outcrops, the HMG dike was also cut by a small (<0.5 meter diameter) plagioclasemicrophenocrystic mafic dike and an aphanitic mafic dike (the AM unit; Fig. 3.14). As well, the HMG dikes cut outcrops of PHD about 100 meters to the southeast of the map area center (Fig. 3.4). This set of crosscutting relationships suggests a relative age of emplacement after the EMD and PHD, but prior to the aphanitic and fine-grained mafic dikes observed throughout the mapping area (HCB and AM).






Figure 3.14 - A dike of aphanitic andesite/basalt (intrusive phase AM) contained in an HMG dike crosscutting the central EMD plug (Fig. 3.4).

3.4.5 Late-stage Mafic Intrusives

A series of fine-grained mafic dikes were noted in the field, ranging from thin (<25cm wide), aphanitic and finely plagioclase-phyric dikes at the center of the mapping area, to thicker (up to 4 meters wide) hornblende-phyric dikes containing large (up to 25cm diameter) clusters of non-megacrystic hornblende and plagioclase (500 meters southeast of the map center, along the Bued River; Fig. 3.4). The variability in the mineralogical composition and texture of this series of dikes suggests multiple intrusive phases. However, the relatively low volumetric representation within the BMPSE map area makes it difficult to establish timing relationships based on field observations. Therefore, a cautious division into two intrusive events is outlined below.


Hornblende "clotted" basalt [HCB]

The hornblende-phyric and hornblende-plagioclase clotted mafic dikes (HCB) were observed southeast of the map center in the Bued River, and take the form of thick (up to 4 meters wide), broadly E-trending dikes (Fig. 3.4). The weathered outcrops of HCB rocks was light gray, with significantly darker fresh surfaces. Despite their scarcity, the clots of hornblende and plagioclase (up to 25cm across) were apparent on both weathered and fresh faces.

Similar to the preceding HMG intrusive phase, the phenocryst content of the HCB dikes varies based on the scale of observation. Through petrographic analysis (and discounting the hornblende and plagioclase clots), the phenocryst content of HCB is between 35% and 45% by volume, and is dominantly hornblende. Euhedral to subhedral hornblende phenocrysts are up to 5mm in diameter, and occasionally exhibit zoning, twinning, or a combination of both (Fig. 3.15a and b). Smaller (<250 μ m diameter), subhedral or fragmental hornblendes are present as well (Fig. 3.15a). Trace amounts (<2% by volume) of subhedral clinopyroxene were observed in thin section (Fig. 3.15c). The groundmass is aphanitic. The hornblende-plagioclase clots are composed predominantly of hornblende phenocryst (95% volume of the clots), and exhibit a zoned nature wherein hornblende phenocryst size decreases (3mm diameters dropping down to approximately 100 μ m) from the interior of the clot outwards towards the rim, which is sharply marked by a thin (approximately 1.5mm thick) layer of subhedral plagioclase phenocrysts (up to 1mm diameter; Fig. 3.15d-e).

Interaction between the HCB dikes and the other intrusive phases of the BMPSE was not observed in the mapping area. All contacts were with Pugo Formation rocks, and did not directly suggest a relative timing for emplacement of the HCB dikes (with respect to the BMIC). However, the broad mineralogical similarities with HMG rocks, and the presence of hornblende-plagioclase clots may suggest that the HCB dikes represent a product of magmatism similar to that of the preceding HMG unit. The major distinguishing factor between the two intrusive rock types is phenocryst abundance: because of their lower phenocryst content and finer-grained nature, the HCB dikes may represent more rapid crystallization of magmatism during the cooler, waning stages of the BMPSE porphyry system. Conversely, the HMG dikes contain more abundant

phenocrysts (and megacrysts), and may represent longer crystallization times afforded by remnant heat from the emplacement of the preceding, voluminous PHD. The HCB intrusive phase is therefore cautiously implied to have been emplaced after the HMG dikes.



Pl - plagioclase feldspar; hbl - hornblende; gm - groundmass

Aphanitic to plagioclase microphenocrystic mafics [AM]

A series of aphanitic to finely plagioclase-phyric mafic dikes were observed throughout the map area (Fig. 3.4). Termed the AM intrusive unit, most outcrops were of thin (<50cm wide), E- or NW-oriented dikes, though one outcrop (approximately 500 meters southeast of the map center) was relatively wide (10 meters thick). Four outcrops were observed within 50 meters of the center of the map area, while three were identified near the meeting point of the Liw-Liw Creek runoff and the Bued River in the southeast of the mapping area (Fig. 3.4). Weathered outcrop was a dull light to dark gray, and phenocryst content (if present) was faintly distinguishable. Fresh faces of AM dikes revealed a dark gray color, though phenocryst content was still obscured.

Textural variation between the individual dikes is minimal, as most are aphanitic with little-to-no phenocryst content. Sparse (<5% by volume) plagioclase and hornblende phenocrysts were identified at three outcrop locations, all of which are within 100 meters of the center of the map area. Plagioclase takes the form of small (<2mm diameter) tabular, subhedral phenocrysts that account for most (~95%) of the phenocryst content (where phenocrysts were observed). Trace hornblende phenocrysts were identified in one outcrop (100m southeast of the map center), and are euhedral with diameters less than 2 mm.

Interaction of AM dikes with earlier intrusive phases is confined to outcrops within 50 meters of the center of the deposit (and map area), where surface representation of EMD, PHD and HMG is the most abundant. One outcrop at the exact center of the map area illustrates the relatively late emplacement of AM dikes, as a 1 meter thick HMG dike cutting through EMD is cut by a thin (25cm thick) aphanitic mafic dike (Figs. 3.4; 3.14). Similarly, 75 meters to the southeast of the map center, a 50cm wide, finely plagioclase-phyric mafic dike exhibits a distinct chill margin where it crosscuts both EMD and HMG (Figs. 3.4; 3.16). Through these field relationships, it is clear that the broadly fine-grained, mafic magmatism of the AM intrusive phase followed that of the more porphyritic and granitic EMD, PHD and HMG.




Figure 3.16 - An offset, <50cm wide plagioclase microphenocrystic mafic dike (AM) cross cutting both the EMD and HMG intrusive units (photo by Mike Baker, 2008).

3.5 Discussion

The intrusive history of the Black Mountain Southeast intrusive rocks detailed above denotes an abrupt shift from megacrystic mafic dikes, to voluminous stocks and plugs of relatively felsic equigranular and porphyritic intrusives, followed by a gradual transition to mafic fine-grained dikes. With the inclusion of the LLC mafic dikes, the Black Mountain Southeast porphyry system's magmatism appears to have evolved from maficto-felsic-to-mafic throughout its lifetime. Both the rock types identified and their order of emplacement are broadly concurrent with the rough petrogenetic sequence reported by Waters and Gonzales (2005) and Waters et al. (in press).

The evolving phenocryst content of the Black Mountain Southeast Intrusive Suite also emphasizes the mafic-to-felsic-to-mafic progression: the hornblende phenocryst content of the LLC dikes is supplemented with quartz and plagioclase (EMD and PHD), followed by the addition of clinopyroxene and/or orthopyroxene and the removal of quartz with the emplacement of HMG onward. The emergence of pyroxene phenocrysts and/or microphenocrysts in a system previously dominated by hornblende is indicates of increasingly mafic magmatism. This runs contrary to what is predicted by closed system magmatic fractionation (a temporal trend of mafic to felsic), and thus suggests that a process outside of fractional crystallization played a major role the generation of the Black Mountain Southeast Intrusive Suite.

Textural changes observed within the rocks of the Black Mountain Southeast deposit are difficult to highlight, as individual intrusive phases exhibit high textural variability (e.g., the PHD intrusive phase), or no primary texture at all (e.g., EMD). However, within the intrusive phases following the EMD, there is a broad shift from crystal-crowded and distinctly porphyritic textures, to weakly porphyritic and dominantly aphanitic rocks. This advancement towards finer-grained igneous rock may be a sign of waning heat within the evolving porphyry system, limiting the growth of phenocrysts and supporting the timing relationships detailed above. This is supported by the observation of a trend towards decreased volumetric representation at the surface of the mapping area with successive intrusive events, suggesting diminishing magmatic activity in the Black Mountain Southeast porphyry system.

Previous work on the formation and evolution of porphyry systems by Keith et al. (1997), Hattori and Keith (2001), Maughan et al. (2002), Lickfold et al. (2007), Sillitoe (2010) and others suggested that the introduction of a mafic magma to the base of a porphyry system (mafic underplating) is a crucial process in the formation of mineralizing fluids and the development of porphyry-style mineralization. The increasingly mafic mineralogy of successive intrusive phases at Black Mountain Southeast could be a byproduct of such an influx of mafic magma. Were a mafic melt to be introduced into the intra-crustal parental magma body that gave rise to the Black Mountain intrusive rocks early in the system's lifetime, one would expect to see increasing lithological, mineralogical and geochemical representation of the mafic melt within shallow-crustal products. The lithological and mineralogical evidence of the mafic underplating process is observed at Black Mountain Southeast; the geochemical

and mineralogical implications of (and evidence for) mafic underplating are discussed in Chapters 5 and 6.

An explanation for the origin of the hornblende clots observed in the HMG and HCB is not clear. Waters and Gonzales (2005) observed amphibolite clusters in the Liw-Liw Creek dikes, and suggested that they were sub-arc mantle xenoliths. While this explanation is viable, the gradational sizing (and euhedral nature) of hornblende phenocrysts within the HMG and HCB clots may suggest a non-xenolithic nature. More specifically, if the finer-grained edges of the clots are interpreted to be chill margins, the clots may represent pegmatoidal "sweats" within the HMG and HCB magmas.

3.6 Summary

Six intrusive phases were identified at the Black Mountain Southeast porphyry deposit through field mapping and petrographic study. In order of oldest to youngest, these are:

- 1. Liw-Liw Creek hornblende megacrystic basalt [LLC]
- 2. Early mineralization quartz diorite [EMD]
- 3. Plagioclase- and variably hornblende-phyric diorite [PHD]
- 4. Hornblende megacrystic and "clotted" gabbro [HMG]
- 5. Hornblende "clotted" basalt [HCB]
- 6. Aphanitic to plagioclase microphenocrysitc mafics [AM]

The mineralogical and textural evolution of these intrusive rocks defines a trend of maficto-felsic-to-mafic magmatism in the Black Mountain Southeast system throughout its magmatic lifetime. This implies that the generation of the Black Mountain Southeast magmas was a product of processes other than fractional crystallization, such as mafic underplating.

4.1 Introduction

Five new U-Pb dates and four new Ar-Ar ages have been generated for undated intrusive phases at the Black Mountain Southeast deposit. The samples are referred to below based on the intrusive phase subdivisions outlined in Chapter 3, and are compared with previously reported dates for the greater Black Mountain Intrusive Complex (Chapter 2). Methodology and lab procedures for the U-Pb and Ar-Ar dating techniques are summarized in Appendix 1.1 and 1.2, respectively.

4.2 Previous Work

One biotite and four amphibole Ar-Ar dates were reported by Waters and Gonzales (2005) and Waters et al. (in press) for the intrusive phases mapped by Gonzales (2004) at the Black Mountain Kennon ore body and the Mexico prospect (Chapter 2; Table 4.1). Analysis of alteration biotite from an inter-mineral quartz diorite porphyry at Kennon returned an age of 2.95 ± 0.05 Ma, while amphibole analyses from a late-mineral hornblende andesite porphyry and a pre-mineral hornblende quartz diorite porphyry at Kennon returned ages of 2.81 ± 0.24 Ma and 2.98 ± 0.30 Ma, respectively. Two samples of hornblende andesite porphyry from Mexico returned hornblende Ar-Ar ages of 2.90 ± 0.15 and 3.09 ± 0.15 Ma.

4.3 New Dates for the Black Mountain Southeast Intrusive Suite

The new U-Pb and Ar-Ar ages generated for this study are summarized in Table 4.1 and Figure 4.1; locations of the dated samples are shown in Figure 4.2. The U-Pb ages for the Black Mountain Southeast intrusive rocks include one sample from the Liw-Liw Creek mafic dikes (LLC) and four samples from the plagioclase- and variably hornblende-phyric diorite (PHD; Chapter 3). The new Ar-Ar dates include one sample of LLC, one sample of a hornblende-plagioclase megacrystic clot contained in a dike of HMG, one sample of PHD, and one sample of a pre-BMP porphyritic dike (visually similar to the PHD; Chapter 3).

Based on the new U-Pb dates, a range of 3.00 Ma to 2.79 Ma is proposed for the PHD. The inclusion of the Ar-Ar date for PHD intrusive phase augments this range to 3.06 Ma to 2.60 Ma, as the inherently larger error involved in Ar-Ar dating eclipses the cumulative range of U-Pb error (Table 4.1). The two dates for the Liw-Liw Creek mafic dikes are 3.20 ± 0.02 Ma (U-Pb) and 4.73 ± 0.17 (Ar-Ar), suggesting an age range of 4.90 Ma to 3.18 Ma (Table 4.1). The clot contained in the HMG has an amphibole Ar-Ar age of 2.81±0.15 Ma. The pre-BMP porphyry dike dates at 6.39 ± 0.49 Ma (Table 4.1). All dates produced for this study are statistically robust, with U-Pb ages calculated as 3, 4 or 5-point ²⁰⁶Pb/²³⁸U weighted averages, or Ar-Ar plateau ages derived from the release of between 78% and 96% ³⁹Ar (Table 4.1, Figs. 4.3 and 4.4).

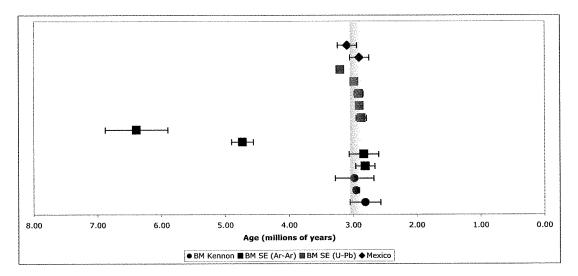


Figure 4.1 - Reported ages for the greater Black Mountain Intrusive Complex and respective 2 sigma errors. Dark blue data points indicate Ar-Ar geochronology; red indicates U-Pb. Squares indicate Black Mountain Southeast samples (from this study only); diamonds and circles indicate Mexico and Black Mountain Kennon samples, respectively (from Waters and Gonzales, 2005; Waters et al., in press). The shaded bar represents a time constraint on mineralization at Black Mountain Southeast by the observations of Waters and Gonzales, (2005) and this study.

Sample	Metho	d Locality	Min	. Rock Type	Size (#)	Purity	Apparent	±20	% of	Method	Source
Number					mm	(%)	Age (Ma)		³⁹ Ar		
BA08GS007	U-Pb	BM SE	zr	hbl-pl diorite		MANZARAHAN CORACHISTOR	2.98	0.02		5-pt 206Pb/238U	This study
				porphyry (PHD)						weighted average	
BA08GS013	U-Pb	BM SE	zr	pl diorite			2.91	0.07		4-pt 206Pb/238U	This study
				porphyry (PHD)						weighted average	
BA08GS019	U-Pb	BM SE	zr	pl diorite			2.90	0.04		3-pt 206Pb/238U	This study
				porphyry (PHD)						weighted average	
BA08GS040	U-Pb	BM SE	zr	hbl-pl diorite			2.87	0.08		4-pt 206Pb/238U	This study
				porphyry (PHD)						weighted average	
BA08GS054	U-Pb	BM SE	zr	pl andesite			3.20	0.02		4-pt 206Pb/238U	This study
				porphyry (LLC)						weighted average	
BA08GS009	Ar-Ar	BM SE	hbl	hbl megacrystic	0.30-0.50	99	2.81	0.15	89.1	Plateau	This study
				clot (HMG)					~	-	
BA08GS030	Ar-Ar	BM SE	hbl	pl diorite porphyry (PHD)	0.30-0.50	99	2.83	0.23	95.5	Plateau	This study
BA08GS056	Ar-Ar	BM SE	hbl	hbl megacrystic	0.30-0.50	99	4.73	0.17	88.0	Plateau	This study
				basalt (LLC)							
BA08GS038	Ar-Ar	BM SE	hbl	hbl-pl diorite	0.30-0.50	99	6.39	0.49	77.7	Plateau	This study
				porphyry (pre- BM)							
806106	Ar-Ar	BM	hbl	hbl andesite	0.36-0.85	99	2.81	0.24	65.7	Plateau	Waters and
		Kennon		porphyry							Gonzales
											(2005)
806107	Ar-Ar	BM	bt	qtz diorite	0.36-0.85	99	2.95	0.05	25.7	Maximum	Waters and
		Kennon		porphyry							Gonzales (2005)
806108	Ar-Ar	BM	hbl	hbl-qtz diorite	0.36-0.85	98	2.98	0.30	97.8	Plateau	Waters and
		Kennon		porphyry							Gonzales
											(2005)
806104	Ar-Ar	Mexico	hbl	hbl andesite	0.36-0.85	99	3.09	0.15	63.7	Plateau	Waters and
				porphyry							Gonzales
											(2005)
806103	Ar-Ar	Mexico	hbl	hbl andesite	0.36-0.85	98	2.90	0.15	82.5	Plateau	Waters and
				porphyry							Gonzales
00102	AI-AI	WICXICO	101	porphyry	0.00-0.83	70	2.70	0.15	04.3	i lawau	

Table 4.1 – Summary of new U-Pb and Ar-Ar ages for previously undated intrusive rocks from Black Mountain Southeast, as well as reported Ar-Ar ages from Black Mountain Kennon and the Mexico Prospect intrusive rocks (Waters and Gonzales, 2005; Waters et al., in press).

Abbreviations: % of 39 Ar = fraction of 39 Ar released used to calculate the apparent 40 Ar- 39 Ar age. Min. = mineral dated; zr for zircon, bt for biotite or hbl for hornblende (amphibole). Pur (%) = sample purity.

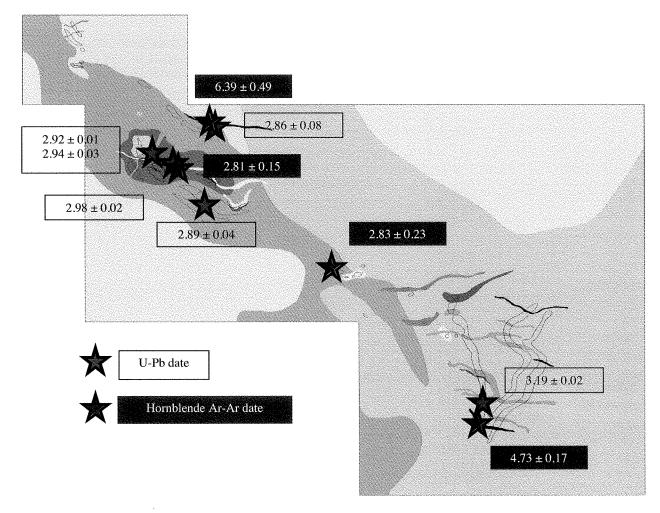
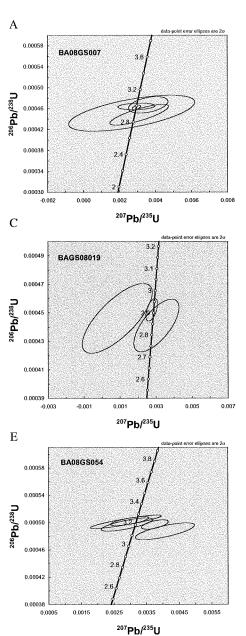
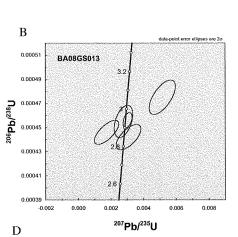
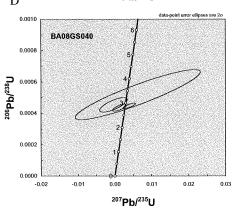
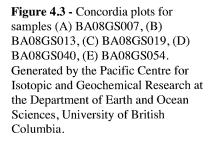


Figure 4.2 - Sample locations of the new Ar-Ar and U-Pb dates for the Black Mountain Southeast intrusive rocks (from March 2008 field season).









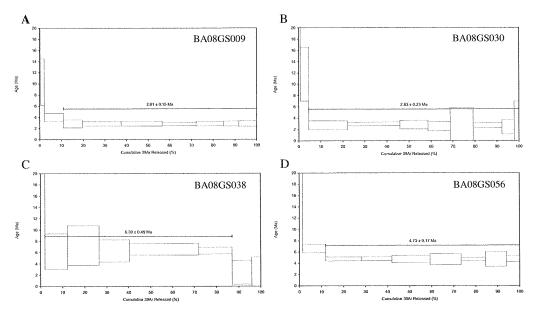


Figure 4.4 - Ar-Ar plateau ages for samples (A) BA08GS009, (B) BA08GS030, (C) BA08GS038, (D) BA08GS056. Generated by John Huard, College of Oceanic and Atmospheric Sciences, Oregon State University, Corvallis, Oregon.

4.4 Discussion

Combined with its inter- to late-mineralization timing, the age range of the PHD (ca. 3-2.79 Ma; Table 4.1) defines a minimum age of 3.00 Ma for the emplacement of the Early Mineralization Diorite (EMD; Chapter 3) and the peak of mineralization at Black Mountain Southeast. The intrusive phase hosting mineralization at the Kennon ore body was defined by Waters and Gonzales (2005) as a quartz diorite porphyry, roughly matching the description of the EMD (Chapter 3). The reported age of potassic alteration associated with mineralization from the Kennon quartz diorite porphyry (2.95±0.05 Ma; Waters and Gonzales, 2005) is consistent with the implied age of mineralization at Black Mountain Southeast (Fig. 4.1). The maximum age of mineralization at Kennon is inferred to be younger than the 2.98±0.30 Ma age of a pre-mineralization hornblende quartz diorite porphyry, which is also in agreement with the inferred age of mineralization at Southeast (Waters and Gonzales, 2005).

The reported ages for the late-mineralization hornblende andesite porphyries at the Mexico prospect suggest that they were emplaced during the waning stages of mineralization (Table 4.1; Fig. 4.1; Waters and Gonzales, 2005). This suggests that mineralization at Mexico was broadly concurrent with the formation of the Kennon or Southeast ore bodies. The dates produced for the Liw-Liw Creek mafic dikes confirm their pre-mineralization emplacement, in agreement with Waters and Gonzales (2005).

The Ar-Ar age reported for a hornblende cluster in the HMG intrusive phase (Table 4.1) falls within the upper end of the range defined by the preceding PHD unit. The relatively young age of the hornblende clot indicates that it is not a sub-arc mantle xenolith, as originally suggested by Waters and Gonzales (2005) for the Liw-Liw Creek dikes. The presence of a ~6.4 Ma pre-BMP intermediate porphyry dike within the map area (Fig. 4.2) suggests that despite the proposed magmatic hiatus between 17 and 5 Ma (Chapter 2), volumetrically minor intermediate magmatism was occurring.

4.5 Summary

The new ages presented herein confirm the Black Mountain Intrusive Complex as the oldest mineralized intrusive suite of the Baguio Mineral District (Chapter 2), with initial emplacement of the Liw-Liw Creek mafic dikes estimated at up to ca. 4.9 Ma, and emplacement of felsic magmas beginning approximately 3.0 Ma. Within the context of the Black Mountain Southeast Intrusive Suite (Chapter 3), the new dates indicate that primitive mafic magmatism was present prior to mineralization in the form of hornblende andesite and porphyry dikes at Mexico and plagioclase and hornblende-phyric mafic dikes in Liw-Liw Creek. Coupled with its interpreted chill margin (Chapter 3), the young age of the HMG hornblende clot implies that it is not a sub-arc mantle xenolith, as suggested for similar clots in the Liw-Liw Creek mafic dikes (Waters and Gonzales, 2005), but rather a pegmatitic sweat or possibly an autolith. Despite its relative rarity within the map area, the presence of a pre-Black Mountain intermediate porphyry dike suggests that generation of small volume magmatic events did occur during late Miocene.

Chapter 5

Geochemistry and Petrogenesis

5.1 Introduction

The temporal change in magmatism from mafic-to-felsic-to-mafic compositions present within the Black Mountain Southeast Intrusive Suite (BMSIS; Chapter 3) suggests a complex sub-arc magma generation process and intra-crustal magmatic evolutionary history. Utilizing whole rock geochemistry and Rb/Sr and Sm/Nd isotopic systematics, this chapter examines the sub-arc and intra-crustal generation and evolution of the Black Mountain Southeast Intrusive Suite in its own right and within the context of the fertile Pliocene magmatism of the Baguio mineral district.

5.2 Previous Work

The geochemistry of the intrusive rocks in northern Luzon and the Baguio mineral district is well documented. The combination of world-class mineralization and young oceanic arc development and evolution has attracted the attention of industry geologists and academics alike. Regional (Luzon) and local (Baguio mineral district) geochemical data sets have been compiled and/or generated by a number of authors (e.g., Defant et al., 1989; Yumul et al., 1995, 2000, 2003a, 2003b; Yang et al., 1996; Maury et al., 1998; Sajona et al., 1999; Bellon and Yumul 2000, 2001; Bautista et al., 2001; Dimalanta and Yumul, 2003; Waters and Gonzales, 2005; Hollings, 2006; Polve et al., 2007; Hollings et al., in press; Waters et al., in press) to investigate the geodynamic and magmatic evolution of Luzon and the Baguio district.

Specific examination of the Late Miocene to Pliocene intrusive rocks of the Baguio mineral district and their associated mineralization has been conducted by Hollings and Cooke (2005), Waters and Gonzales (2005), Hollings (2006), Polve et al. (2007), Hollings et al. (in press) and Waters et al. (in press). However, geochemical data specifically from the Black Mountain Intrusive Complex (BMIC; Chapter 3) is scarce, and is limited to 18 whole rock geochemical analyses (Hollings, 2006) and seven Rb-Sr and Sm-Nd isotope analyses (Polve et al., 2007; Hollings, in press). There are no published data sets for the Black Mountain Southeast Intrusive Suite.

5.3 Whole Rock Geochemistry

This section describes the compositional range of the sampled intrusive suites through an assessment of the whole rock geochemical characteristics of the individual intrusive phases of the BMSIS (Chapter 3). The results provide insight into the apparent temporal changes in magmatic composition across the intrusive complex.

A total of 42 samples from the Black Mountain Southeast were analyzed for their major and trace element geochemistry by Acme Labs. Detailed methodology can be found in Appendix 1.3. The sample suite was selected to highlight the diversity of magmatic rocks present within the Black Mountain Southeast Intrusive Suite and to ultimately explore geochemical variations throughout the magmatic evolution of the Black Mountain Porphyry Southeast system.

Representative whole rock geochemical data from this study is presented in Appendix 2.1. All intrusive phases previously identified in Chapter 3 are represented in the sample suite: five samples are associated with the Liw-Liw Creek mafic dikes (LLC), two samples are early mineralization diorite (EMD), 14 samples of plagioclase and hornblende-phyric diorite (PHD), five samples of hornblende megacrystic gabbro (HMG), three samples of hornblende clotted basalt (HCB), and six samples of aphanitic to microphenocrystic mafic dikes (AM). Seven additional samples were analyzed that are not associated with the BMSIS, including five samples of Pugo Formation mafic extrusive rocks, one sample of Zig-Zag Formation marble, and two samples of pre-BMIC intermediate porphyry dikes (Appendix 2.1).

5.3.1 Element Mobility within the Black Mountain Southeast Intrusive Suite

The mobility of Large Ion Lithophile Elements (LILE) within porphyry environments of the Baguio district has been noted by Hollings (2006) and Hollings et al. (in press). It is therefore imperative to qualify the mobility of LILE prior to the examination and discussion of the geochemical characteristics of the Black Mountain Southeast, so that accurate classification methods are used.

Harker plots of SiO_2 versus the LIL elements/oxides K_2O and Rb, Na_2O and High Field Strength Element (HFSE) oxide TiO_2 are displayed in Figure 5.1. Despite a weak

positive correlation of K_2O and Rb with SiO₂ (as would be expected from a magma undergoing fractional crystallization; Hollings et al., in press), the scatter of data in Figures 5.1a and b demonstrates the relative mobility of LILE within the Black Mountain Southeast Intrusive Suite. Assigning a best-fit trend line for K_2O and Rb produces low R^2 values of 0.037 and 0.041, respectively (Fig. 5.1a and b). Na₂O displays a similar weak positive correlation with SiO₂, with a slightly higher R^2 value of 0.099 (Fig. 5.1c), whereas the relatively immobile TiO₂ yields a tightly clustered negative trend, with an R^2 value of 0.521 (Fig. 5.1d).

These findings are very similar to the findings of Hollings et al. (in press) for the intrusive centers of the Baguio district, wherein moderate alteration-driven remobilization of K and other LILE was confirmed. However, Hollings et al. (in press) noted that the majority of HFSEs and major elements remained unaffected, as is the case for the BMSIS samples reported here.

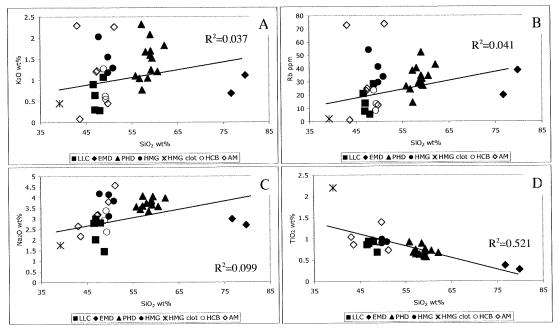


Figure 5.1 - Plots of highly mobile (A) K_2O , (B) Rb, (C) less mobile Na_2O , and (D) immobile TiO_2 versus SiO₂ for the intrusive rocks of the Black Mountain Southeast porphyry system.

5.3.2 Geochemistry of the Black Mountain Southeast Intrusive Suite

The intrusive rocks associated with the BMSIS have low- to high-K calc-alkaline affinities when plotted on a SiO_2 versus K_2O discrimination diagram (Fig. 5.2; Peccerino

and Taylor, 1976), with the majority of the suite plotting in the medium-K field. On a plot of total alkali content ($K_2O + Na_2O$) versus silica (TAS diagram; Fig. 5.3; Rollinson, 1993), the rocks of the Black Mountain Southeast plot as basalt, basaltic andesite and andesite, with broadly low- to medium-K calc-alkaline affinities. A few samples with relatively higher alkali contents plot as tephrite/basanite through trachybasalt to basaltic trachyandesite, with two samples of rhyolitic composition.

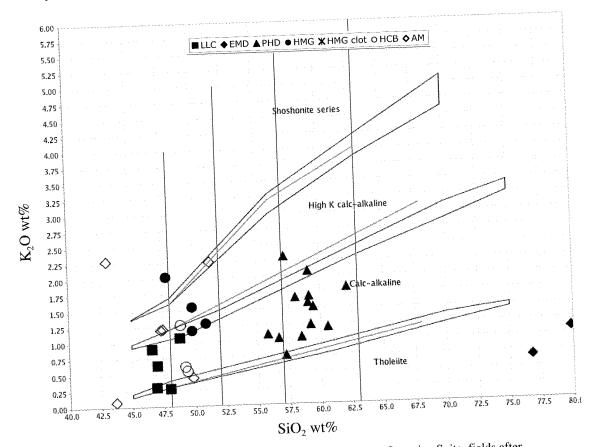


Figure 5.2 - Affinity classification for the Black Mountain Southeast Intrusive Suite, fields after Peccerillo and Taylor (1976).

The previously defined remobilization of K calls into question the reliability of the TAS and SiO₂ vs. K₂O methods for determining rock type and affinity (e.g., Hollings et al., in press). Crawford et al. (2007) proposed that this issue could be addressed by constructing a diagram of K₂O/Al₂O₃ versus P₂O₅/Al₂O₃. Plotted on the Al₂O₅-normalized discriminator diagram (Fig. 5.4), the Black Mountain Southeast intrusive suite has a low-to high-K affinity, with the majority of the samples reflecting a low- to medium-K

compositions. This is consistent with the affinities determined from Figure 5.2, with the majority of the samples plotting as medium-K calc-alkaline rocks on both diagrams. The slight disparity between the low- to medium-K affinities indicated in Figure 5.2 and Figure 5.3, and distinctly medium-K affinities in Figure 5.4 likely stems from a slight K-enrichment. Specifically, if remobilization of potassium during alteration was manifested as an overall enrichment in the sample suite, relying solely on raw K_2O values to determine rock type and affinity would readily reflect this enrichment, as seen in Figure 5.2. These observations confirm that despite apparent LILE remobilization during hydrothermal alteration (highlighted by a slight K-enrichment), other major element concentrations have remained largely unaffected, and the Peccerillo and Taylor (1976) and Robinson (1993) diagrams can be used to accurately classify the rock type and affinity of this sample suite.

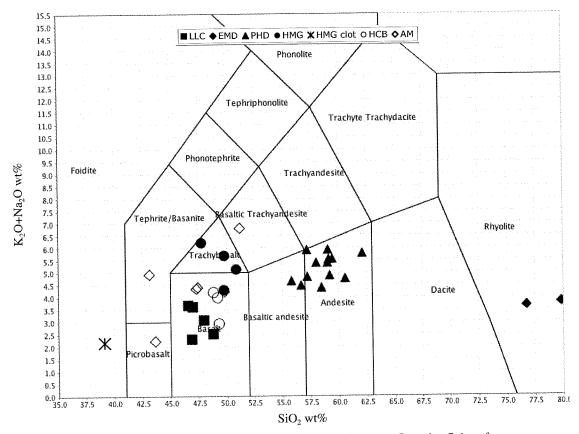


Figure 5.3 - Total Alkali-Silica diagram for the Black Mountain Southeast Intrusive Suite, after Robinson (1993).

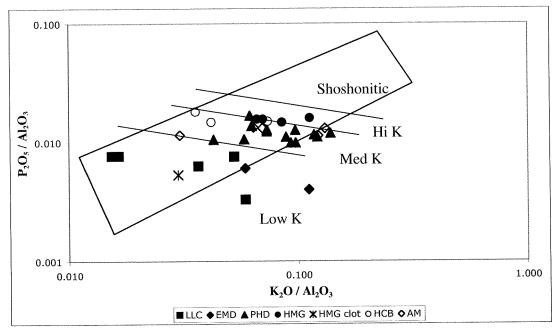


Figure 5.4 - Al-oxide normalized discriminator diagram, after Crawford et al. (2007).

Major element geochemical trends for the Black Mountain Intrusive Suite are readily discernable in Figure 5.5. Most of the major element oxides decrease with increasing SiO₂ content, with the exceptions of Na₂O and Al₂O₃. The major element oxides CaO, TiO₂ and Fe₂O₃ exhibit the most tightly clustered negative correlation with SiO₂, suggesting compatible behavior within the Black Mountain Southeast magmatic system (Fig. 5.5). It is important to note that the terms "compatible" and "incompatible" are used to describe Harker trends and do not imply liquid lines of descent. Element oxide Al₂O₃ and to some extent MgO, exhibit the same negative trends above a minimum SiO₂ content of 52.5% (Fig. 5.5; Appendix 2.1), corresponding with the SiO₂ wt% division between the PHD and HMG intrusive suites. Below this SiO₂ cutoff, the correlation is less obvious. For Al₂O₃, the scatter is represented by an overall decrease in value, as the maximum value of these elements (within the HCB and AM intrusive units) is less than that of the preceding HMG (Fig. 5.5; Appendix 2.1). Na₂O (Fig. 5.5f) displays a weak positive correlation with SiO₂, demonstrating incompatible behavior within the BMSIS (Fig. 5.5f).

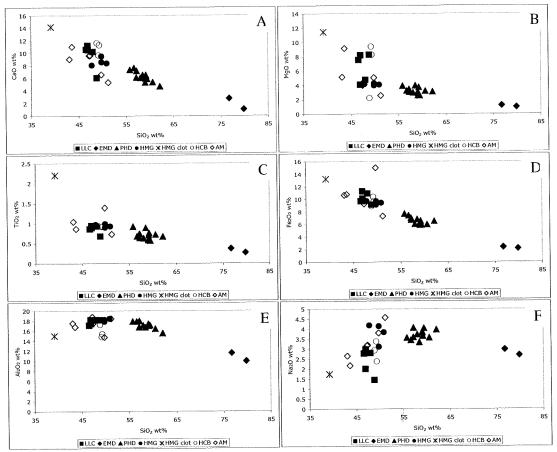
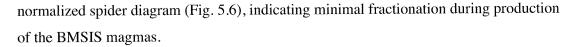


Figure 5.5 - Major element oxides plotted against SiO₂; (A) CaO vs. SiO₂, (B) MgO vs. SiO₂, (C) TiO₂ vs. SiO₂, (D) Fe₂O₃ vs. SiO₂, (E) Al₂O₃ vs. SiO₂, (F) Na₂O vs. SiO₂.

Light Rare Earth Element (LREE) enrichment and HFSE depletion characterize most of the identified intrusive phases (Fig. 5.6). However, the EMD rocks, some samples of the Liw-Liw Creek mafic dikes and the AM dikes are distinct from the other intrusive phases. Levels of LREE enrichment range considerably; the majority of samples exhibit chondrite-normalized La/Sm_{en} values between 2.0 and 4.5 and a propensity towards higher LREE enrichment with higher silica content (Fig. 5.7). The exception to this is the EMD intrusive phase which has the highest silica content of all intrusive phases identified at Black Mountain Southeast (77-80 wt % SiO₂), but very low to unfractionated LREEs (La/Sm_{en} ranges 1.0 to 1.5; Appendix 2.1). The Liw-Liw Creek and AM dikes also exhibit only weak LREE fractionation, with La/Sm_{en} values all below 1.75 (Fig. 5.7). The Heavy Rare Earth Elements (HREEs) are mildly enriched on a Primitive Mantle-



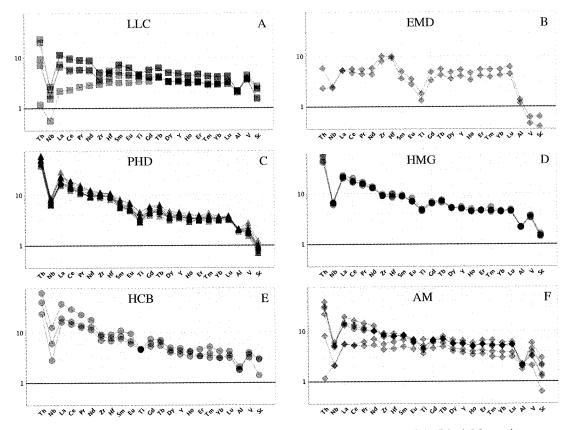


Figure 5.6 - Primitive mantle normalized plots of individual intrusive phases of the Black Mountain Southeast Intrusive Suite. Normalizing values from Sun and McDonough (1989).

Distinct HFSE anomalies are prominent through most of the sample suite (Fig. 5.6) and tend to vary systematically with increasing SiO₂ content, with negative Hf anomaly intensity decreasing, negative Zr and Hf anomalies decreasing and transitioning to positive anomalies, and negative Ti anomalies increasing in intensity. However, the LLC, EMD and AM intrusive rocks again do not follow this trend. Within these three intrusive phases, the intensity of the negative Nb anomaly broadly decreases with increasing SiO₂, and weakly negative Zr and Hf anomalies transition to weakly positive anomalies with increasing silica (Fig. 5.8a-c). EMD rocks exhibit a uniquely strong positive Zr and Hf anomaly with Zr/Zr* values ranging 1.88-2.01 and Hf/Hf* of 1.85-2.33. Negative Ti anomalies increase with higher SiO₂ (Fig. 5.8d), with the exception of some Liw-Liw Creek and AM samples that do not display a Ti anomaly (Ti/Ti* ~1).

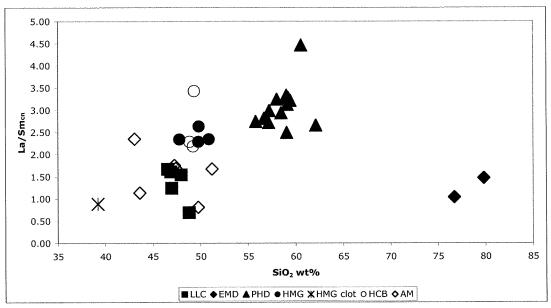


Figure 5.7 - Chondrite-normalized La/Sm_{cn} versus silica oxide for the Black Mountain Southeast Intrusive Suite.

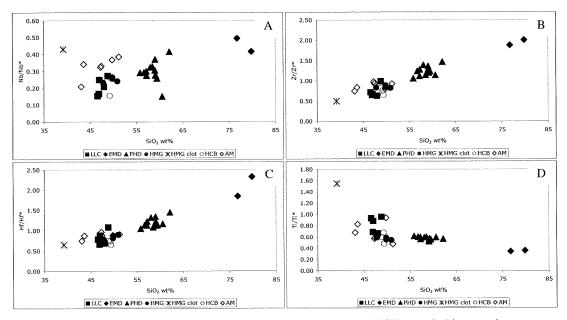


Figure 5.8 - The degree of anomaly for high field strength elements (HFSE) on primitive mantle normalized diagrams (Fig. 5.6) versus silica oxide content. (A) Nb, (B) Zr, (C) Hf, (D) Ti. The Y-axis values are calculated by comparing the logarithmic ratios of elements surrounding each HFSE such that no positive or negative anomaly is equivalent to a value of 1 (e.g., Nb/Nb*=1 means that there is no anomaly). A negative anomaly is indicated by a value of less than 1; a positive anomaly is indicated by a value greater than 1.

Transition elements commonly enriched in mafic magmas show a broad correlation with silica content within the Black Mountain Southeast Intrusive Suite. In particular, V concentrations demonstrate a near-linear negative correlation with SiO₂ (Fig. 5.9d), with maximum values of approximately 500 ppm in the mafic rocks (SiO₂ < 50 wt%) and minimum values below 50 ppm in the most felsic sample (SiO₂ ~ 80 wt%). Cr and Pt behave similarly to V, though the correlation with SiO₂ is not as clear (Fig. 5.9e and f).

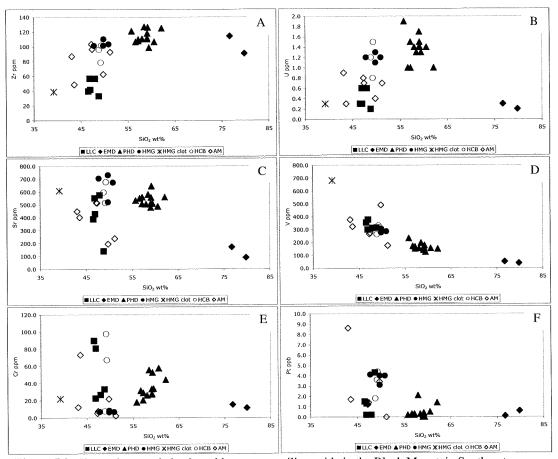


Figure 5.9 - Trace elements behavior with respect to silica oxide in the Black Mountain Southeast Intrusive Suite. (A) Zr vs. SiO_2 , (B) U vs. SiO_2 , (C) Sr vs. SiO_2 , (D) V vs. SiO_2 , (E) Cr vs. SiO_2 , (F) Pt vs. SiO_2 .

5.3.3 Geochemistry of Intrusive Phases

Liw-Liw Creek hornblende megacrystic basalt [LLC]

The hornblende-phyric and megacrystic mafic dikes sampled in Liw-Liw Creek plot as calc-alkaline basalts, confirming the lithological observations discussed in Chapter 3

(Figs. 5.2; 5.3). The LLC dikes represent a mafic end-member for BMSIS sample suite (47-51 wt% SiO₂). High MgO (7.5-8.2 wt%) coupled with low P_2O_5 (0.05-0.13 wt%; Appendix 2.1; Fig. 5.5b) implies a relatively primitive source for the rocks, consistent with the observations of Hollings (2006) and Hollings et al. (in press) for other hornblende-phyric Pliocene dikes from Liw-Liw Creek.

The LLC dikes contain relatively low concentrations of HFSEs and LILEs, with Hf, Zr, U, Th, Sr and Ba values as low or lower than all other intrusive phases present with respect to SiO₂ (Appendix 2.1; Fig. 5.9). For example, Zr contents for the Liw-Liw Creek dikes ranges from 31-42 ppm while the remainder of the BMSIS ranges from 49-127 ppm (Appendix 2.1; Fig. 5.9a). Similarly, Sr concentrations are 136-428 ppm compared to the 195-731 ppm for the remainder of the Black Mountain Southeast Intrusive Suite (Fig. 5.9c). Plots of SiO₂ versus transition elements commonly enriched in mafic magmas (platinum group elements, V and Cr) show some of the highest levels observed for the Black Mountain Southeast rocks (Appendix 2.1). In particular, V, Cr and Pt within the Liw-Liw Creek dikes are clearly elevated with respect to the other intrusive phases (Fig. 5.9d-f). For example, the Liw-Liw Creek intrusives have a V content range of 265-490 ppm while the remaining intrusive phases range 39-376 ppm (Fig. 5.9d).

LREE fractionation is minimal for the Liw-Liw Creek dikes, with La/Sm_{cn} ranging from 0.7-1.7, demonstrated by a relatively flat LREE slope on primitive mantlenormalized spider diagram (Figs. 5.6a and 5.7). Also, a negative Nb anomaly is prominent within the Liw-Liw Creek dikes (Nb/Nb* < 0.32), though other HFSEs (Zr, Hf and Ti) display weak to no negative anomalies (Fig. 5.8b-d).

Early mineralization quartz diorite [EMD]

The EMD contains abundant quartz-rich stock-work veining, is only found at the center of the Black Mountain Southeast ore body and is the host to mineralization. With SiO_2 approaching up to 80 wt%, these samples represent the most felsic end member of the BMSIS. However, it is important to note that the rock type and affinity classification scheme presented in this thesis is of limited value for this intrusive phase (Figs. 5.2; 5.3). The intensity of the quartz stock-work has destroyed the primary mineral assemblage and

textures. As a result, the whole rock geochemistry reflects the elevated silica content and subsequent dilution of all other major elements. Additionally, varying intensity of the quartz stock-work across the outcrops of EMD (Chapter 3) controls the relative silica enrichment and major and trace element depletion. The major element composition of the EMD as plotted in Figure 5.5 likely reflects the effect of silicification, rather than the original composition of the intrusive phase. As noted in Chapter 3, the quartz vein stockwork is truncated by all other intrusive phases within the BMSIS. However, despite the classification complications caused by alteration, the EMD can be considered the first compositional departure from the LLC.

Trace element concentrations within the EMD vary considerably relative to the rest of the Black Mountain Southeast Intrusive Suite. HFSE concentrations tend to be low, with Th, Nb, U and Ta exhibiting ranges that are equal to or below those of the other intrusive phases (Appendix 2.1). For example, Th contents range from 0.2-0.5 ppm, broadly similar to those of the Liw-Liw Creek mafic dikes (0.1-0.8 ppm; Appendix 2.1). However, Hf and Zr values are elevated when compared with the other intrusive phases; Hf values range from 2.9-3.1 ppm and Zr from 91-114 ppm (Appendix 2.1). Figure 5.9a illustrates this relationship along with the rest of the Black Mountain Southeast Intrusive Suite, highlighting the relative Zr enrichment in the EMD samples. LILE concentrations mirror those of the Liw-Liw Creek mafic dikes. Plots of SiO₂ wt% versus Sr (Fig. 5.9c) highlight the depleted LILE content relative to the remainder of the BMSIS. The concentrations of compatible elements V, Cr and Pt are low within the EMD; V concentrations are 39-52 ppm, Cr 11-15 ppm and Pt 0.1-0.6 ppb (Appendix 2.1). This marks a dramatic departure from the high concentrations of the Liw-Liw Creek dikes.

LREE fractionation is minimal for the EMD samples, with little change from the preceding Liw-Liw Creek dikes. The two samples for this intrusive phase record La/Sm_{cn} values of ~1.0 and 1.5 (Fig. 5.7), and display a flat LREE slope in Figure 5.6b. However, the HFSE values differ from the Liw-Liw Creek mafic dikes and distinguish the EMD within the broader Black Mountain Southeast Intrusive Suite. The negative Nb anomaly for EMD is the weakest of all the documented intrusive phases, with Nb/Nb* values between 0.40 and 0.50 (Fig. 5.8a). Zr and Hf display positive anomalies (a unique feature of the EMD) with Zr/Zr* and Hf/Hf* values of 1.9-2.0 and 1.9-2.3, respectively

(Fig. 5.8b and c). Low Ti concentrations are illustrated by the strongest negative Ti anomaly of the Black Mountain Southeast rocks (Fig. 5.8d).

Plagioclase- and variably hornblende-phyric diorite [PHD]

The PHD samples plot as calc-alkaline basaltic andesites to andesites on Figures 5.2 and 5.3, in agreement with their mineralogy-based dioritic designation (Chapter 3). SiO_2 contents range from 55-62 wt% implying a more intermediate composition than the preceding high-silica EMD (Appendix 2.1). Virtually all major elements are enriched in the PHD (Fig. 5.5). For example, MgO ranges from 2.5-5.6 wt%, as compared to 0.96-1.19 wt% in the EMD (Fig. 5.5b).

The PHD is geochemically distinct from the preceding intrusive phase. Trace element changes mirror the aforementioned major element changes, and suggest a significant increase in HFSE, LILE and mafic indicator elements from the preceding intrusive phase. Hf, Zr, U and Th concentrations in the PHD are among the highest for the entire Black Mountain Southeast Intrusive Suite (Appendix 2.1; Fig. 5.9). LILEs behave similarly to the HFSEs, illustrated by high Sr in Figure 5.9c. However, unlike the HFSEs the relative LILE enrichment does not represent the maximum for the BMSIS. Mafic indicator elements increase from the EMD to the PHD, highlighted by the jump in V, Cr and Pt content in Figure 5.9d-f. For example, V content in the EMD (ranging from 39-52 ppm) increases to 127-232 ppm within the PHD.

LREE are enriched and fractionated within the PHD with respect to the preceding intrusive phases, with La/Sm_{cn} ranging from 2.5-4.5 (Fig. 5.7; Fig. 5.6c). As well, a negative Nb anomaly is prominent within the Liw-Liw Creek dikes (Nb/Nb* < 0.32), though other HFSEs (Zr, Hf and Ti) display small to zero negative anomalies (Fig. 5.8b-d).

Hornblende megacrystic and "clotted" gabbro [HMG]

The HMG dikes of the Black Mountain Southeast Intrusive Suite plot as calc-alkaline to shoshonitic basalts and trachybasalts on Figures 5.2 and 5.3, consistent with their compositional designation in Chapter 3. Relative to the preceding PHD intrusive phase,

SiO₂ wt % (48-51%) is lower than the PHD, whereas MgO, Al_2O_3 and Na_2O values are roughly equivalent between the two (Appendix 2.1; Fig. 5.5).

The HMG samples are characterized by an increase in some mafic indicator elements and a slight increase in LILE relative to the preceding PHD. HFSE concentrations are somewhat lower than the PHD rocks, demonstrated by both a drop in maximum values and a narrower range (e.g., Zr 101-110 ppm; Fig. 5.9a). This decrease is also apparent for U (Fig. 5.9b). LILE concentrations increase slightly (e.g., Sr; Fig. 5.9c) or remain the same as the PHD (e.g., Ba; Appendix 2.1). The mafic indicator elements V and Pt are elevated within the HMG; V content rises from 127-232 ppm in the preceding PHD, to 227-307 ppm (Appendix 2.1; Fig. 5.9d and f). However, Cr contents drop considerably between the PHD and the HMG from a range of 18-125 ppm to 6.5-8.5 ppm, respectively (Appendix 2.1; Fig. 5.9e).

The HMG is less LREE enriched than the preceding PHD, falling to a lower (but still enriched) range of La/Sm_{cn} values between 2.3 and 2.6 (Figs. 5.6d, 5.7). As well, the negative Nb anomaly noted for the preceding intrusive phase is stronger for the HMG samples, with Nb/Nb* values between 0.23-0.27 (Fig. 5.8a). Zr and Hf anomalies are absent or slightly negative (Zr/Zr* of 0.83-0.89; Hf/Hf* of 0.78-0.90), marking a reduction in Zr and Hf from the PHD (Fig. 5.8b and c). A prominent negative Ti anomaly is present and is similar to the PHD (Ti/Ti* of 0.55-0.90; Fig. 5.8d).

Hornblende "clotted" basalt [HCB]

The hornblende-phyric and clotted basaltic rocks of the HCB plot as calc-alkaline basalts on Figures 5.2 and 5.3, in agreement with their mineralogical designation in Chapter 3. The HCB samples are more mafic than the preceding HMG (SiO₂ 46.89-49.21 wt%; Appendix 2.1). The total alkali content is lower than the HMG samples (Na₂O+K₂O 2.9-4.2 wt%; Appendix 2.1; Fig. 5.3), and MgO increased to between 2.2-9.4 wt% from the HMG (Appendix 2.1; Fig. 5.5b).

The HCB samples are characterized by an overall drop in HFSE and LILE content relative to the preceding intrusive phase, while mafic indicator elements are more variable. The range in HFSE values drops slightly in HCB, continuing the trend noted for the PHD and the HMG intrusive phases (Appendix 2.1). LILE values are also lower

(Appendix 2.1). Mafic indicator elements vary considerably, with Cr increasing (8-98 ppm; Fig. 5.9e), V remaining equivalent (263-331 ppm; Fig. 5.9d), and Pt decreasing (1.8-4.4 ppb; Fig. 5.9f) with respect to the preceding intrusive phase.

Enrichment of LREE in the HCB is similar to that of the preceding phase, indicated by La/Sm_{cn} values between 2.2-3.4 (Figs. 5.6e; 5.7). HFSE anomalies are similar in intensity to those of the HMG, with a strongly negative Nb anomaly (Nb/Nb* of 0.15-0.27; Fig. 5.8a), a moderate negative Ti anomaly (Ti/Ti* of 0.48-0.68; Fig. 5.8d), and weak negative Zr and Hf anomalies (Zr/Zr* of 0.65 – 0.82; Hf/Hf* of 0.65 – 0.75; Fig. 5.8b and c).

Aphanitic to plagioclase microphenocrystic mafics dikes [AM]

The geochemical composition of the plagioclase microphenocrystic and aphanitic mafic dikes mapped in the Black Mountain Southeast Intrusive Suite vary considerably, ranging from calc-alkaline picrobasalt through calc-alkaline and high K calc-alkaline basalts, to borderline shoshonitic basaltic trachyandesite and tephrite/basanite (Figs. 5.2, 5.3). Due to the spread in major element concentrations in the AM rocks, there is considerable overlap with the Liw-Liw Creek mafic dikes and the HMG and HCB intrusive phases (Fig. 5.5a-f).

Trace element behavior is broadly consistent with that of the Liw-Liw Creek mafic dikes, with the exception of Zr and Hf values that overlap with HCB (Fig. 5.9; Appendix 2.1). Generally, LILE and mafic indicator elements have the same range as the Liw-Liw Creek dikes, with lower LILE values and high mafic indicator element concentrations relative to the majority of the BMSIS (Fig. 5.9c-f).

The AM samples are less LREE enriched than the preceding intrusive phases (La/Sm_{cn} 0.81-1.75; Fig. 5.6f), with primitive mantle-normalized spider plots broadly resembling those of the Liw-Liw Creek dikes (Fig. 5.6a). As well, negative HFSE anomalies are similar to the Liw-Liw Creek samples, with Zr, Hf and Ti all exhibiting moderate-to-weak negative anomalies (Fig. 5.8b-d).

5.4 Isotope Geochemistry

Sixteen samples from the Black Mountain Southeast area were analyzed for their Rb-Sr and Sm-Nd isotopic character at Carleton University, Ottowa, Ontario. Methodology for this work can be found in Appendix 1.4. The sample suite includes representative samples of all intrusive phases identified in the field (Chapter 3): two samples of the Liw-Liw Creek mafic dikes, one sample of EMD, five samples of PHD, two samples of HMG, one sample of HCB, three samples of AM, one sample of a hornblende clot from the HMG, and one sample of a hornblende-plagioclase clot from HCB. A compilation of the new data and previously reported radiogenic isotope data sets for Baguio's Pliocene intrusives is presented in Table 5.1. Hollings (2006) reported data for 11 samples of Miocene and Pliocene intrusive rocks, three of which are located within the greater Black Mountain Intrusive Complex and are incorporated herein: two are Liw-Liw Creek mafic dikes, and one is a Mexico diorite. A compilation of radiogenic isotope data for Miocene and Pliocene rocks by Polve et al. (2007) contains four samples of Pliocene Baguio district intrusives: one sample of Itogon dacite, two samples of Agoo Basalt (Sajona, 1995) and one sample of diorite collected from Kennon Road (Margoum, 2002).

The Black Mountain Southeast rocks lie along the mantle array of Zindler and Hart (2006), with a few samples of EMD and HMG deviating towards higher ⁸⁷Sr/⁸⁶Sr and/or higher ¹⁴³Nd/¹⁴⁴Nd values (Fig. 5.10). The ⁸⁷Sr/⁸⁶Sr range for the new Black Mountain Southeast data set is 0.70362-0.70423 (Table 5.1), and is within the range reported for the Philippines by McDermott and Hawkesworth (1991) of 0.70356-0.70476. However, it exceeds the range reported by Hollings (2006) of 0.70366-0.70388 and is higher than the reported range for Pacific MORB (0.70240-0.70256; Saunders et al., 1988). The ¹⁴³Nd/¹⁴⁴Nd range for the new data is 0.51290-0.51305 (Table 5.1), overlapping and exceeding the range of 0.51287-0.51298 reported by Hollings (2006), and falling approximately within the range 0.5130-0.5133 defined for Pacific MORB (Saunders et al., 1988).

Sample	Locality	Relative Age	Assigned Age (Ma)	Intrusive Phase Association	¹⁴³ Nd/ ¹⁴⁴ Nd Initial	⁸⁷ Sr/ ⁸⁶ Sr Initial	Eps Nd Present	Eps Sr Present	Eps Nd (CHUR) t	Source
354506A	BMP SE	Pliocene	3.14	diorite	0.51296	0.70369	6.36	-11.31	6.39	Hollings (2006)
354553A	Mexico	Pliocene	3.14	Mexico Diorite	0.51295	0.70410	6.14	-5.56	6.17	Hollings (2006)
BA08GS003	BMP SE	Pliocene	2.79	AM	0.51300	0.70384	7.12	-9.41	7.13	This study
BA08GS015	BMP SE	Pliocene	2.79	AM	0.51296	0.70403	6.33	-6.14	6.34	This study
BA08GS022	BMP SE	Pliocene	2.81	AM	0.51298	0.70379	6.80	-9.85	6.82	This study
BA08GS001	BMP SE	Pliocene	3.10	EMD	0.51305	0.70416	8.09	-4.13	8.10	This study
BA08GS047	Liw-Liw	Pliocene	2.83	HCB	0.51297	0.70372	6.49	-11.10	6.51	This study
BA08GS047c	Liw-Liw	Pliocene	2.83	HCB clot	0.51295	0.70367	6.23	-11.66	6.23	This study
BA08GS004	BMP SE	Pliocene	2.86	HMG	0.51297	0.70376	6.57	-10.43	6.59	This study
BA08GS011	BMP SE	Pliocene	2.86	HMG	0.51296	0.70423	6.36	-3.68	6.38	This study
BA08GS009	BMP SE	Pliocene	2.81	HMG clot	0.51296	0.70383	6.40	-9.55	6.40	This study
BA08GS005	BMP SE	Pliocene	2.90	PHD	0.51294	0.70374	5.93	-10.74	5.95	This study
BA08GS006	BMP SE	Pliocene	2.90	PHD	0.51296	0.70370	6.26	-11.32	6.28	This study
BA08GS013	BMP SE	Pliocene	2.91	PHD	0.51296	0.70362	6.34	-12.43	6.36	This study
BA08GS019	BMP SE	Pliocene	2.90	PHD	0.51296	0.70369	6.39	-11.36	6.41	This study
BA08GS040	BMP SE	Pliocene	2.87	PHD	0.51296	0.70380	6.38	-9.77	6.40	This study
353229A	Liw-Liw	Pliocene	4.00	LLC	0.51294	0.70364	6.03	-12.11	6.05	Hollings (2006)
354194A	Liw-Liw	Pliocene	4.50	LLC	0.51296	0.70358	6.34	-13.06	6.34	Hollings (2006)
BA08GS035	Liw-Liw	Pliocene	4.00	LLC	0.51290	0.70391	5.22	-8.41	5.23	This study
BA08GS057	Liw-Liw	Pliocene	4.73	LLC	0.51293	0.70374	5.81	-10.63	5.82	This study
353249	Tuba	Pliocene	3.66	basalt	0.51298	0.70377	6.81	-10.35	6.84	Hollings (2006)
PH01-08	Kennon Rd Diorite	Pliocene	1.70	diorite	0.51294	0.70402				Margoum (2002)
PH00-221	Itogon Dacite	Pliocene	0.97	dacite	0.51294	0.703852				Polve et al. (2007)
A38	Agoo	Pliocene	2.82	basalt	0.51295	0.703788				Sajona (1995)
A47	Agoo	Pliocene	2.89	basalt	0.51294	0.703774				Sajona (1995)

Table 5.1 - Nd and Sr isotopic data for Pliocene intrusive rocks of the Baguio mineral district compiledfrom Sajona (1995), Margoum (2002), Hollings (2006), Polve et al. (2007) and this study.

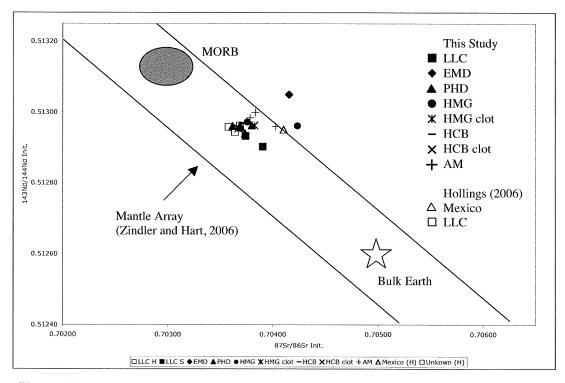


Figure 5.10 - Pliocene Nd and Sr isotopic data compiled from Hollings (2006) and this study. Mid ocean ridge basalt and bulk earth compositions shown for reference within the mantle array of Zindler and Hart (2006).

5.5 Discussion

Previous geochemical studies of the Baguio district have for the most part limited their resolution to the district scale. The geochemical variability of the successive magmatic centers documented in these studies has been used to observe large-scale shifts in tectonics and magmatism (e.g., Waters and Gonzales, 2005; Waters et al., 2005; Hollings, 2006; Hollings et al., in press). However, there has been little effort to discern temporal variations in geochemistry within individual deposits. The Black Mountain Southeast's unique setting with respect to the Baguio district's Pliocene magmatism and the recognition of a definitive temporal progression of intrusive rocks within the Black Mountain Southeast makes it possible to investigate the geochemical evolution of this porphyry system and by analogy, the Baguio mineral district as a whole.

5.5.1 The Black Mountain Porphyry Southeast System within the Context of the Baguio mineral district

Previous petrological studies of the Baguio mineral district (Defant et al., 1989; Yumul et al., 1995; Sajona et al., 1999; Waters and Gonzales, 2005; Hollings, 2006; Polve et al., 2007; Hollings et al., in press) have established an informal geochemical context for the evolution of Pliocene magma generation. This is marked by a cessation of voluminous magmatism between 17 Ma and 5 Ma that has effectively subdivided the igneous members of the Baguio district into a Miocene group and a Pliocene group. However, some authors (e.g., Polve et al., 2007) have noted volcanic activity during the Middle-Late Miocene (e.g., the ~8 Ma Monglo Adakite). Whole rock geochemical data and radiogenic isotope data for the Baguio mineral district's Pliocene intrusive centers (from Hollings, 2006 and Hollings et al., in press; Appendix 2.2) is used to supplement geochemical data from the Black Mountain Southeast.

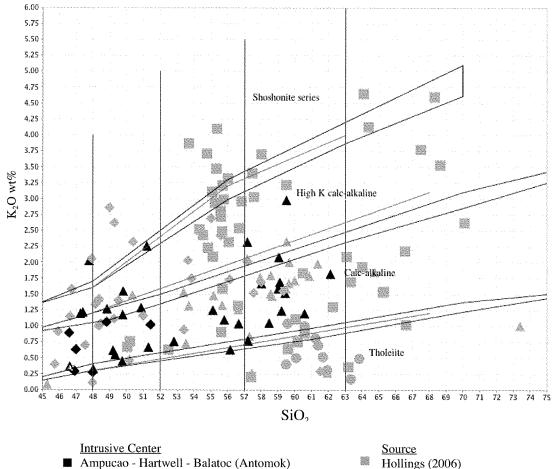
Hollings (2006) and Hollings et al. (in press) noted that the Pliocene intrusive rocks record an increasingly evolved geochemical character over time, marked by a gradual increase in La/Sm_{cn} values with SiO₂ content, a decrease in mafic-associated elements (e.g., MgO and V), and an increase in ⁸⁷Sr/⁸⁶Sr (accompanied by initially high radiogenic Nd). They proposed that the early Pliocene mafic dike swarms (the Mafic Dike Complex and the Liw-Liw Creek dikes) represented a primitive, mantle-derived

parental magma that was directly related to slab melting associated with the subduction of the Scarborough Ridge beneath northern Luzon. Upon generation of this melt, Hollings (2006) further proposed that multiple mechanisms (pooling and fractional crystallization within the crust, crustal contamination and interaction with adakitic and slab sediment-derived melts) would have lead to the evolution of the fertile calc-alkaline intermediate magmatic suites associated with mineralization. By establishing the temporal and geochemical evolution of the Black Mountain Southeast Intrusive Suite within the context of the Baguio mineral district's evolving Pliocene magmatism, the geochemical data set presented in this thesis can be used to examine a more detailed interval of the early evolution of Pliocene magmatism from primitive mafic towards intermediate/felsic.

The Black Mountain Southeast Intrusive Suite (and the rest of the BMIC) represents the first voluminous intermediate magmatic event of the Pliocene within the Baguio mineral district, and is preceded by the primitive Liw-Liw Creek dikes and Mafic Dike Complex (Chapter 2). With respect to rock type and affinity, Defant et al. (1989), Hollings (2006), Polve et al., (2007) and Hollings et al. (in press) noted that the Baguio mineral district's Pliocene intrusive rocks have low- to medium-K calc-alkaline compositions. In this context, the low- to medium K calc-alkaline rocks of the BMSIS are consistent with the majority of the Baguio district (Figs. 5.11 and 5.12). Consistent with the observations of increasingly felsic magmatism during the Pliocene, the Black Mountain Southeast rocks are more mafic than the younger intrusive centers (e.g., the Santo Tomas II – Clifton – Bumolo Complex and the Ampucao – Hartwell - Balatoc Complex; Balce, 1979; Hollings and Cooke, 2005; Waters and Gonzales, 2005; Hollings, 2006; Waters et al., in press). This is clearly illustrated by lower bulk SiO₂ and higher MgO and V contents in the BMIC, despite some overlap with the younger intrusive centers (Figure 5.13a and b).

The major and trace element characteristics of the Black Mountain Southeast Intrusive Suite are broadly consistent with a supra-subduction zone setting and a sub-arc mantle magmatic source, as previously noted for the Baguio district's Miocene and Pliocene intrusives (Yumul et al., 1995; Waters and Gonzales, 2005; Hollings, 2006; Hollings et al., in press). Primitive-mantle normalized negative Nb, Zr, Hf and Ti

Figure 5.11 - Affinity classification for the Pliocene intrusive centers of the greater Baguio mineral district (after Peccerino and Taylor, 1976). Data displayed is a compilation of that reported by Hollings (2006) and Hollings (in press) and this study. The whole rock geochemical data reported by Hollings (2006; in press) can be found in Appendix 2.2. Whole rock data from this study can be found in Appendix 2.1.



- Santo Tomas II Clifton Bumolo •
- **Black Mountain Intrusive Complex** ٨
- Mafic Dike Liw-Liw Creek Camp 4 ٠

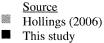
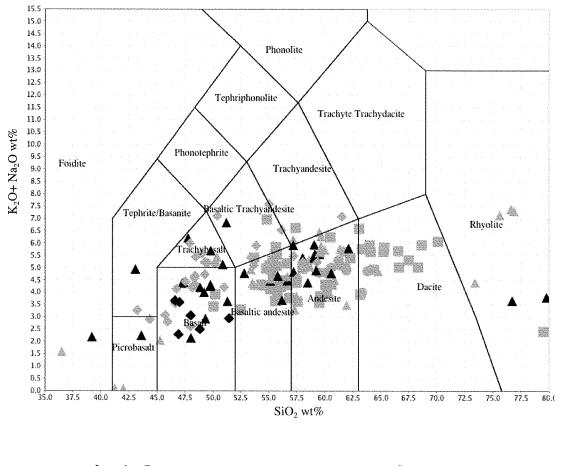


Figure 5.12 - Total alkali-silica classification for the Pliocene intrusive centers of the greater Baguio mineral district (after Robinson, 1993). Data displayed is a compilation of that reported by Hollings (2006) and Hollings (in press) and this study. The whole rock geochemical data reported by Hollings (2006; in press) can be found in Appendix 2.2. Whole rock data from this study can be found in Appendix 2.1.



Intrusive Center

- Ampucao Hartwell Balatoc (Antomok)
- Santo Tomas II Clifton Bumolo
- ▲ Black Mountain Intrusive Complex
- Mafic Dike Liw-Liw Creek Camp 4

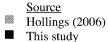
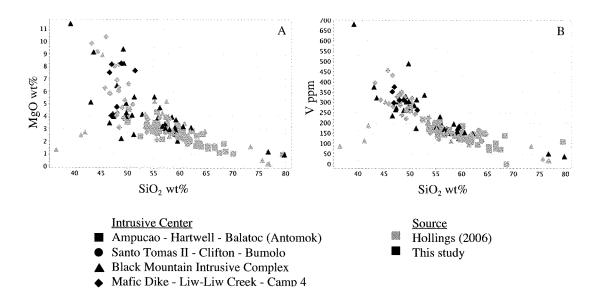


Figure 5.13 - (A) MgO vs. silica oxide, and (B) V vs. silica oxide for the Pliocene intrusive centers of the Baguio mineral district. Data displayed is a compilation of that reported by Hollings (2006) and Hollings (in press) and this study. The whole rock geochemical data reported by Hollings (2006; in press) can be found in Appendix 2.2. Whole rock data from this study can be found in Appendix 2.1.



anomalies (Figs. 5.6 and 5.8a-d) and LREE enrichment (Figs. 5.6 and 5.7) in the Black Mountain Southeast rocks are characteristic of a sub-arc mantle source (Kay and Mpodozis, 2002; Hollings, 2006) and have been previously recognized throughout the Baguio district (Yumul et al., 1995: Sajona et al., 1999; Waters and Gonzales, 2005: Hollings, 2006; Hollings et al., in press). Relatively flat, unfractionated primitive mantlenormalized HREE patterns suggest magma derivation from a source above the garnet stability field (Fig. 5.6). This is consistent with the observations of Hollings (2006) and Hollings et al. (in press) for Pliocene intrusive centers throughout the Baguio district, and with local crustal thickness estimates of ~27.5 \pm 1.5 km (Dimalanta and Yumul, 2003).

The Liw-Liw Creek dikes analyzed in this study broadly conform to the model proposed by Hollings (2006) in that they appear geochemically primitive and plot as low-K calc-alkaline basalts (Figs. 5.2, 5.3 and 5.4) with minimal LREE enrichment (La/Sm_{cn} < 1.75; Fig. 5.7), and weak negative HFSE anomalies (Fig. 5.8a-d). The dikes are geochemically similar to the more mafic phases of the remainder of the Black Mountain Southeast Intrusive Suite (e.g., samples of the AM intrusive phase). Concentrations of MgO, V and Pt overlap with the more mafic intrusive phases of the BMSIS (AM, and to a lesser extent HMG and HCB; Fig. 5.9). These observations, in conjunction with broadly similar PM-normalized spider diagrams (Fig. 5.6a and f) imply a similar source for the primitive Liw-Liw Creek dikes and the rest of the Black Mountain Southeast Intrusive Suite, and support Hollings (2006) and Hollings et al. (in press) suggestion that the BMIC may be an evolutionary product of the Liw-Liw Creek dike magmas.

Nd and Sr radiogenic isotope ranges for the Black Mountain Southeast Intrusive Suite are broadly consistent with the temporal geochemical model highlighted above, but suggest the involvement of additional magma sources. The Liw-Liw Creek mafic dikes exhibit the lowest overall ⁸⁷Sr/⁸⁶Sr values, concurrent with their proposed uncontaminated, mantle-derived origins (Hollings, 2006; Fig. 5.10). However, the ¹⁴³Nd/¹⁴⁴Nd values of the Liw-Liw Creek dikes plot in the middle- to lower part of the field defined by the compiled Baguio district's Pliocene data, and are lower than the ¹⁴³Nd/¹⁴⁴Nd range of the younger Black Mountain Southeast intrusive phases (Fig. 5.10). Isotope data from this study combined with the supplementary data (Sajona, 1995; Margoum, 2002; Hollings, 2006; Polve et al., 2007; Table 5.1), displays a broad decrease in maximum ¹⁴³Nd/¹⁴⁴Nd during Pliocene magmatism, but a spike to higher values in the Black Mountain Southeast rocks (particularly for the emplacement of EMD; Fig. 5.14a). If the Liw-Liw Creek and Mafic Complex dikes represent a parental magma source, then the presence of elevated radiogenic Nd in the Black Mountain Southeast rocks is suggestive of the involvement of another primitive magma. Similarly, a spike in ⁸⁷Sr/⁸⁶Sr within the EMD and HMG (Fig. 5.14b) implies an increased role of an evolved contaminant during the emplacement of the Black Mountain Southeast Intrusive Suite. A similar divergence of isotopic data for the Baguio district's Miocene rocks was observed by Hollings (2006) and was taken to indicate decoupling of the two isotopic systems. In a temporal sense, the isotopic divergence noted by Hollings (2006) is concurrent with the transition from generation of the Liw-Liw Creek and Mafic Dike complex magmas to the generation of the Black Mountain Southeast Intrusive Suite magmas, and may therefore be explored further by examining the geochemical and isotopic data collected for this study through the high-resolution timing relationships within the BMSIS (Chapters 3 and 4).

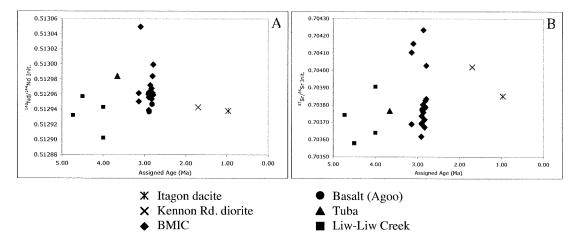


Figure 5.14 - (A) ¹⁴³Nd/¹⁴⁴Nd and (B) ⁸⁷Sr/⁸⁶Sr isotopic trends during the Pliocene. Compiled from Sajona (1995), Margoum (2002), Hollings (2006), Polve et al. (2007) and this study (Table 5.1).

5.5.2 Geochemical Evolution of the Black Mountain Porphyry Southeast System

The rocks of the Black Mountain Southeast broadly reflect a coherent magma suite, undergoing continual fractional crystallization of plagioclase, hornblende and a Fe-Ti oxide phase (Fig. 5.5). This is indicated by the compatible behavior of Fe₂O₃ and TiO₂ (and to a lesser extent CaO and MgO; Fig. 5.5a-d), and the recognition of plagioclase and hornblende as the dominant phenocrystic phases within the Black Mountain Southeast Intrusive Suite (Chapter 3). The inflections noted for Al₂O₃ and (to a lesser extent) Na₂O correspond with an SiO₂ content of ~52.5 wt% (Fig. 5.5e and f), and suggest contemporaneous onset of fractional crystallization of apatite and possibly alkali feldspar (though confirmation of this is hindered by the scatter of K₂O and Na₂O data through alteration-driven remobilization; Fig. 5.1a and c). Trace elements mirror this trend with highly compatible elements (e.g., V; Fig. 5.9d) decreasing with increasing SiO₂, most HFSE (aside from Ti which is likely partitioned into ilmenite) showing a positive correlation with increasing SiO₂ (Fig. 5.9a and b), and La/Sm_{cn} values demonstrating a broadly positive correlation with SiO₂ (Fig. 5.7).

Similar observations were made by Hollings (2006) and Hollings et al. (in press), wherein compatible trends of Fe_2O_3 , MgO, TiO₂, P_2O_5 and CaO relative to SiO₂ were attributed to fractional crystallization of plagioclase, hornblende, apatite and a Fe-Ti oxide component within the Baguio district's Pliocene intrusive rocks. Additionally, a

positive correlation between La/Sm_{cn} and SiO_2 was interpreted to support the model of crustal ponding and fractional crystallization of the magmas. In line with Hollings (2006) and Hollings et al. (in press), the documentation of these major and trace element trends at Black Mountain Southeast lend credence to the possibility of intra-crustal magma pooling and fractional crystallization having played a major role in the production of the Black Mountain Southeast magmas. However, further examination of the whole rock geochemistry and isotope geochemistry data sets in the context of an intrusive chronology suggests a more complex geodynamic history for the BMSIS magmas.

The documentation of a distinct progression of intrusive phases at the Black Mountain Southeast calls into question some of the above implications for major and trace element concentrations versus SiO₂ (Chapter 3; Figs. 5.5 and 5.9). These Harker diagrams utilize SiO₂ wt% as an "index for fractionation". The trends derived from them assume a temporal geochemical progression from low silica to high silica rocks, in line with fractional crystallization of magma within a closed system. However, the order of magma emplacement at the Black Mountain Southeast (Chapters 3 and 4) indicates otherwise: the emplacement of the Liw-Liw Creek dikes, followed by the EMD through AM intrusive phases documents an initially mafic magma abruptly giving way to a felsic magma, and then gradually returning to a mafic component geochemically similar to the Liw-Liw Creek Dikes (Appendix 5.1). This magmatic sequence is confirmed by the reported U-Pb and Ar-Ar dates (Chapter 4), which define mafic magmatism as occurring both prior to and post felsic/intermediate magmatism (and associated mineralization) within the greater Black Mountain Intrusive Complex.

5.5.3 Isotopic Evolution of the Black Mountain Porphyry Southeast System

Data presented in this study indicates a temporal variation in the isotopic character of the Black Mountain Southeast Intrusive Suite. Given the previously defined progression of intrusive phases (Chapter 3 and 4), the Black Mountain Southeast rocks broadly increase in radiogenic character over time, marked by distinct radiogenic "spikes" coincident with the EMD. ¹⁴³Nd/¹⁴⁴Nd values show a strong negative correlation with age in Figure 5.15a, increasing with each successive intrusive phase. However, a prominent spike in ¹⁴³Nd/¹⁴⁴Nd occurs for the single sample of EMD, denoting the maximum value for the

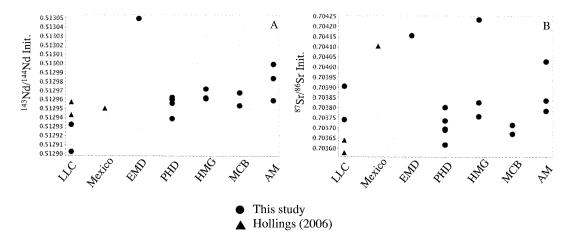


Figure 5.15 - (A) 143 Nd/ 144 Nd and (B) 87 Sr/ 86 Sr variations over time within the Black Mountain Intrusive Complex.

entire intrusive suite across all data sets (Table 5.1). Similar to the observation of increasing radiogenic Nd for the Miocene-Pliocene intrusive suite over time (Hollings, 2006), this suggests the involvement of a secondary mafic source with a more primitive isotopic character than the Liw-Liw Creek mafic magmas.

A temporal trend for ⁸⁷Sr/⁸⁶Sr is not as obvious (Figure 5.15b). However, apart from a few positive spikes, a broadly positive trend is apparent. Relative to the rest of Black Mountain Southeast Intrusive Suite, the Liw-Liw Creek dikes reflect low to moderate radiogenic Sr with a range of 0.70359 – 0.70391. With the emplacement of the Mexico diorite (Hollings, 2006) and EMD (⁸⁷Sr/⁸⁶Sr of 0.70411 and 0.70416, respectively; Table 5.1), we see a spike in ⁸⁷Sr/⁸⁶Sr values, followed by an abrupt decrease back to the Liw-Liw Creek range with the PHD (0.70361-0.7038; Table 5.1). The HMG marks a second positive spike of ⁸⁷Sr/⁸⁶Sr, with a peak value of 0.70423 (the highest ⁸⁷Sr/⁸⁶Sr value across all data sets). ⁸⁷Sr/⁸⁶Sr values then drop again with HCB, and rise slightly in the AM rocks. This erratic increase of radiogenic Sr implies sporadic but increasing involvement of an evolved component during the generation of the Black Mountain Southeast Intrusive Suite.

The increasingly radiogenic character of Black Mountain Southeast Intrusive Suite (particularly for Nd) seems to preclude the theory that the Liw-Liw Creek dikes are representative of the sole parental magma for the Baguio district's Pliocene intrusives.

More specifically, the simultaneous spikes (and negative correlations with time) in radiogenic Sr and Nd cannot be produced by a single magmatic source. Instead, the temporally increasing radiogenic Nd and Sr suggest independent generation and involvement of two additional components: a more primitive melt and the sporadic input of an evolved contaminant. However, a multi-component system does not easily explain the coincident Nd and Sr spikes within EMD, as the product of mixing an evolved contaminant (e.g., crustal material) with a primitive component (e.g., depleted mantle) would most likely plot within the mantle array (Zindler and Hart, 1986).

Decoupling of the Sm-Nd and Rb-Sr isotopic systems may explain the isotopic discrepancy in the Black Mountain Southeast Intrusive Suite. This has been noted in the Baguio district's Miocene and Pliocene intrusive rocks (Hollings, 2006) as well as in other volcanic arc environments (e.g., Conceicao et al., 2005). In particular, Conceicao et al. (2005) documented decoupling of Nd and Sr systems within mantle xenoliths from subduction-related Andean magmatism. On an ⁸⁷Sr/⁸⁶Sr vs ¹⁴³Nd/¹⁴⁴Nd diagram, this was manifested as a displacement of the samples to the right/above of the mantle array of Zindler and Hart (1986) indicating either an enrichment of radiogenic Sr for a given ¹⁴³Nd/¹⁴⁴Nd value, or an enrichment of radiogenic Nd for a given ⁸⁷Sr/⁸⁶Sr value. The BMSIS samples show a similar trend (particularly EMD; Fig. 5.10).

Conceicao et al. (2005) cited two possible causative scenarios in which ⁸⁷Sr/⁸⁶Sr values are elevated with minimal modification to ¹⁴³Nd/¹⁴⁴Nd: (a) a chromatographic process occurring during metasomatism of mantle wedge peridotite or (b) mixing of a depleted mantle source and an evolved component. The chromatographic process involves percolation of a melt through peridotite during metasomatism of the mantle wedge, resulting in uneven movement of Sr and Nd due to differing compatibilities of the elements during equilibration along the percolation front (Conceicao et al., 2005 and sources therein). Assuming we start with an isotopically primitive melt (for example, DM), the first scenario elevates radiogenic Sr while maintaining the characteristically high ¹⁴³Nd/¹⁴⁴Nd ratio of the primitive source. This implies input of a single component into the porphyry system, and thus may account for the coincident spike in radiogenic Nd and Sr for EMD, as well as the temporal increase in overall radiogenic character during the Black Mountain Southeast's lifetime. However, elevated ¹⁴³Nd/¹⁴⁴Nd ratios do not

accompany the radiogenic Sr spike in the Mexico and HMG samples. This may illustrate a physical separation of the two isotopic systems, therefore demanding more than one source to explain the elevated ⁸⁷Sr/⁸⁶Sr and ¹⁴³Nd/¹⁴⁴Nd ratios.

The second scenario infers the mixing of a high ¹⁴³Nd/¹⁴⁴Nd primitive component and a high ⁸⁷Sr/⁸⁶Sr evolved component to produce the displacement of some of the Black Mountain Southeast samples up and/or to the right of the mantle array in Figure 5.10. Hollings (2006) and Hollings et al. (in press) proposed that an upper crustal contaminant could provide the elevated ⁸⁷Sr/⁸⁶Sr values observed for the BMIC rocks presumably through assimilation during intra-crustal migration or pooling of the primitive source. In the case of the Black Mountain Southeast rocks, two lines of evidence preclude this scenario: (1) the absence of elevated ⁸⁷Sr/⁸⁶Sr within the Liw-Liw Creek mafic magmas that presumably interacted with the same upper crustal material, and (2) the effects of isotopic contamination by continental crust would be limited due to the dominantly oceanic composition of the northern Luzon crust (Fourcade et al., 1994; Payot et al., 2007). However, White and Patchett (1984), McCulloch and Gamble (1991) and Conceicao et al. (2005) proposed that volcanic-arc basalt (a mixture of mantle- and slabderived melts) could have an elevated Sr/Nd ratio and ⁸⁷Sr/⁸⁶Sr values of 0.704 to 0.705 (similar to what is observed in the Black Mountain Southeast rocks). Interaction between a volcanic-arc basalt and the mantle wedge (containing DM material) could produce a melt with elevated radiogenic Sr, but still primitive ¹⁴³Nd/¹⁴⁴Nd values (Conceicao et al., 2005). Whole rock geochemical data for the Black Mountain Southeast rocks tends to support this scenario as well, with Sr/Nd ratios of the Black Mountain Southeast rocks (range of 15-55; Appendix 2.1) comparing favorably with a modeled mixture of volcanicarc basalt and mantle wedge material from the Antilles (Sr/Nd ratio of 33.8; White and Patchett, 1984). This scenario appears to satisfy the coinciding elevated radiogenic Sr and Nd observed within EMD. However, it does not explain the issue of the 'stand alone' elevated ⁸⁷Sr/⁸⁶Sr values for the Mexico sample and HMG that occur without an accompanying ¹⁴³Nd/¹⁴⁴Nd spike. Because we are dealing with a multi-component system for the second scenario, a simple consideration of mixing nature may explain this discrepancy. Despite the fact that mixing yields homogenization, an initial mixture of the evolved and primitive components could have been heterogeneous due to density and/or

temperature differences of the early melts. Early intrusive phases originating from this mixture would likely reflect the incomplete mixing, with increasing homogeneity over time. In terms of the Black Mountain Southeast Intrusive Suite, this scenario could produce the initially sporadic ⁸⁷Sr/⁸⁶Sr value increases, as well as the increase observed through HCB and AM as the mixture became progressively more homogeneous. Thus, based on the evolving Nd and Sr isotopic data, at least two distinct components were involved with the generation of the Black Mountain Southeast Intrusive Suite: the Liw-Liw Creek/Mafic Dike Complex magmas, and a hybrid melt derived from initially incomplete mixing of a primitive DM-sourced melt with an evolved slab/sediment derived melt.

5.5.4 Genesis of High-Si Melts in the Black Mountain Porphyry Southeast System The evolving geochemistry of the Black Mountain Southeast Intrusive Suite provides insight into the possible intra-crustal interaction between two mafic sources. Relatively straightforward temporal geochemical trends within the Black Mountain Southeast are marked by anomalies coinciding with the EMD. As mentioned above, major and trace elements reflect the mafic-to-felsic-to-mafic temporal trend in which initial geochemistry shifts abruptly with the emplacement of EMD, and gradually returns to a composition similar to the Liw-Liw Creek dikes during the emplacement of PHD, HMG, HCB and AM intrusive phases. This supports the model of Waters et al. (in press) that mafic magmatism continued after mineralization at Black Mountain. Furthermore, the gradational shift towards a more mafic component following the emplacement of the EMD suggests that mafic magmatism was in fact ongoing throughout the generation of the Black Mountain Southeast Intrusive Suite. However, the abrupt shift to felsic/intermediate magmatism from the Liw-Liw Creek dikes to the EMD and PHD poses a problem for a dominantly mafic system. Specifically, where does the high-Si melt come from?

The generation of a felsic/intermediate melt (EMD and PHD) within a system defined by multi-component mafic magmatism requires modification of one of the mafic components within the crust. This modification could take place through magma pooling and fractional crystallization (Hollings, 2006), partial melting of an already crystallized

magmatic body in the crust, or a combination of both. As previously mentioned, major and trace element correlations with SiO₂ are interpreted to be evidence of magma pooling and fractional crystallization having taken place during the generation of the BMSIS (Figs. 5.5; 5.9). This is consistent with the observations of Hollings (2006) for the Baguio district's Pliocene intrusive rocks. Given the pre-BMIC timing of the Mafic Dike Complex and Liw-Liw Creek dikes (Waters and Gonzales, 2005; Hollings, 2006; this study), and the spike in radiogenic character contemporaneous with the onset of felsic magmatism (EMD), the work conducted for this thesis suggests a scenario wherein magmas associated with the Liw-Liw Creek mafic dikes pooled and underwent fractional crystallization within the crust. Upon generation and ascension of a second primitive magma (the hybrid mafic melt), interaction with the crystallized or crystallizing Liw-Liw magma chamber caused a partial melting event of the quenched Liw-Liw Creek magmas, leading to the generation of a more felsic component within the system.

5.7 Conclusions

In the context of a temporal progression of intrusive phases, the geochemical and isotopic data sets presented for the Black Mountain Southeast Intrusive Suite define a complicated history of sub-arc magma generation and mixing, and intra-crustal evolution. The Black Mountain magmas are the product of mixing and interaction of at least three components: (1) mafic magmas associated with the Liw-Liw Creek dikes and the Mafic Dike Complex, (2) a high Sr/Nd, volcanic arc basaltic melt with an evolved radiogenic Sr signature, and (3) a depleted mantle melt with a primitive radiogenic Nd signature. Sub-arc generation and heterogeneous mixing of the latter two components produced a hybrid melt that interacted with partially- or completely-crystallized Liw-Liw Creek and Mafic Dike magmas upon ascension into the crust.

Within the scope of the Pliocene magmatism and mineralization of the Baguio mineral district, the evolution of the Black Mountain Southeast Intrusive Suite suggests a shift towards hybrid mafic magmatism coincident with the onset of felsic magmatism and mineralization. The elevated radiogenic character of the mafic melt distinguishes it from the earlier Liw-Liw Creek magmas, and suggests a change in the nature of sub-arc magma generation. This precludes the theory that the Liw-Liw Creek dikes represent the

sole parental magma source for the Pliocene felsic magmatism (Hollings, 2006), and instead suggests that they are only one component of the Black Mountain Southeast Intrusive Suite. Distinct major and trace element trends confirm the modification of at least one of the mafic components (the Liw-Liw Creek and Mafic Dike Complex magmas) through intra-crustal pooling and fractional crystallization (Hollings, 2006), and partial melting.

Chapter 6

Hornblende Geochemistry

6.1 Introduction

Multiple authors have utilized major element composition of calcic hornblende in calcalkaline igneous rocks as an indicator of chemical and environmental parameters of magma crystallization (e.g., pressure and temperature). For example, the Al content of hornblende has been used to infer pressure and depth of crystallization in calc-alkaline intrusive rocks (e.g., Hammarstrom and Zen, 1986; Hollister et al., 1987). Féménias et al. (2006) reported that the Ti content of calcic amphiboles could be used to assess the temperature of amphibole crystallization, and that high alkalis (K+Na), low SiO₂ amphibole phenocryst cores were associated with basaltic andesites, andesites and trachyandesites, whereas low Na+K, high SiO₂ amphibole phenocryst cores were found in dacites and rhyolites. Similarly, Cawthorn (1976) suggested that the SiO₂ content of hornblende reflects the silica content of crystallizing magmas, implying that felsic magmas.

Utilizing hornblende major element compositions (as well as supplementary feldspar geochemistry) from the Black Mountain Southeast Intrusive Suite, this chapter examines the intra-crustal modification of the Black Mountain Southeast magmas. Specifically, hornblende geobarometry (Hammarstrom and Zen, 1986; Hollister et al., 1987) and compositional variation (Cawthorn, 1976; Féménias et al., 2006) are used to assess the intra-crustal evolution of the Black Mountain Southeast magmas, highlighting the roles of intra-crustal pooling, fractional crystallization and interaction of multiple magmatic components in the production of the Black Mountain Southeast porphyry system (Chapter 5).

6.2 Methodology

Major element geochemical data for hornblende and plagioclase feldspar phenocrysts of the Black Mountain Southeast Intrusive Suite was collected using electron microprobe (EMP) techniques at the University of Tasmania, Hobart, and the Massachusetts Institute

of Technology, Boston. Detailed methodology for the operation of both electron microprobes can be found in Appendix 1.5. The hornblende phenocrysts of three samples (BA08GS030, BA08GS035 and BA08GS056) were analyzed on both microprobes in order to constrain any variability between the two machines.

Thin section petrography conducted for this study confirmed the presence of zoned hornblende phenocrysts within the Black Mountain Southeast intrusive rocks (Chapter 3). As compositional zonation can reflect changing liquid chemistry during crystallization, care was taken to examine and compare the chemistry of phenocryst rims and cores. Consequently, at least two locations on each analyzed phenocryst were examined: a rim spot analysis and a core spot analysis. This is discussed below in greater detail. Similarly, feldspar phenocrysts were noted to have prominent zonation throughout the Black Mountain Southeast samples (Chapter 3), consequently at least one rim and one core spot analysis were made for each phenocryst.

6.3 Geochemistry

6.3.1 Micrprobe Variability

Comparison of the major element oxide output data of the two microprobes used for this study is displayed in Figure 6.1. Hornblende phenocryst populations from three samples (BA08GS030, BA08GS035 and BA08GS056) were analyzed on both machines and compared. It should be noted that the MIT and University of Tasmania data subsets for each sample do not represent analyses of the same spot locations or even the same hornblende phenocrysts. Rather, the major element oxide chemistry displayed in Figure 6.1 compares the range of hornblende compositions within individual samples. The data from the University of Tasmania and MIT laboratories show broadly similar results from each sample: the major element oxide compositions for hornblende phenocrysts group well together with little spread. Where spread is observed (e.g., MgO vs. SiO₂; Fig. 6.1c), it is present in both the MIT and University of Tasmania data sets, suggesting that there is no discrepancy between the detection of major element oxides for the two microprobes.

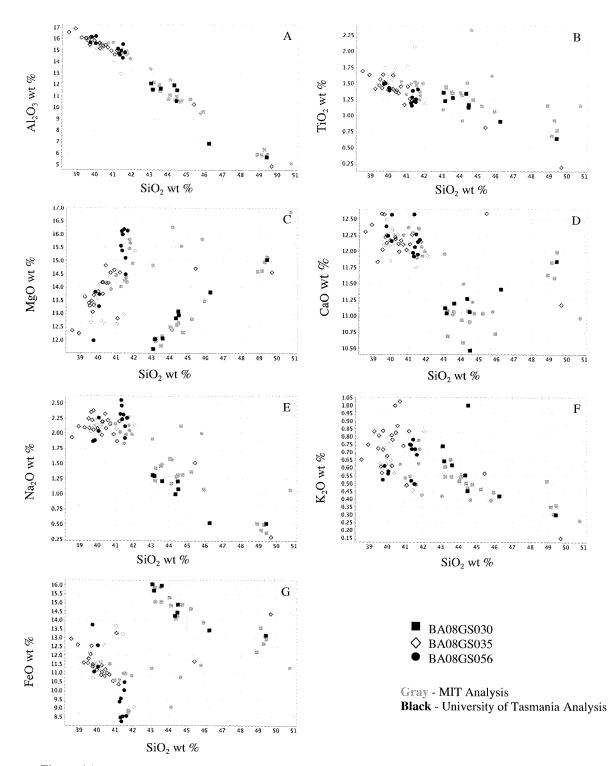


Figure 6.1 – Comparison of major element oxide variation between the MIT and University of Tasmania electron microprobes: (A) Al_2O_3 , (B)TiO₂, (C) MgO, (D) CaO, (E) Na₂O, (F) K₂O, and (G) FeO.

6.3.2 Hornblende

Field mapping and petrographic studies of the Black Mountain Southeast intrusive rocks identified two hornblende phenocryst groups based on crystal nature and rock-type association. One group of hornblendes is characterized by smaller diameter phenocrysts (<5mm) that frequently constitute a phenocryst phase in the intermediate of plagioclase and variably hornblende-phyric diorite (PHD; Chapter 3). These tend to be small and/or spindly and will be referred to as *Group 1* hornblendes throughout the rest of this thesis (Fig. 6.2). The second group of hornblendes (termed *Group 2*) is characterized by larger diameter phenocrysts (>10mm) associated with the more mafic intrusive rocks at Black Mountain Southeast (the Liw-Liw Creek dikes and the HMG and HCB intrusive units, as well as the hornblende clusters; Chapter 3; Fig. 6.3). The Group 2 hornblendes are tabular and are the dominant phenocrystic mineral within their respective intrusive phase.

Martin (2007) noted that full characterization of igneous amphiboles demands a large investment of time and study beyond the examination of major elements routinely assessed in electron microprobe analyses. He inferred that the characterization of lithium, hydrogen content, the valence state of Fe and Mn, and other chemical (as well as physical) parameters are necessary for complete identification. Such an in-depth investigation of the hornblende species was beyond the scope of this study.

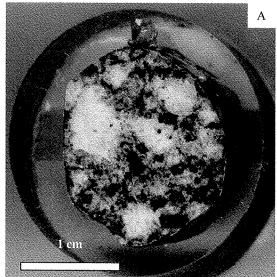
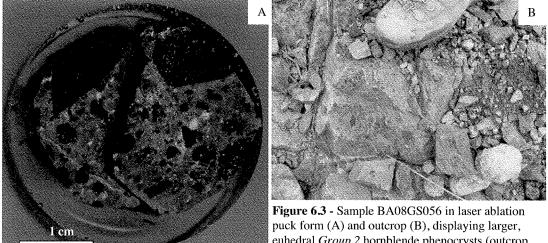




Figure 6.2 - Sample BA08GS030 in laser ablation puck form (A) and outcrop (B), displaying small *Group 1* hornblende phenocrysts (outcrop photo by Mike Baker, 2008).

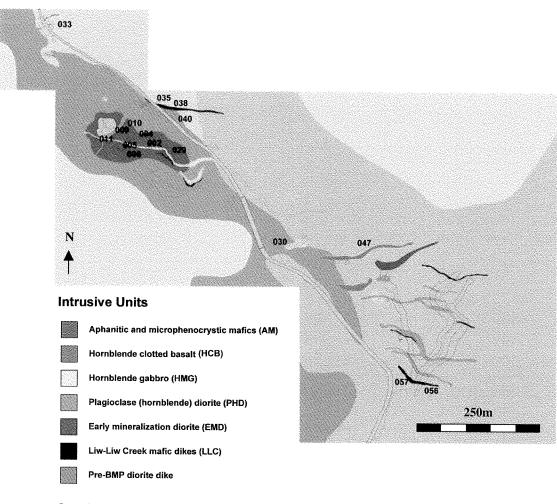


puck form (A) and outcrop (B), displaying larger, euhedral *Group* 2 hornblende phenocrysts (outcrop photo by David R. Cooke, 2008).

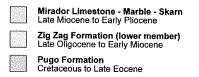
However, the major element data presented herein allows for broad comparison of the hornblende chemistries identified within the Black Mountain Southeast porphyry system, as well as observation of compositional variability within individual hornblende phenocrysts.

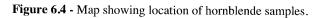
Hornblende Geochemistry

A total of 17 samples were analyzed for the major element composition of their hornblende phenocryst populations. The sample suite included three samples from the Liw-Liw Creek dikes, seven from the PHD, three from the HMG, one from the HCB, two from the hornblende-plagioclase megacrystic clusters of the HMG, and one from the hornblende clusters of the HCB. Sample locations within the map area are shown on Figure 6.4. Based strictly on rock type (and intrusive phase) associations, the sample suite can be subdivided into seven samples containing Group 1 hornblendes, and ten samples containing Group 2 hornblendes. Individual spot analyses and cations per formula unit values are presented in Appendices 2.3 and 2.4, respectively. Rim and core mean sample averages for major element oxides and atoms per formula unite are found in Tables 6.1 and 6.3, respectively.



Stratigraphic Units





Sample #	Spot Location	Intrusive Phase	SiO ₂	TiO ₂	Al ₂ O ₃	FeO	MnO	MgO	CaO	Na ₂ O	K ₂ O	Total
BA08GS035	с	Liw-Liw	41.23	1.36	14.40	11.66	0.21	13.80	12.14	2.00	0.65	97.44
BA08GS035	r	Liw-Liw	40.04	1.55	15.50	11.68	0.15	13.52	12.16	2.12	0.73	97.46
BA08GS056	с	Liw-Liw	41.30	1.36	15.07	9.95	0.09	14.93	12.13	2.15	0.65	97.63
BA08GS056	г	Liw-Liw	42.67	1.40	13.37	10.67	0.17	15.01	11.94	1.97	0.52	97.72
BA08GS057	с	Liw-Liw	40.49	1,43	15.46	10.59	0.14	14.40	12.12	2.17	0.68	97.46
BA08GS057	r	Liw-Liw	40.97	1.37	14.76	10.05	0.06	15.13	12.19	2.15	0.57	97.26
BA08GS002	с	PHD	48.12	1.11	8.22	13.82	0.39	13.60	11.25	1.21	0.39	98.09
BA08GS002	r	PHD	47.19	1.05	8.09	13.74	0.46	14.12	11.27	1.22	0.38	97.52
BA08GS005	с	PHD	45.04	1.32	10.42	14.90	0.41	12.55	11.33	1.36	0.57	97.90
BA08GS005	r	PHD	42.92	1.84	12.09	14.76	0.33	12.22	11.58	1.60	0.62	97.98
BA08GS006	с	PHD	44.09	1.50	10.88	15.15	0.41	12.26	11.21	1.62	0.59	97.70
BA08GS006	r	PHD	45.11	1.40	9.68	14.86	0.40	12.68	11.11	1.53	0.52	97.29
BA08GS030	с	PHD	44.22	1.29	11.22	14.69	0.39	12.58	10.90	1.24	0.52	97.10
BA08GS030	r	PHD	46.16	1.09	8.88	14.33	0.48	13.36	11.36	0.94	0.48	97.08
BA08GS033A	с	PHD	44.60	1.39	9.95	14.82	0.49	12.82	11.35	1.46	0.55	97.43
BA08GS033A	r	PHD	46.50	1.04	8.54	14.17	0.58	13.82	11.19	1.28	0.39	97.50
BA08GS033B	с	PHD	43.62	1.42	11.47	13.92	0.39	13.13	11.55	1.60	0.48	97.58
BA08GS033B	r	PHD	45.59	1.20	9.12	14.42	0.54	13.55	11.18	1.34	0.43	97.37
BA08GS040	с	PHD	44.51	1.34	10,57	15.39	0.43	12.48	11.18	1.57	0.57	98.04
BA08GS040	r	PHD	44.83	1.50	10.02	14.91	0.42	12.86	11.29	1.52	0.56	97.92
BA08GS004	с	HMG	40.48	2.37	14.42	10.92	0.11	14.20	12.03	2.23	0.57	97.33
BA08GS004	r	HMG	40.73	2.71	13.89	10.88	0.15	14.08	11.94	2.31	0.66	97.34
BA08GS029	с	HMG	40.55	2.45	14.59	10.43	0.08	14.31	11.76	2.39	0.63	97.17
BA08GS029	r	HMG	40.58	2.32	14.15	10.86	0.13	14.35	12.19	2.23	0.71	97.50
BA08GS009	с	HMG Clot	39.46	2.31	14.62	11.29	0.13	14.00	12.05	2.34	0.65	96.85
BA08GS010	с	HMG Clot	40.02	2.21	15.26	10.94	0.09	14.25	12.33	2.30	0.48	97.90
BA08GS010	r	HMG Clot	41.02	2.58	13.79	11.40	0.16	14.06	11.80	2.31	0.65	97.78
BA08GS011	с	HMG Clot	40.27	2.26	14.97	10.75	0.09	14.11	11.84	2.22	0.71	97.22
BA08GS047	с	HCB	42.22	1.57	13.39	10.00	0.11	15.31	11.87	2.07	0.89	97.42
BA08GS047	r	HCB	43.06	1.59	12.57	11.02	0.17	14.89	11.78	1.84	0.80	97.71
BA08GS047	с	HCB Clot	40.88	1.58	14.22	12.24	0.19	13.22	12.18	1.98	0.68	97.17

 Table 6.1 – Mean sample average major element oxide compositions for rim and core spot analyses.

Table 6.2 – Mean sample average atoms per formula unit (a.p.f.u.) compositions for rim and core spot analyses.

Sample #	Spot Location	Intrusive Phase	Si	Ti	Al	Fe ²⁺	Mn	Mg	Ca	Na	K	Total
BA08GS035	с	Liw-Liw	6.09	0.15	2.50	1.44	0.03	3.04	1.92	0.57	0.12	15.86
BA08GS035	r	Liw-Liw	5.93	0.17	2.70	1.45	0.02	2.98	1.93	0.61	0.14	15.92
BA08GS056	с	Liw-Liw	6.03	0.15	2.59	1.22	0.01	3.25	1.90	0.61	0.12	15.88
BA08GS056	r	Liw-Liw	6.23	0.15	2.30	1.30	0.02	3.27	1.87	0.56	0.10	15.79
BA08GS057	с	Liw-Liw	5.95	0.16	2.68	1.30	0.02	3.16	1.91	0.62	0.13	15.92
BA08GS057	r	Liw-Liw	6.02	0.15	2.55	1.23	0.01	3.31	1.92	0.61	0.11	15.92
BA08GS002	с	PHD	7.00	0.12	1.41	1.68	0.05	2.95	1.75	0.34	0.07	15.38
BA08GS002	r	PHD	6.93	0.12	1.40	1.69	0.06	3.09	1.77	0.35	0.07	15.47
BA08GS005	с	PHD	6.65	0.15	1.81	1.84	0.05	2.76	1.79	0.39	0.11	15.55
BA08GS005	r	PHD	6.36	0.21	2.11	1.83	0.04	2.70	1.84	0.46	0.12	15.67
BA08GS006	с	PHD	6.55	0.17	1.90	1.88	0.05	2.71	1.78	0.47	0.11	15.62
BA08GS006	r	PHD	6.70	0.16	1.69	1.85	0.05	2.81	1.77	0.44	0.10	15.56
BA08GS030	с	PHD	6.57	0.14	1.96	1.82	0.05	2.79	1.74	0.36	0.11	15.54
BA08GS030	r	PHD	6.83	0.12	1.55	1.77	0.06	2.95	1.80	0.27	0.09	15.45
BA08GS033A	с	PHD	6.63	0.16	1.74	1.84	0.06	2.84	1.81	0.42	0.10	15.61
BA08GS033A	r	PHD	6.85	0.11	1.48	1.75	0.07	3.04	1.77	0.37	0.07	15.51
BA08GS033B	с	PHD	6.46	0.16	2.00	1.72	0.05	2.90	1.83	0.46	0.09	15.66
BA08GS033B	r	PHD	6.75	0.13	1.59	1.78	0.07	2.99	1.77	0.38	0.08	15.55
BA08GS040	с	PHD	6.59	0.15	1.84	1.90	0.05	2.75	1.77	0.45	0.11	15.62
BA08GS040	r	PHD	6.63	0.17	1.75	1.84	0.05	2.84	1.79	0.44	0.11	15.60
BA08GS004	с	HMG	5.97	0.26	2.51	1.35	0.01	3.12	1.90	0.64	0.11	15.88
BA08GS004	r	HMG	6.01	0.30	2.42	1.34	0.02	3.10	1.89	0.66	0.12	15.87
BA08GS029	с	HMG	5.98	0.27	2.53	1.29	0.01	3.15	1.86	0.68	0.12	15.88
BA08GS029	r	HMG	5.99	0.26	2.46	1.34	0.02	3.15	1.93	0.64	0.13	15.91
BA08GS009	с	HMG Clot	5.88	0.26	2.57	1.41	0.02	3.11	1.93	0.68	0.12	15.97
BA08GS010	с	HMG Clot	5.88	0.24	2.64	1.34	0.01	3.12	1.94	0.66	0.09	15.93
BA08GS010	r	HMG Clot	6.04	0.29	2.39	1.40	0.02	3.09	1.86	0.66	0.12	15.87
BA08GS011	с	HMG Clot	5.94	0.25	2.60	1.33	0.01	3.11	1.87	0.64	0.13	15.89
BA08GS047	с	HCB	6.18	0.17	2.31	1.22	0.01	3.34	1.86	0.59	0.17	15.87
BA08GS047	r	HCB	6.30	0.17	2.17	1.35	0.02	3.25	1.85	0.52	0.15	15.78
BA08GS047	с	HCB Clot	6.07	0.18	2.49	1.52	0.02	2.93	1.94	0.57	0.13	15.85

Classification of the hornblende populations of the Black Mountain Southeast Intrusive Suite was conducted using the scheme of Féménias et al. (2006; after Leake et al., 1997) in conjunction with a plot of total Al (Al^T) versus tetrahedral Al (Al^{iv}) after Hammarstrom and Zen (1986; Fig. 6.5). Cations per formula unit were calculated on the basis of 23 oxygens for the anhydrous formula $[A_{0-1}B_2C_5T_8O_{22}(OH)_2;$ Féménias et al., 2006] and total Fe as FeO, in accordance with the methodology of Hammarstrom and Zen (1986). Despite a large amount of variability in most major elements within the sample suite (Table 6.1; Appendix 2.4), a broad grouping of hornblende species can be determined. Hornblende phenocrysts identified as Group 1 hornblendes are dominantly edinite to magnesiohornblende and occur within the more intermediate PHD (Chapter 5), whereas the mafic-associated Group 2 phenocrysts are hastingsite and pargasite (Fig. 6.5). All amphibole species are calcic hornblendes, with total cation Ca>1.00 (Appendix 2.4).

Using SiO₂ as an X-axis value, nearly all major element oxides record a definitive division between hornblende phenocrysts associated with the PHD (Group 1), and those associated with the Liw-Liw Creek dikes, the HMG and HBD intrusive phases, and the hornblende megacrystic clots (Group 2; Fig. 6.6). For example, CaO content in Group 1 hornblendes ranges from 10.2-12.2 wt%, with the majority of the analyses plotting between 10.8 and 11.5 wt% (Fig. 6.6d; Appendix 2.3). However, Group 2 hornblendes range from 11.5-12.6 wt% CaO, with the majority plotting between 11.7 and 12.5 wt%. A similar division is apparent for Al₂O₃, MgO, Na₂O and K₂O (as well as TiO₂ to a lesser extent) wherein the Group 1 hornblendes are clearly distinguished by lower values (Fig. 6.6a-c, e and f; Appendix 2.3). Conversely, the Group 1 hornblendes (Fig. 6.6g and h; Appendix 2.3). Therefore, the Group 1 hornblendes are defined by high Si, Mn and Fe and low Al, Ti, Ca, Mg and alkalis (K and Na), whereas Group 2 hornblendes are characteristically high Al, Ti, Ca, Mg and alkalis, and lower Si, Mn and Fe.

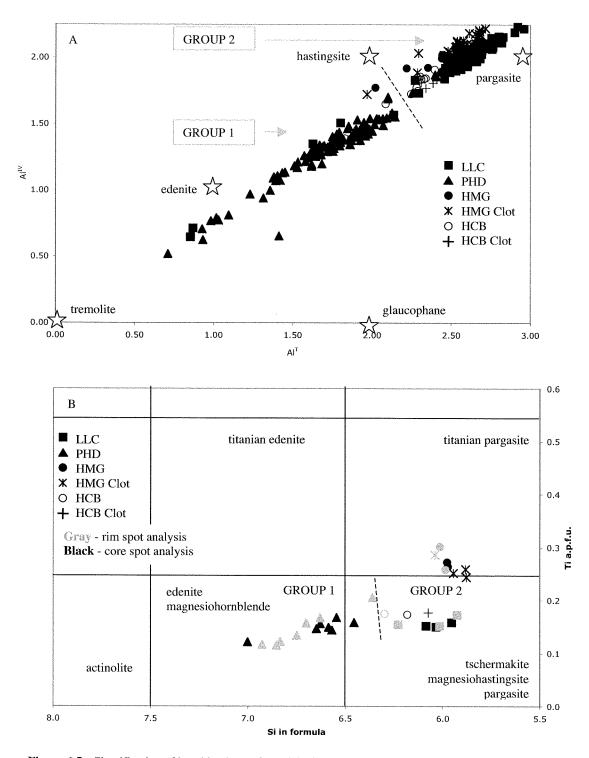


Figure 6.5 - Classification of hornblende species at Black Mountain Southeast through (A) total aluminum (Al^T) vs. tetrahedral aluminum (Al^{IV}) after Leake et al. (1997) and Femenias et al. (2006); (B) number of silica vs. titanium atoms per formula unit (a.p.f.u.) for sample averaged rim and core compositions, after Hammarstrom and Zen (1986). Dashed line separates Group 1 and Group 2 hornblende populations.

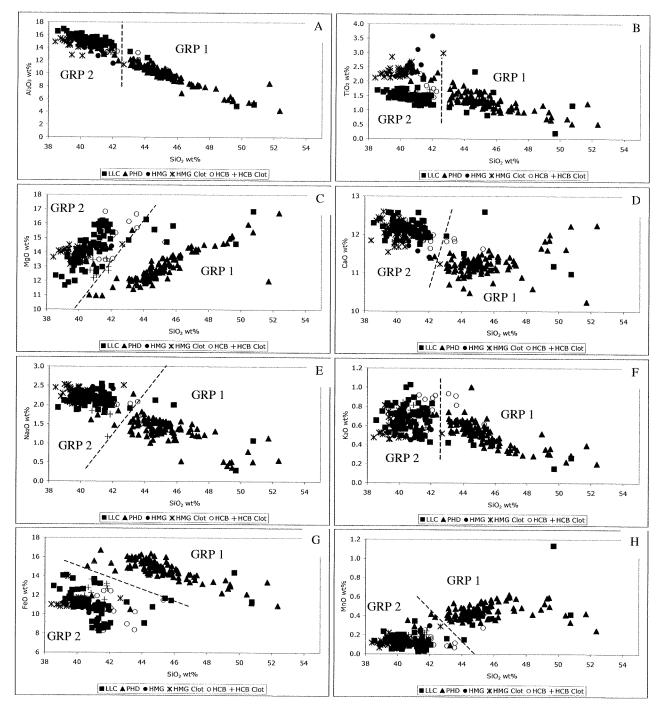


Figure 6.6 - Major element oxide geochemical divisions with respect to SiO_2 between Group 1 hornblendes (associated with the PHD intrusive rocks), and Group 2 hornblendes (associated with the Liw-Liw Creek, HMG and HCB intrusive phases, as well as the hornblende clots in the HMG and HCB): (A) Al_2O_3 , (B) TiO_2 , (C) MgO, (D) CaO, (E) Na_2O , (F) K_2O , (G) FeO and (H) MnO. Dashed line separates Group 1 and Group 2 hornblende populations.

Overlap between the two hornblende groups is minimal, but does occur (Fig. 6.6). The number of overlapping points varies for individual elements; on average there are less than twenty hornblende spot analyses that do not plot within their respective group ranges, the majority of which are rim compositions (Appendix 2.3; Fig. 6.6). However, the use of SiO₂ as a "discriminator" for the division of the hornblende groups yields relatively little overlap. The only samples which consistently plot across hornblende groups (i.e. both Group 1 and Group 2 hornblende phenocrysts) are samples BA08GS033B, and to a lesser extent, BA08GS005 and BA08GS035 (Fig. 6.6; Appendix 2.3). Both BA08GS033B and BA08GS005 are PHD diorites that contain Group 2 composition hornblendes. In particular, two core compositions from BA08GS033B consistently plot as Group 2 hornblendes for every major element (Fig. 6.6; Appendix 2.3). The five overlapping analyses from sample BAO8GS005 are rim compositions and do not overlap for FeO and MgO (Fig. 6.6c and d; Appendix 2.3). Sample BA08GS035 is a Liw-Liw Creek basaltic dike, and contains one core analysis that plots with Group 1 hornblendes for all major elements except CaO, FeO and MgO (Fig. 6.6b, c and d; Appendix 2.3).

Compositional Zonation

Evolving magma chemistry can be inferred through hornblende compositional zonation with the limitation that the changing mineral chemistry may not always be a product of the crystallizing magma. Féménias et al. (2006) noted "the high H₂O content of many calc-alkaline magmas results in pervasive late-emplacement deuteritic alteration to propylitization and partial modification and/or replacement of primary by secondary amphiboles." The geochemical manifestation of this late stage hydrothermal interaction varies substantially throughout the hornblende species and is dependant on the original hornblende composition (e.g., deuteric alteration of more felsic hornblendes will produce other high Si hornblende species such as actinolite). The Black Mountain Southeast rocks were derived from calc-alkaline arc melts (Chapter 5), and may have been subject to varying degrees of deuteric alteration as a result of late stage hydrothermal systems. However, the petrography of the Black Mountain Southeast hornblendes show that they are generally unaltered, with a euhedral crystal nature and sharp crystal edges (Chapter 3).

Compositional zonation in hornblende phenocrysts varies throughout the sample suite, with some phenocrysts displaying identical core and rim major element chemistries, whereas some phenocrysts display very different core-rim compositions (Appendix 2.3). Additionally, individual samples can contain both zoned and unzoned phenocrysts. However, the high total number of analyzed hornblende crystals (approximately 200) makes it possible to overcome the individual variations by using mean average rim and core major element compositions and cation proportions (per formula unit). These were calculated for each sample, and subdivided based on intrusive phase association (Tables 6.1 and 6.2).

Compositional zoning within the Liw-Liw Creek dike hornblende phenocrysts varies between samples: two samples (BA08GS056 and BA08GS057; Table 6.1) contain phenocrysts that exhibit high SiO₂ and MgO, and low K₂O rims relative to average core composition (Fig. 6.7c and f; Table 6.1). However, the third Liw-Liw Creek sample (BA08GS035; Table 6.1) is characterized by hornblende phenocrysts with relatively little zonation. In comparison to hornblende core compositions, rims contain less SiO₂ (1 wt% difference) and slightly elevated Al_2O_3 (1.1 wt% difference); other major element values for rims and cores are broadly the same (Fig. 6.7a; Table 6.1).

On average, rim compositions of PHD hornblendes trend towards higher SiO₂ and MgO, and lower Al₂O₃, TiO₂, Na₂O and K₂O than their respective cores (Fig. 6.7a-c, e and f; Table 6.1). However, two samples (BA08GS002 and BA08GS005; Table 6.1) contain hornblende phenocrysts that reflect an average drop in rim SiO₂ wt% from core composition, with an average decrease of 1.1 and 2.1 wt% SiO₂ in the rims of BA08GS002 and BA08GS002, respectively (Table 6.1). In addition, BA08GS002 rims exhibit elevated MgO, with similar values for all other major elements with respect to core composition, whereas BA08GS005 rims are elevated in Al₂O₃, TiO₂, CaO and Na₂O, and depleted in FeO and MgO relative to the phenocryst cores (Fig. 6.7; Table 6.1).

Compositional data for HMG hornblendes suggests minimal variation between rim and core chemistry, with major elements exhibiting low levels of variation within

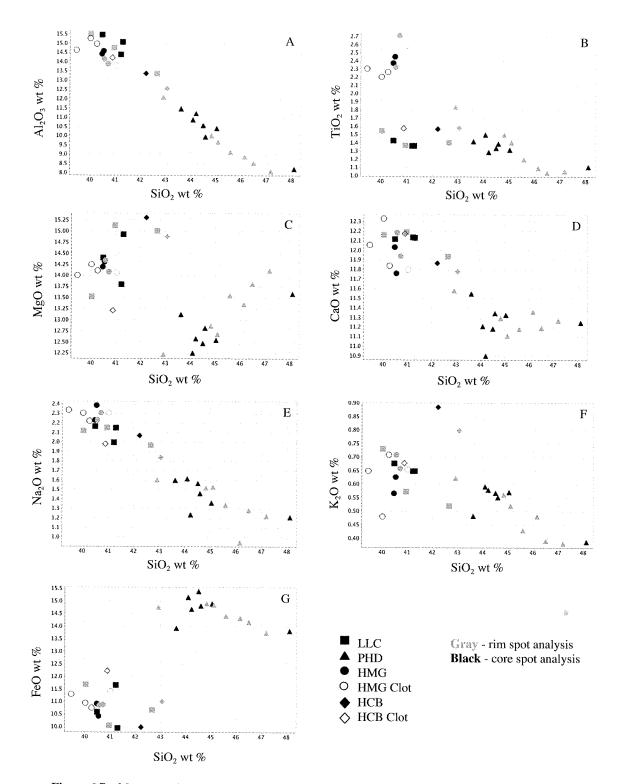


Figure 6.7 – Mean sample average major element oxide geochemistry for rim and core spot analyses: (A) Al₂O₃, (B) TiO₂, (C) MgO, (D) CaO, (E) Na₂O, (F) K₂O and (G) FeO.

individual phenocrysts (Fig. 6.7; Table 6.1). Deviation from this trend was detected in two hornblendes from sample BA08GS004, highlighted by a 1-2 wt% drop in Al₂O₃ from the core to rim (Appendix 2.3). The hornblende clusters contained in the HMG rocks are slightly less silicic than the lone phenocrysts (<1.5 wt% SiO₂ difference; Fig. 6.7; Table 6.1). Zonation in the hornblende clots is present, although it should be noted that only one sample (of three) was analyzed for both rim and core chemistry. This limit on analysis point locations is due to the nature of the cluster samples wherein individual phenocrysts are difficult to distinguish. Where rim and core spot analyses were conducted (sample BA08GS010; Appendix 2.3), average rim composition was marked by an increase in SiO₂ (1 wt%) and TiO₂ (0.4 wt%), as well as a decrease in Al₂O₃ (1.5 wt%) and CaO (0.6 wt%) over average core composition (Fig. 6.7a, b and d; Table 6.1).

HCB hornblendes are compositionally zoned, and exhibit higher rim values of SiO_2 and FeO, and lower Al_2O_3 and MgO when compared to core compositions (Fig. 6.7a,c and g; Table 6.1). Rim and core compositional analyses were not differentiated for the hornblende clusters contained within the HCB rocks as individual phenocrysts could not be identified within the clot. Nevertheless, the hornblende clust observed in the HCB rocks are characterized by higher Al_2O_3 and FeO, and lower SiO_2 and MgO than the rims and cores of individual hornblende phenocrysts (Fig. 6.7a, c and g; Table 6.1).

6.3.3 Plagioclase Feldspar

As noted in Chapter 7, plagioclase feldspar phenocrysts frequently exhibit sericitic alteration, sometimes to the point of complete destruction of the primary crystal habit. Care was taken to avoid analyzing the altered portions of phenocrysts. Due to the scarcity of plagioclase in some of the mafic samples (the HBD and the Liw-Liw Creek dikes), the population number for this data set (less than 75 phenocrysts) is smaller than that of the hornblende data set.

A total of nine samples were analyzed for the major element composition of their feldspar phenocryst populations. The sample suite included one sample from the Liw-Liw Creek dikes, seven from PHD and one from a hornblende-plagioclase clot within an HCB dike. Sample locations within the map area are provided in Fig. 6.8. Individual spot analyses are presented in Appendix 2.5.

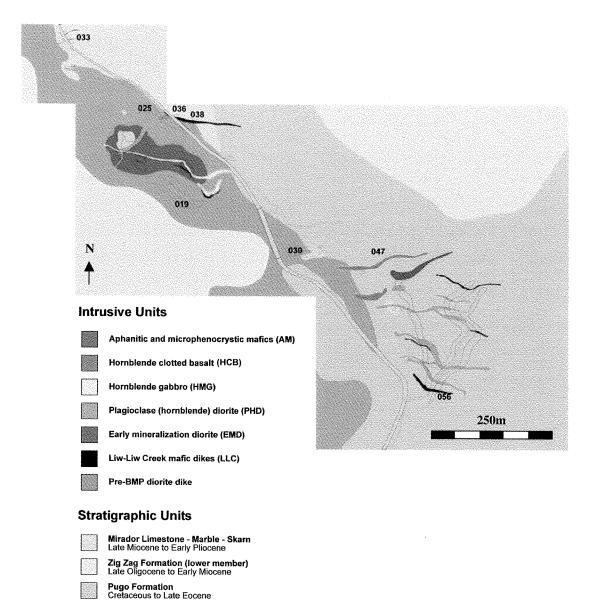


Figure 6.8 - Map of plagioclase sample locations.

The majority of feldspar phenocrysts within the Black Mountain Southeast Intrusive Suite can be broadly classified as andesine, labradorite and bytownite, with compositions ranging from An_{25} to An_{96} ($An_{\#}$, where # = 100*Ca wt%/(Ca wt% + Na wt%); Fig. 6.9; Appendix 2.5). However, there is some scatter towards orthoclase in the PHD rocks, due to the presence of weak to moderate potassic alteration (Chapter 7).

A single, unzoned feldspar phenocryst from the Liw-Liw Creek dike is labradorite, with an An_{58} core, and An_{59} rim (Fig. 6.9; Appendix 2.5). The largest spread of feldspar compositions is found in samples of the PHD. The majority of plagioclase crystals plot as labradorite and bytownite (An_{50} to An_{70}), but the overall range is between An_{27} and An_{93} (Fig. 6.9; Appendix 2.5). Two PHD samples (BA08GS052A and BA08GS054) contain feldspars with K₂O content greater than 2.0 wt%, and are the cause of much of the scatter in Figure 6.9. Feldspars within the hornblende-plagioclase clots of HCB plot as labradorite, bytownite and anorthite, with An# between 50 and 96, though the majority of data points (five out of seven total) plot as purely anorthite (An_{90} - An_{96} ; Fig. 6.9; Appendix 2.5).

Compositional zonation in Black Mountain Southeast plagioclase phenocrysts is generally very prominent (Chapter 3). However, the Electron Microprobe spot size of 35μ m was frequently larger than individual compositional zones within the phenocrysts. It is therefore possible that core and rim compositions may not accurately represent the precise inner core or outermost rim chemistry. Nevertheless, one sample (BA08GS019; Fig. 6.10) was identified as containing plagioclase with a detectible variation in rim and core composition; the phenocryst cores recorded a composition of An₅₄-An₆₅, while the rim compositions were broadly lower at An₂₆-An₅₈ (Appendix 2.5).

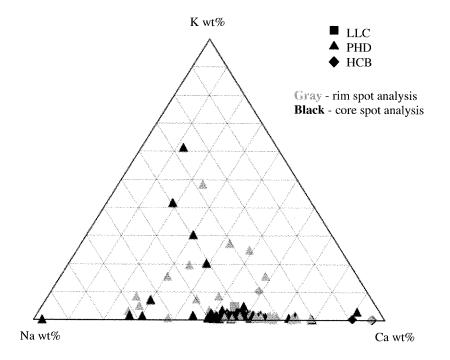


Figure 6.9 - Major element compositional variation of feldspar phenocrysts within the Black Mountain Southeast intrusive rocks.




Figure 6.10 - Laser ablation puck of sample BA08GS019, containing well zoned plagioclase phenocrysts with higher core An#'s relative to rim compositions.

6.4 Discussion

As previously mentioned, the complete classification of amphibole species is a highly involved process, much of which is still contentious (e.g., Leak, 1968, 1978; Leak et al., 1997; Hawthorne and Oberti, 2006, 2007; Martin, 2007). Even within the specific igneous environment of calc-alkaline island arc magmatism, the differentiation of hornblende species is difficult due to the plethora of primary chemical and environmental variables during crystallization (Martin, 2007) as well as the potential for deuteric alteration (Féménias et al., 2006). Nevertheless, broad implications for the magmatic evolution of the Black Mountain Southeast Intrusive Suite may be made from the hornblende geochemical data set.

6.4.1 Implications for Magmatic Components and Their Interactions

In their study of amphibole species of the porphyritic Motru dike swarm (South Carpathian Mountains, Romania), Féménias et al. (2006) reported a correlation between rock type and the core composition of associated amphibole phenocrysts. Notably, more felsic rocks (dacitic and rhyolitic dikes) contained calcic hornblendes with higher silica and lower alkali cores, whereas mafic rocks (andesites, basaltic andesites and trachyandesites) contained lower silica and higher alkali hornblende cores. These findings broadly imply that crystallization of a felsic/intermediate melt produces low alkali, high silica hornblendes, whereas crystallization of a mafic magma yields higher alkali, lower silica hornblendes. The compositional division between Group 1 and Group 2 hornblendes reflects a similar correlation within the Black Mountain Southeast rocks; the diorites of the PHD contain higher silica, lower alkali Group 1 hornblendes, and the andesites and basalts of the Liw-Liw Creek dikes and the HMG and HCB intrusive phases contain low silica, high alkalis Group 2 hornblendes (Fig. 6.6; Table 6.1; Appendix 2.3). Coupled with the intrusive timing relationships (emplacement of Group 2 hornblendes within the Liw-Liw Creek dikes followed by Group 1 hornblendes within the PHD, and finally Group 2 hornblendes within the HMG and HCB; Chapters 3 and 4), this distinct geochemical division documents physically and temporally unique crystallization events of felsic and mafic components.

Two hornblende core analysis points (out of seven total analyzed phenocrysts) from sample BA08GS033B, plot consistently within the Group 2 hornblende field and may represent inherited phenocrysts and/or changing liquid compositions (Figs. 6.4 and 6.6). The existence of an intrusive phase containing phenocrysts from both hornblende groups implies interaction of the mafic and felsic magmas at some point during the evolution of the Black Mountain Southeast porphyry. As discussed in Chapter 2, the PHD rocks show gradational textural and mineralogical variability throughout the map area, possibly the result of generation and emplacement of a heterogeneous melt. It is possible that this sample of dioritic PHD magma (represented by sample BA08GS033B) contains inherited mafic-associated hornblendes, and records a point of physical interaction between an intermediate melt and a mafic magma component. Other PHD rocks may contain Group 2 hornblendes, but given the small physical size of samples for this thesis (standard thin section or one inch diameter laser ablation "pucks"), and the relatively low volume of hornblende phenocrysts contained within many PHD rocks, the probability of encountering Group 2 hornblendes within PHD diorites is low.

Given that the Black Mountain Southeast Intrusive Suite hornblende populations experienced minimal deuteric alteration, the compositional zonation of the hornblende phenocrysts can be viewed as a product of changing magma chemistry during crystallization. Most intrusive phases exhibit a tendency towards enrichment of SiO₂ and a depletion of alkalis in the rims of hornblende phenocrysts (Fig. 6.7; Table 6.1). In particular, five of the seven PHD samples contain hornblendes with rim compositions reflecting a 0.5 to 2.5 wt% increase in SiO₂ and a 0.25 to 0.5 wt% decrease in alkali content (Fig. 6.7; Table 6.1). According to Féménias et al. (2006), this shift in rim chemistry relative to core composition may imply crystallization in a progressively more felsic liquid, concurrent with fractional crystallization. In turn, fractional crystallization of the felsic/intermediate melt tends to support the idea that the mafic-associated and felsic-associated hornblende crystallization events were physically and/or temporally separate. However, the other two PHD samples (BA08GS005 and BA08GS002) contain hornblendes that demonstrate decreased SiO₂ and increased alkalis in rim compositions (Fig. 6.7; Table 6.1). This may imply interaction and mixing of the crystallizing felsic/intermediate melt with a more mafic magma. The prominent, closely-spaced zonation of plagioclase phenocrysts coupled with the high level of feldspar alteration within the Black Mountains Southeast Intrusive Suite (Chapter 7) prohibits quantitative calculations of magmatic evolution from the geochemical data, but does suggest that magma compositions varied during their crystallization.

6.4.2 Implications for Intra-crustal Magma Pooling and Crystallization

Hammarstrom and Zen (1986) proposed that the total aluminum content of hornblende in calc-alkaline plutons could be used to approximate pressure and depth of crystallization. This igneous barometer operates on the crystallization of minerals with octahedral Al coordination in higher pressure environments, and the supposition that crystallizing calc-alkaline plutons have enough thermodynamic restrictions (P-T-x) such that hornblende Al content is reflective of pressure only (Hollister et al., 1987). In the case of hornblende, tschermakite $[Ca_2(Fe, Mg)_3Al_2SiO_{22}(0H)_2]$ is the pressure-sensitive component. The geobarometer was confirmed and calibrated by Hollister et al. (1987), and was further refined by the experimental calibrations of Johnson and Rutherford (1989) and Schmidt

(1992) to ultimately encompass a range of temperatures and pressures of 600-800 degrees C and 1.5-13 kbar. In order to restrict inferred thermodynamic variance present during magma crystallization, Hammarstrom and Zen (1986) and Hollister et al. (1987) laid down a series of mineralogical requirements that must be satisfied. These are: (1) the phases quartz, plagioclase, hornblende, biotite, orthoclase, titanite and magnetite must have crystallized together, (2) only hornblende rim compositions should be used, as they crystallized with the last remaining melt (limiting the temperature variation to a small range), and (3) the plagioclase rim compositions should be consistent (Hollister et al., 1987 suggested between An_{25} and An_{35}). Additionally, the hornblende geobarometer was established for roughly equigranular plutonic rocks (a necessity to ensure broadly contemporaneous crystallization of the aforementioned mineral phases).

The Black Mountain Southeast rocks do not fully satisfy any of the requirements laid out by Hammarstrom and Zen (1986) and Hollister et al. (1987); the mineral assemblage varies considerably between intrusive phases, plagioclase compositions range significantly and on average are above An_{50} , and the Black Mountain Southeast rocks are dominantly porphyritic, potentially negating contemporaneous crystallization of the minerals present. However, the primary reason for utilization of the igneous geobarometer is to investigate intra-crustal pooling and fractional crystallization of bimodal magmatic components within the Black Mountain Southeast system (Chapter 5). Exact depth and pressure measurements are not required to do this. Rather, a broad difference in depth of crystallization for the two hornblende groups would support the pooling and crystallization of at least two magmatic components during the lifetime of the Black Mountain Southeast system.

Within the crystalline structure of hornblende, Al is present at the T site as Al^{iv} and at the M1, M2 and M3 sites as Al^{vi}. Al^{iv} was calculated as the difference between full T site (tetrahedral) occupancy (8 cations) and the number of Si cations, implying that increasing silica yields decreasing Al^{iv} (Hammarstrom and Zen, 1986). Similarly, Al^{vi} (octahedral aluminum) was calculated by subtracting the Al^{iv} cation value from total Al cations (Al^T). The end result is that both Al^{iv} and Al^{vi} are dependent on Si content of the hornblendes. Thus in order to separate the effect of crystallization pressure on Al content of hornblende, Si activity needs to be determined. Cawthorn (1976) and Féménias et al.

(2006) noted that increasingly Si-rich melts crystallize increasingly Si-rich hornblendes. However, once quartz crystallizes (and silica activity in the melt = 1), amphibole crystallization is no longer affected by melt silica contents. Therefore, the presence of quartz alongside or within hornblende phenocrysts removes silica activity as a variable in pressure-determined Al content of hornblendes. For the Black Mountain Intrusive Suite, quartz was identified alongside hornblende phenocrysts in samples of PHD and HMG, as well as possibly in a sample of Liw-Liw Creek dike.

With the observation of quartz and hornblende together, we can broadly assume that the division of the Group 1 and Group 2 hornblendes based on Al content (Figs. 6.4a; 6.6a; 6.7a) is a feature of crystallizing pressure, and thus depth. This in turn implies a physical stratigraphical division within the crust of the hornblende crystallizing events and their respective magmas, with crystallization of a mafic component taking place at a greater depth than that of the intermediate/felsic component. This observation strongly supports the idea of intracrustal pooling and fractional crystallization of the magmas that gave rise to the Liw-Liw Creek mafic dikes, as well as the emplacement and crystallization of felsic/intermediate magmas at a stratigraphically higher level.

6.5 Summary

Variations in major element geochemistry of hornblende phenocrysts provide further insight into the intracrustal evolution of the magmas that gave rise to the Black Mountain Southeast porphyry system. The distinctly different compositions of the two identified hornblende groups (Group 1 and Group 2) imply two separate hornblende crystallization events in the presence of two compositionally distinct magmas during the lifetime of the Black Mountain system. The lower total aluminum content of the Group 1 hornblendes (in comparison to the Group 2 hornblendes) is indicative of a lower pressure (and thus shallower) crystallization environment, suggesting physical separation, ponding and crystallization of at least two magmas. However, the occurrence of Group 1 and Group 2 hornblende phenocrysts within a single sample suggests that at some point during the system's evolution, the two magmas interacted. Phenocryst exchange and magma mixing would have taken place at this time.

Chapter 7

Alteration and Green Rock Geochemistry of the Black Mountain Southeast Porphyry System

7.1 Introduction

For this thesis, the alteration assemblages associated with the Cu-Au mineralization in the Southeast orebody of the Black Mountain Porphyry system were differentiated and documented through field mapping and petrographic work. As a part of the AMIRA P765A project, emphasis was placed on developing the understanding of trace element zonation within the propylitic alteration halo of the mineralized system as a function of distance from the porphyry center. Specifically, this work addressed the control of host rock geochemistry on the chemistry of secondary epidote, and whether or not element zonation in propylitic alteration is a primary feature of the hydrothermal fluids. The first part of this chapter focuses on the alteration assemblages identified at Black Mountain Southeast, including their spatial distributions and mineralogical characteristics. The second section discusses lithogeochemical controls on epidote trace element geochemistry within the propylitic alteration halo at Black Mountain.

7.2 Alteration of the Black Mountain Southeast Porphyry System 7.2.1 Previous Research: A Model for Porphyry System Alteration

The study of the spatial distribution and development of alteration assemblages in porphyry Cu deposits has evolved considerably over the last 40 years, with work by Lowell and Guilbert (1970), Gustafson and Hunt (1975), Sillitoe and Gappe (1984), Sillitoe (2010) and many others leading to a broad model for porphyry alteration anatomy. Though the petrogenetic implications differ between specific deposit models, four distinct alteration packages zoned about a central porphyry stock (or series of stocks) are generally consider to be a ubiquitous feature of porphyry Cu hydrothermal systems. These can be broadly distinguished by their mineralogy as potassic (quartz-orthoclasebiotite), phyllic (quartz-sericite-pyrite), argillic (quartz-kaolinite-montmorillonite) and propylitic (chlorite-epidote-carbonate) alteration (Meyer and Hemley, 1967; Lowell and Guilbert, 1970; Gustafson and Hunt, 1975; Sillitoe and Gappe, 1984; Sillitoe, 2010 and others). However, the spatial distribution and petrogenesis of the alteration varies between individual deposits as a function of local structural and lithological controls, as well as depth of magmatic emplacement and magma chemistry. In their early work, Lowell and Guilbert (1970) and Gustafson and Hunt (1975) both acknowledged this variability inherent in porphyry alteration systems, and suggested that their respective models were "variations on a theme" (Gustafson and Hunt, 1975).

The development of distinct alteration assemblages in porphyry Cu systems has been attributed by Gustafson and Hunt (1975) and Sillitoe (2010) to decreasing system temperatures and a downward propagation of the hydrostatic-lithostatic transition, as a product of the solidification of underlying parental magmas. At high temperatures (>350°C), a two-phase saline liquid and vapor are responsible for potassic alteration and mineralization at depth, as well as high-level advanced argillic alteration (Sillitoe, 2010). Below 350°C, the fluid reverts to a single-phase saline liquid and is generates the sericitic and propylitic alteration assemblages (Sillitoe, 2010). However, because fluid temperature at a given location within an active porphyry system is dependent on distance from the heat source (i.e. the porphyry intrusive center), contemporaneous development of multiple alteration assemblages is thought to occur in porphyry systems (Sillitoe, 2010). For example, cooling of fluids migrating outwards from the intrusive center during early stage potassic alteration may generate propylitic alteration of country rocks peripheral to the porphyry intrusive center (Gustafson and Hunt, 1975; Sillitoe, 2010). Nevertheless, Sillitoe (2010) proposed a broad chronology for the evolution of porphyry alteration systems wherein early potassic alteration at depth of the intrusive center grades outward to propylitic (as well as advanced argillic) alteration. As the system cools and the lithostatic-hydrostatic transition collapses inwards, chlorite-sericite or phyllic alteration, and late stage advanced argillic alteration are generated overprinting the earlier potassic and propylitic assemblages. This overprinting (also known as telescoping) of alteration assemblages is also attributed to paleosurface erosion concurrent with the evolution of the hydrothermal alteration system (Sillitoe, 2010).

Previous work on the Black Mountain Kennon and Southeast porphyry systems identified potassic alteration and silicification coincident with the ore zones, defined by a well-developed quartz vein stockwork, quartz flooding and biotite alteration (Waters and

Gonzales, 2005; Waters et al., 2006). These authors identified a halo of pyrite-chloriteepidote-gypsum alteration surrounding the potassically altered mineralized cores. An elongate pyrite alteration halo was also identified around both deposits, extending along a northwest trend for 2.75 km as a series of pyrite-limonite veins (Waters and Gonzales, 2005; Waters et al., 2006; R. Gonzales pers. com., 2008).

7.2.2 Alteration Assemblages at Black Mountain Southeast

Field observations and petrographic work undertaken as part of this study have identified three major alteration assemblages at Black Mountain Southeast: potassic, phyllic and propylitic alteration assemblages, as defined by Meyer and Hemley (1967). Spatial distribution and arrangement of alteration roughly reflects a bull's-eye pattern centered over the stock of EMD, central to the map area (Figs. 3.4 and 7.1). Alteration was assessed petrographically through the following parameters:

- 1. Alteration mineralogy
 - a. Relict primary mineral(s)
 - b. Secondary mineral(s)
- 2. Intensity of alteration (proportion of original mineral altered/replaced by area): none, low (up to one third replaced), moderate (one third to two thirds replaced), high (two thirds to nearly complete replacement), complete.

Potassic Alteration

Potassic alteration crops out at the center of the Black Mountain Southeast map area as a sub-circular halo approximately 150 meters in diameter (Fig. 7.1). It is limited to the EMD plug and some of the bordering PHD diorites at the center of the map area, as well as a small outcrop of PHD approximately 300 meters southeast of the map center (Figs. 3.4 and 7.1). The potassic alteration is associated with an intense quartz vein stockwork and quartz flooding, and is characterized by biotite replacement in EMD and PHD rocks (Figs. 3.4 and 7.1). In slabbed samples of EMD, the quartz stockwork veins have halos of grayish brown biotite up to 2 mm wide, as well complete destruction of primary

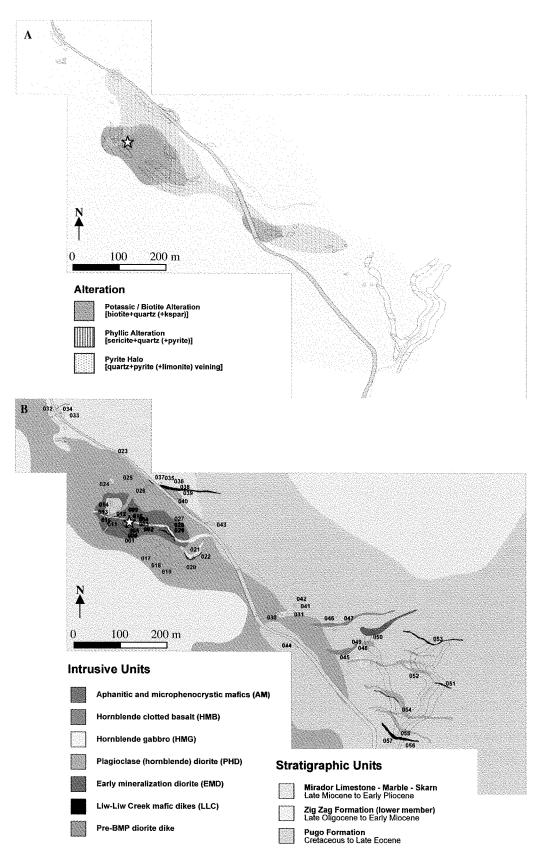


Figure 7.1 – (A) Map of distribution of alteration assemblages at the Black Mountain Southeast. (B) Corresponding lithology map of the Black Mountain Southeast and sample locations. Note the star denoting the inferred ntrusive center in the map area.

igneous textures (Fig. 7.2a). The potassic alteration of EMD rocks is spatially associated with Cu-Au-(Mo) mineralization. Minor amounts of molybdenite are observed within or bordering the quartz veins. Finely disseminated pyrite and chalcopyrite is observed throughout the groundmass as well as small (<2mm) amorphous patches of chrysocolla or malachite (presumably from leaching of copper from chalcopyrite; Fig. 7.2b).

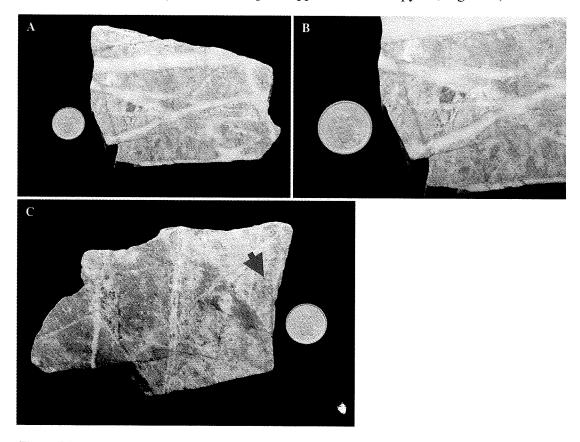



Figure 7.2 • (A) Polished slab of EMD stockwork veining (BA08GS001). Note the distinct orientation of the quartz vein sets. (B) A close up photograph of sample BA08GS001. Note the biotite alteration of EMD rock, denoted by thin brown-yellow quartz vein selvages approximately 5 mm wide. (C) Polished slab of EMD rock (sample BA08GS012). Note the disseminated pyrite and chalcopyrite throughout the sample, as well as a light green-blue copper staining (indicated by the arrow).

The nature of the pervasive potassic alteration assemblage in the central PHD diorites varies considerably. It is present as small ($<25\mu$ m) replacement biotite grains in the groundmass of the rock, as well as moderate to complete biotite replacement of hornblende (Fig. 7.3a-c). Plagioclase grains are not affected (Fig. 7.3d). Small (<1cm diameter) quartz veins observed in some PHD samples display increasingly hornblende destructive biotite alteration proximal to their contacts with the groundmass (Fig. 7.3a)

and e). Many hornblende phenocrysts in contact with, or cut by, the quartz veins have been completely replaced by biotite books (Fig. 7.3e), however, the veins themselves do not contain biotite.






Figure 7.3 - (A) Secondary biotite within the groundmass of PHD [BA08GS018; 10X mag., polarized light]. (B) Partial biotite replacement of a hornblende phenocryst and sericitization of plagioclase feldspar [BA08GS013; 5X mag., plain light]. (C) Complete biotite replacement of an elongate hornblende phenocryst [BA08GS005; 5X mag., plain light]. (D) Unaltered plagioclase feldspar [BA08GS018; 5X mag., polarized light]. (E) Biotite replacement of hornblende phenocryst in contact with a quartz vein [BA08GS018; 5X mag., plain light]. Qtz vein – quartz vein; gm – groundmass; bt – biotite; pl – plagioclase feldspar; hbl – hornblende; ser – sericite.

Propylitic Alteration

Propylitic alteration occurs as a halo around the potassically altered and silicified core of the Black Mountain Southeast porphyry, and extends throughout the map area (Fig. 7.1). It is characterized by epidote veins and replacement, as well as minor chlorite and carbonate replacements and/or veins. Propylitic alteration is not specific to any intrusive phase, and has been identified in samples of PHD and HBC, as well as the pre-BMP diorite dikes, Liw-Liw Creek mafic dikes, Pugo mafic dikes and Mirador/Kennon limestone outcrop associated with the Thanksgiving Skarn (Chapters 2 and 3).

Epidote veins occur proximal to the deposit center, whereas selective replacement of plagioclase by epidote occurs peripheral to Black Mountain. For example, the edge of the potassic alteration halo is characterized by prominent epidote veins (<1cm wide) and moderate to complete epidote replacement of plagioclase and hornblende phenocrysts proximal to the veins (Chapter 3; Figs. 7.1 and 7.4a-c). However, in the more distal Liw-Liw Creek samples, some plagioclase phenocrysts are moderately to completely replaced by epidote (Fig. 7.4d). Epidote was also observed as amorphous, patchy groundmass replacement in samples proximal to the Southeast ore zone (Fig. 7.4e-g). Minor epidote veining was also observed at the northern edge of the map along Kennon Road, and was associated with outcrop and boulders of skarn-style mineralization (the latter of which may have originated from the nearby Thanksgiving Skarn deposit; Figs. 2.2 and 7.1; Callow, 1976).

Minor chlorite replacement of hornblende phenocrysts and carbonate veining occur around the outer edges of the central potassic alteration assemblage (Figs. 7.1, 7.4h and 7.5).

Phyllic Alteration

Phyllic alteration at Black Mountain is present as plagioclase-destructive sericitization. The domain of sericite alteration defines a crescent-shaped halo around (and overlapping with) the central potassic alteration, and extends to the southeast for approximately 700 meters, overlapping the propylitic alteration (Fig. 7.1). Although frequently found near the center of the deposit, quartz-pyrite (+limonite) veins were observed throughout the




Figure 7.4 - (A) Outcrop of BA08GS035 [photo: David Cooke, March 2008] (B) Laser ablation puck of sample BA08GS035. (C) Partial replacement of hornblende by epidote proximal to epidote veining [BA08GS035; 2.5X mag., polarized light]. (D) Epidote selectively replacing plagioclase feldspar in sample BA08GS054 [photo: David Cooke, March 2008]. (E) Selective replacement of plagioclase and groundmass by epidote in sample BA08GS026 [photo: Mike Baker, March 2008]. (F) Epidote replacement of plagioclase feldspar and groundmass [BA08GS026; 2.5X mag., polarized light]. (G) Patchy replacement of groundmass and plagioclase in sample BA08GS036 [photo: David Cooke, March 2008]. (H) Minor chlorite replacement of hornblende [BA08GS025; 5X mag., polarized light]. Epi vein – epidote vein; carb vein - carbonate vein; gm – groundmass; chl – chlorite; pl – plagioclase feldspar; hbl – hornblende.

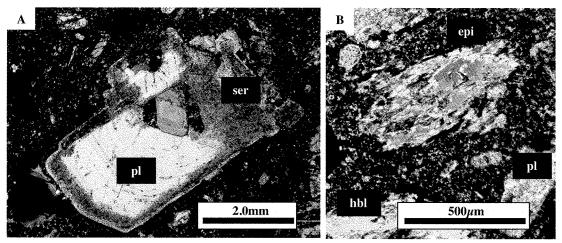


Figure 7.5 - (A) Chlorite replacement of groundmass [BA08GS025; 20X mag., plain light]. (B) Carbonate vein crosscutting a plagioclase feldspar phenocryst and groundmass [BA08GS025; 5X mag., polarized light]. Carb vein - carbonate vein; gm – groundmass; chl – chlorite; pl – plagioclase feldspar.

map area, beyond the extent of identified sericitic alteration. For example, weathering of east-trending quartz-pyrite (+limonite) veins within the central PHD rocks has resulted in rust-colored surfaces visually similar to E-trending quartz-pyrite sheet veins observed along Liw-Liw Creek (Figs. 7.1; 7.6a and b). Sericitic alteration is also present in centrally located outcrops of PHD and HMG.

Sericitic alteration varies from incipient to complete replacement of plagioclase feldspar phenocrysts (Fig. 7.6c and d). There is clear no pattern defined by complete versus weak sericitization, as intensity can vary within individual laser ablation pucks. Individual samples contain plagioclase phenocrysts that reflect the full range of sericitization, from weak to complete (Fig. 7.6e and f).

Quartz-pyrite (+limonite) veins are thin (<10cm diameter), generally E-trending features randomly spaced across the map area. However, one outcrop at the base of a large landslide in the southeastern portion of the map area contained a high concentration of closely spaced quartz-pyrite veins (Fig. 7.6g). Although not found in the outcrop, fragments of coarse, euhedral quartz-pyrite veins were found on the ground nearby (Fig. 7.6h).

7.2.3 Spatial and Temporal Implications

Although individual alteration zones are clearly definable over the map area, some overlap between potassic, propylitic and sericitic assemblages occurs near the margins of




Figure 7.6 - (a) Quartz-pyrite (+limonite) veining in PHD diorite [photo: Mike Baker, March 2008] (b) Quartz-pyrite (limonite) vein in Pugo Formation up Liw-Liw Creek [photo: David Cooke, March 2008]. (c) Minor sericite replacement of phenocrystic plagioclase feldspar [BA08GS0019; 2.5X mag., polarized light]. (d) Complete replacement of plagioclase feldspar by sericite [BA08GS026; 5X mag., polarized light]. (e) Unaltered, fresh plagioclase phenocryst [BA08GS040; 2.5X mag., polarized light]. (f) Moderate sericite alteration of plagioclase felspar [BA08GS040; 5X mag., polarized light]. (g) Closely spaced quartz-pyrite veining within sample BA08GS048 [photo: David Cooke, March 2008]. Pl – plagioclase feldspar; hbl – hornblende; ser – sericite.




Figure 7.7 - (a) Sericitization of plagioclase feldspar phenocrysts [BA08GS023; 2.5X mag., polarized light] and (b) replacement of hornblende microphenocryst by epidote [BA08GS023; 10X mag., polarized light]. Pl – plagioclase feldspar; hbl – hornblende; epi - epidote; ser - sericite.

the central potassic alteration halo (Fig. 7.1). For example, a PHD dike approximately 50 meters to the west-northwest of the map center has undergone incipient to complete replacement of hornblende by biotite, but also exhibits moderate sericitization of associated plagioclase phenocrysts (Fig. 7.3b). Similarly, an outcrop of PHD, 170 meters north of the map center exhibits moderate sericitization of plagioclase rims and moderate to complete selective epidote replacement of hornblende phenocrysts (Fig. 7.7a and b). There is no detectable overlap between the propylitic and potassic alteration zones.

Spatial association between the Black Mountain Southeast intrusive phases (Chapter 3) and alteration zonation varies by alteration type. The propylitic alteration assemblage and the quartz-pyrite (+limonite) veins are observed throughout the Black Mountain Southeast map area (Fig. 7.1), and do not appear to have a direct spatial correlation with any specific intrusive phase. In contrast, potassic alteration is spatially correlated with and restricted to the vicinity of dikes and plugs of EMD and PHD at the center of the map area (Figs. 3.4 and 7.1). Texturally destructive biotite alteration and quartz stockwork veining and flooding is confined to the EMD plug (Figs. 3.4 and 7.1). Domains of less intense potassic alteration (including moderate biotite replacement and thinner, less visually prominent quartz veins) occur in PHD plugs and dikes (Figs. 3.4 and 7.1). This suggests a correlation between the level of potassic alteration and the intensity of quartz veining, as is common at most porphyry Cu deposits (e.g., Titley, 1982).

Sericite alteration has only affected plugs and dikes of EMD and PHD at the center of the map area. Whereas the PHD dikes that cut the EMD plug have been both potassically and sericitically altered, the HMG dikes that cut EMD rocks contain only sericitic alteration. Despite its amorphous distribution within the map area, the clear NW-trend of the sericite alteration domain indicates a structural control.

The spatial association of alteration with intrusive phases provides info as to the timing of alteration events with respect to each other and emplacement of the intrusive phases (Chapters 3 and 4). The occurrence of well-developed quartz stockwork veining and texturally destructive biotite replacement and quartz flooding only in the EMD suggests that peak potassic alteration followed the emplacement of the EMD stock, but mostly preceded the emplacement of the PHD. In particular, the formation of the observed quartz vein set orientations unique to the EMD plug requires brittle fracturing of the plug, and thus implies that quenching of the diorite magma occurred prior to potassic alteration. Conversely, the less advanced biotite replacement and less developed quartz veining (without preferred orientations) of the PHD rocks, suggests that their emplacement coincided with a later, weaker potassic alteration event. The absence of potassic alteration and the presence of sericitization within the HMG dikes suggests that the dikes were emplaced after the potassic alteration event, but prior to or during phyllic alteration (Fig. 7.1). Consequently, potassic and phyllic alteration of the BMPSE can be viewed as temporally separate events, with the potassic event preceding (and being overprinted by) the phyllic event. This is typical of porphyry Cu-Au deposits (e.g., Wilson et al., 2003; Hedenquist et al., 1998).

The relative timing of the propylitic alteration at Black Mountain Southeast is not easy to constrain. Spatially, the propylitic assemblage does not correlate with any specific intrusive phase and does not appear to have a strong structural control on its distribution. However, there is no observable overlap between the propylitic and potassic alteration zones, perhaps suggesting contemporaneous formation (unlike the later stage phyllic alteration assemblage). The pervasive quartz-pyrite (+limonite) veins cut through nearly all rock and alteration types, implying that they are a late stage feature of the Black Mountain Porphyry Southeast system.

7.2.4 Summary

The alteration zones identified within the Black Mountain Southeast map area (potassic, propylitic and phyllic) and their respective spatial distribution and relative timing are broadly consistent with other models of porphyry alteration systems (Gustafson and Hunt, 1975; Hedenquist et al., 1998; Wilson et al., 2003; Lickfold et al., 2003; Sillitoe, 2010) as well as previous observations made for the Black Mountain Kennon and Southeast orebodies (Sillitoe and Gappe, 1984; Waters and Gonzales, 2005; Waters et al., 2006). The restriction of potassic alteration to the first two intrusive phases (as well as overprinting by other alteration assemblages) implies that it developed early in the evolution of the Black Mountain Southeast alteration system. Although the timing of propylitic alteration at Black Mountain is not well defined, its existence outside of the intrusive center and the lack of overlap with the potassic alteration assemblage suggests simultaneous formation of propylitic and potassic alteration assemblages (Gustafson and Hunt, 1975; Sillitoe, 2010). Similarly, the weak "zoning" of epidote morphology away from the intrusive center is in agreement with the proposed decrease of the thermal gradient outboard of the intrusive center, and the resultant changes in alteration assemblages (Gustafson and Hunt, 1975; Bowman, 1987; Sillitoe, 2010). The observed late-stage overprinting of potassic and propylitic assemblages by structurally-controlled phyllic alteration is similar to what has been observed at many other porphyry deposits (e.g., Gustafson and Hunt, 1975), and signifies late stage alteration of the Black Mountain system, following potassic and propylitic alteration, and mineralization.

7.3 Whole Rock and Mineral Geochemistry

The AMIRA P765 project (concluded in 2006) investigated the application of alteration mineral chemistry as determined by laser ablation inductively coupled plasma mass spectrometry analysis (LA-ICPMS) in the exploration and targeting of porphyry copper-gold-molybdenum systems (Cooke et al., 2006). Trace elements in epidote were found to vary systematically with respect to proximity to porphyry centers, and also had potential to discriminate between fertile and infertile porphyry systems (Cooke et al., 2006). Research in the Baguio mineral district focused on epidote geochemistry from the propylitic alteration halos of three porphyry systems (Black Mountain, Nugget Hill and

Ampucao), one skarn deposit (Mexico) and one epithermal vein system (Acupan; Chapter 2). Cooke et al. (2006) noted systematic variations in the maximum concentrations of trace elements in epidote relative to the distance from the deposit center. The trace elements examined were subdivided into three groups based on their behavior in epidote:

- 1. The highest Cu, Zn, Sn and Mo abundances were found in epidote from inside pyrite halos, though the levels were frequently below the corresponding bulk rock composition.
- 2. Maximum rare earth element (e.g., La, Y, Zr and Sr) abundances were identified adjacent to the pyrite halo with values up to an order of magnitude greater than whole rock compositions
- 3. Peak As, Sb, Pb and U occurred outside the pyrite halos with values up to an order of magnitude higher than whole rock compositions

The enrichment of REE, As, Sb, Pb and U in epidote outboard of the pyritic halo was interpreted to represent amplification of the signature of porphyry-related hydrothermal alteration, potentially allowing for the detection of porphyry systems for kilometers outside of the areas of obvious mineralization (Cooke et al., 2006). In addition, the magnitude of these geochemical signals was correlated to intensity of mineralization. For example, weakly mineralized systems such as the Mexico prospect (Chapter 2) displayed weak amplification of the geochemical zoning (Cooke et al., 2006).

In order to confirm whether epidote chemistry is a viable tool in porphyry Cu-Au-Mo exploration and targeting, spatial variations in epidote trace element chemistry defined by the P765 project (Cooke et al., 2006) are tested here through a detailed appraisal of host rock controls on epidote chemistry at Black Mountain Southeast. Specifically, epidote trace element chemistry is compared to whole rock geochemistry and primary phenocryst compositions from the same samples collected from the propylitic halo to the Black Mountain Southeast ore zone to determine the controls (if any) host rock geochemistry exerts on epidote trace element compositions.

7.3.1 Previous Research

Previous research on the variability of epidote chemistry within hydrothermal systems has focused predominantly on Fe³⁺-Al³⁺ substitution-driven compositional zoning within

individual phenocrysts and did not explore any relationships between trace element variability (e.g., Shikazono, 1984; Arnason and Bird, 1992; Arnason et al., 1993). Arnason et al. (1993) focused on thermodynamic controls of major element variability in the epidote of hydrothermal and low-pressure regional metamorphic environments. Most of their work involved the fluctuation of thermodynamic variables during epidote growth, which caused compositional zonation of Fe and Al. Although they noted that Fe³⁺ and Al³⁺ substitution in epidote is a complex function of many variables (temperature, pressure, oxygen fugacity, mineral assemblage, bulk rock composition and fluid chemistry), Arnason et al. (1993) stressed the controls of bulk rock composition and fluid composition on the formation and major element compositional zonation of secondary epidote. They reported that experimental studies by Liou (1973) and Holdaway (1972) implied a positive correlation between synthesized epidote Fe_2O_3/Al_2O_3 ratios and starting material compositions. Similarly, Shikazono (1984) noted a positive correlation between bulk rock and epidote Fe_2O_3 content through a compilation of data from active and extinct hydrothermal systems. Arnason and Bird (1992) further emphasized the controls of bulk rock major element composition on epidote chemistry in their comparison of epidote crystal zonation within different host rock types. Specifically, they noted that alteration in basalt-hosted hydrothermal systems resulted in the replacement of plagioclase phenocrysts by epidote with Al-rich rims and Fe-rich cores. However, calcareous sediment-hosted systems resulted in epidote replacement of calcite cement, wherein rims were Fe-rich and cores were Al-rich (Arnason and Bird, 1992).

Published work on the controls of epidote trace element content in porphyry and related hydrothermal systems is scarce. Though not a study of porphyry hydrothermal systems, Spieler et al. (2003) analyzed and compared the trace element chemistry of epidote, bulk rock and brines of the active, sediment-hosted Salton Sea geothermal system, California. They reported that epidote Sr and REE content did not correlate with any monitored variable during the study (depth, bulk rock composition and brine composition). Spieler et al. (2003) noted an increase in bulk rock Sr content at depths below 2000 meters from the surface within the system, and average brine concentrations roughly equivalent to maximum bulk rock compositions (~450ppm). In contrast, epidote Sr displayed no systematic relationship with brine Sr, bulk rock Sr or depth, with values

ranging from ~450ppm to nearly 6000ppm (Spieler et al., 2003). No correlation between epidote Sr and major elements (such as Fe) was identified, and individual REEs (e.g., La and Yb) varied independently of one another (Spieler et al., 2003). This research suggests that while there is a distinct control of host rock geochemistry on the major element content of alteration epidote, trace element contents appear to be a unique function of the hydrothermal system, bearing no relation to host rock composition or even the major element compositions of epidote.

The research conducted by AMIRA P765 indirectly addressed the possibility of the host rock exerting a geochemical control on epidote. In their assessment of spatial zoning of epidote trace element compositions, Cooke et al. (2006) compared epidote and corresponding whole rock compositions to highlight the hypogene geochemical dispersion halo around Black Mountain. For example, REE, As, Sb, Pb and U concentrations of epidote adjacent to and outside of the pyritic alteration halos were up to an order of magnitude greater than levels detected in bulk rock compositions. This is a feature that extends outboard of mineralization for up to four kilometers (Cooke et al., 2006). As well, enrichment of Cu, Zn, Sn and Mo within epidote from pyritic alteration halos was below the levels detected in bulk rock samples. Though not the primary intention of the comparison, the lack of a consistent correlation between epidote and the bulk composition of the rock in which it forms as a secondary mineral, broadly suggests no control of whole rock geochemistry on epidote trace element compositions, concurrent with the findings of Spieler et al. (2003).

7.3.2 Methodology and Techniques

The control of host rock geochemistry on epidote trace element composition was examined on two levels, each of which reflects a different scale of interaction between host rock and the altering fluids. Similar to the approaches of Spieler et al. (2003) and Cooke et al. (2006), the comparison of epidote trace element geochemistry and corresponding bulk rock geochemistry constitutes examination on a whole rock sample scale. This level of study provides insight into the interaction between altering fluids and host rocks, and examines the overall potential for scavenging of elements from all components of the host rock (phenocrysts and groundmass). Analytical work for this study was similar to that of Cooke et al. (2006), and was performed exclusively at the University of Tasmania. A laser ablation inductively-coupled plasma mass spectrometry (LA-ICMPS) study was conducted on epidote from 15 Black Mountain samples (12 collected during the 2008 field season, and three collected during P765A). A total of 282 individual point analyses were produced (an additional 15 were discarded as either poor analyses or not epidote), detailing the relative concentrations of 35 elements in each analysis. Quantification of the relative concentrations was determined using stoichiometric calcium from corresponding electron microprobe (EMP) spot analyses (methodology in Appendix 1.5). Detailed analytical procedures for the use of the LA-ICPMS can be found in Appendix 1.6. Corresponding whole rock geochemical data for each sample was reported in Chapter 5. The new LA-ICPMS epidote trace element data was supplemented with the epidote and whole rock data generated from samples at Black Mountain during P765, for a combined total of 579 spot analyses from 31 samples (Appendix 2.6).

As previously noted (Section 7.2), epidote was observed as a preferential replacement phase for plagioclase phenocrysts (and to a lesser extent, hornblende) in many of the more distal plagioclase-phyric host rocks of Black Mountain (Chapter 3). Investigation of this fluid-phenocryst interaction requires a smaller, grain scale level of geochemical observation. Two methods were utilized for this section of the study: a comparison of epidote trace element chemistry with the compositions of the dominant phenocrysts in the host rocks (plagioclase and hornblende), and grain mapping. Plagioclase and hornblende phenocrysts were analyzed for their trace element concentrations through the same process described above for epidote: LA-ICPMS quantified by EMP analyses. Stoichiometric Al was used as the internal standard for plagioclase, whereas Ca was used for hornblende. A total of 204 spot analyses were used for plagioclase from 15 samples, and 141 analyses for hornblende from 11 samples.

LA-ICPMS grain mapping techniques (Appendix 1.6) were used to generate color gradient maps of variably epidote-altered phenocrysts and groundmass from five samples, for a total of eight grain maps. This technique facilitates the analysis of trace element remobilization and scavenging on the scale of individual crystals by highlighting areas of low-to-high concentrations of a given element. With the maps, it is possible to

identify enrichment and depletion halos within and around propylitic epidote of varying morphologies, and if present, confirm localized remobilization of trace elements. Similar to the raw LA-ICPMS data, the color-graded values for the grain maps are not quantitative measurements, and are shown in counts per minute. Individual laser ablation spot analyses (quantified by stoichiometric EMP data) within the grain map areas were used to provide a quantifiable reference value.

Due to the nature of LA-ICPMS data reduction, some element concentrations for certain spot analyses were below the detection limit (i.e., BDL) of the machine for those particular elements. The treatment of BDL data in the context of this thesis reflects the observations of Cooke et al. (2006) in that emphasis is placed on examination of *maximum* trace element concentrations in propylitic epidote. To this end, BDL data is not incorporated in the representation or discussion of the findings herein. However, as LA-ICPMS data is utilized differently throughout the investigation of host rock geochemical controls on propylitic epidote (for example, within whole rock sample scale and the grain scale methodology), a brief discussion and justification for the treatment of BDL data in each context is presented at the beginning of each subsection.

7.3. Geochemical Zonation Defined by Epidote Geochemistry

The first step in the investigation of epidote geochemical vectors was to test if the new samples from the Black Mountain Southeast area did in fact display the zonation pattern determined previously around Black Mountain by analysis of epidote trace element geochemistry (Cooke et al., 2006). To do this, an artificial center point was established on the Black Mountain Southeast alteration map (Fig. 7.1), and a traverse line was projected over it (Fig. 7.8). The traverse line extends northwest through the length of the map area, with a dogleg northward up Liw-Liw Creek towards the Nugget Hill porphyry prospect (Chapter 2). The locations of whole rock and analyzed epidote samples were marked on the map and projected perpendicularly onto the traverse line, yielding a

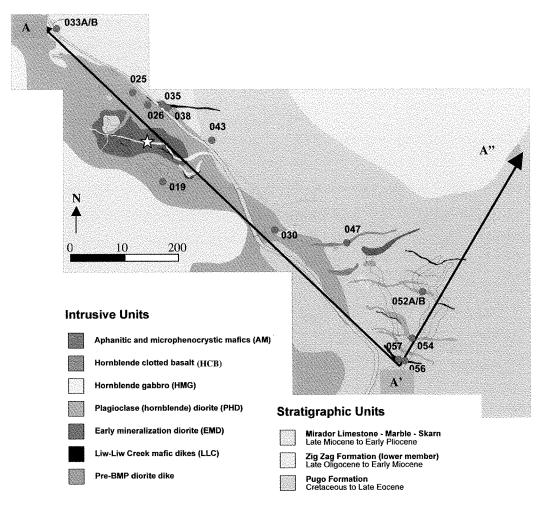


Figure 7.8 – New sample locations along a traverse line (A-A' and A'-A'') for analyzed epidote and primary phenocrysts for this thesis.

broadly linear spatial distribution across the map area. This traverse line was then used as an "X-axis" to display geochemical variability across the deposit area. Rugged topography and active landslides limited sampling to rocks exposed in creek valleys, thus broadly determining the orientation of the traverse line.

Epidote morphologies for the new Black Mountain Southeast samples were subdivided into three groups based on field observations as well as hand sample descriptions: seven samples contained replacement epidote, two samples contained epidote associated with pervasive skarn-type mineralization and alteration, and three samples contained vein-type epidote (Appendix 2.6). This new data was then combined with previously collected epidote trace element data to extend the dogleg up Liw-Liw Creek an additional 1000 meters towards Nugget Hill.

The treatment of the BDL LA-ICPMS data for this portion of the study reflects the approach of Cooke et al. (2006): only data above BDL was plotted, so as to highlight the zonation of maximum epidote trace element values.

Results

The spatial variations of trace element compositions of epidote from the Black Mountain Southeast porphyry system are displayed in Figures 7.9 and 7.10. Of the first element group identified by Cooke et al. (2006), Zn, Sn and Cu are very weakly elevated in epidote from inside the pyrite halo (Fig. 7.9a-c). However, the highest Mo concentrations in epidote occur outside the pyrite halo (Fig. 7.9d). Absolute concentrations of Zn, Cu and Mo are generally lower than the corresponding whole rock values, but Sn in epidote is equivalent to or higher than the whole rock values (Appendix 2.6). La, Y and Zr are all enriched in epidote adjacent to, but outside the Black Mountain pyrite halo (Fig. 7.9e-g). Both La and Y are significantly higher in epidote than their corresponding whole rock samples across the deposit, but Zr contents of epidote only exceed whole rock adjacent to the pyrite halo (Fig. 7.9g; Appendix 2.6). Strontium is similarly elevated in epidote at the edges of the Black Mountain pyrite halo, however the maximum Sr values occur outside the pyrite halo in both vein- and replacement-type epidote (Fig. 7.9h). The Sr content of epidote exceeds that of corresponding whole rock samples throughout the map area (Appendix 2.6). Outside the pyrite halo, both vein- and replacement-type epidote are enriched in As, Pb and Sb, with values greater than the corresponding whole rock (Fig. 7.10a-c; Appendix 2.6). However, vein epidote is similarly enriched in Pb within the potassic alteration halo (Fig. 7.9b). The single area of skarn-related epidote (along the traverse at -307 meters) does not conform to the observations above: despite its location within the pyrite halo, it is enriched in U and Sn (and Bi to a lesser degree), and depleted in Pb and As (Figs. 7.9b and 7.10a, b, d, e).

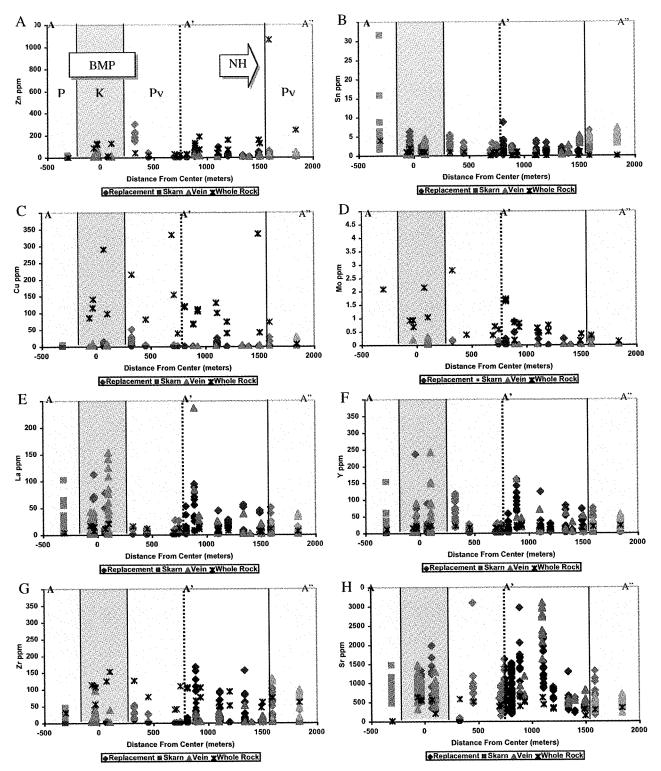
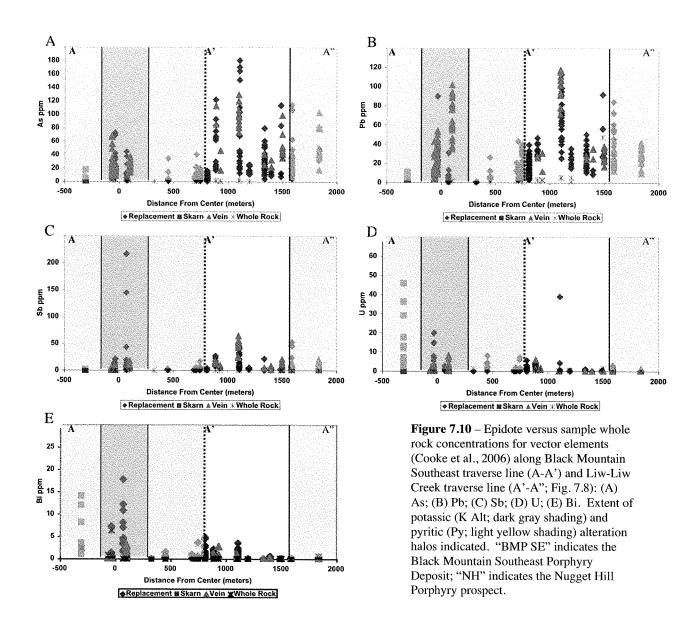


Figure 7.9 – Epidote versus sample whole rock concentrations for vector elements (Cooke et al., 2006) along Black Mountain Southeast traverse line (A-A') and Liw-Liw Creek traverse line (A'-A"; Fig. 7.8): (A) Zn; (B) Sn; (C) Cu; (D) Mo; (E) La; (F) Y; (G) Zr; (H) Sr. Extent of potassic (K Alt; dark gray shading) and pyritic (Py; light yellow shading) alteration halos indicated. "BMP SE" indicates the Black Mountain Southeast Porphyry Deposit; "NH" indicates the Nugget Hill Porphyry prospect.



Discussion

The substitution of trace elements in epidote around Black Mountain Southeast mostly conforms to the spatial relationships outlined by Cooke et al. (2006). Deviations were only noted in the skarn-type epidote, and also due to unexpectedly high epidote Sn values throughout the map area. Nevertheless, the verification of spatially variable epidote trace element concentrations similar to those observed by Cooke et al. (2006), suggests that the Black Mountain Southeast is a valid locality to examine the controls of bulk rock chemistry on propylitic epidote trace element composition.

7.3.4 Epidote and Whole Rock Chemistry

A map of all epidote sample locations can be viewed in Figure 7.8. The 580 spot analyses (Appendix 2.6) have been reduced to sample mean averages in order to more easily compare the epidote chemistry with the corresponding whole rock chemistry of individual samples. The averages are shown alongside the corresponding whole rock geochemical data in Table 7.1. Averages for a given sample were calculated using the mean value of epidote spot analyses that registered above the detection limit of the LA-

Sample #	353226	353230	354019	354510	355193	355194	355195	355198	814487	354554	814495	353227	353229	354511	354555	354562	814485	814489	821173
Date Collected	2006	2006	2006	2006	2006	2006	2006	2006	2006	2006	2006	2006	2006 vein	2006 vein	2006 vein	2006 vein	2006 vein	2006 vein	2006 vein
Epidote Type	rep	rep	rep andesite	rep andesite	rep basalt	rep bas-	rep basalt	rep basalt	rep basalt	skarn	skarn basalt	vein basalt	basalt	bas-	dacite	dacite	dacite	basalt	lms
Host Rock	basalt	basalt	andesne	andesite	pasan	andesite	oasan	oasan	Dasan		Dasan	oasan	Dasan	andesite	uacht	uaciic	Gacine	basun	
Epidote Avg (ppm) Zn	17.0	28.3	42.8	19.5	22.2	7.6	12.1	20.5	23.1	67.6	19.7	10.2	18.3	9,9	7.8	8.3	15.4	23.9	50.2
Sn	1.0	28.5	5.2	1.8	1.1	1.4	0.9	1.4	3.6	2.0	1.3	0.4	0.5	1.6	4.8	5.9	4.5	5.1	5.7
Cu		0.0	0.4	16.9	0.0	0.0	0.0	0.8	0.4	0.1	1.7	5.8	0.1	2.3	0.0	104.8	0.0	2.4	0.0
Mo	0.1	0.2	0.0	0.3	0.0	0.0	0.0	0.0	0.1	0.0	0.0	0.0	0.0	0.0	0.0	0.0	0.0	0.0	0.2
La	118.3	67.0 97.7	665.3 112.7	68.5 75.1	25.5 42.6	1.0 9.9	8.1 16.4	21.3 12.1	12.5 23.8	0.7	0.5 6.4	6.3 17.4	31.1 32.1	13.0 21.2	11.5 5.6	30.2 44.9	7.8 17.9	10.5 25.8	11.9 35.2
Y Zr	88.7 19.9	59.3	147.7	4.1	42.0	9.9 0.9	25.2	1.1	23.8 34.4	19.3	35.5	10.7	4.8	1.7	9.7	18.1	8.8	35.7	11.3
Sr	1493.8	1422.7	1522.1	682.3	386.4	424.1	490.0	798.5	502.4	815.4	769.2	2602.2	939.8	505.6	1051.5	1708.6	560.2	510.2	569.3
As	81.3	62.9	18.7	4.1	54.3	17.7	31.2	17.1	29.2	18.7	6.0	98.7	31.7	6.1	15.7	8.8	53.1	55.9	70.9
Pb	64.5	33.4	63.9	7.2	50.4	17.1	27.1	23.2	31.4 7.1	3.6 10.1	6.5 2.7	98.8 44.0	21.2 7.5	4.6 1.1	6.4 4.2	5.0 1.9	28.9 10.5	27.5 9.3	27.0 5.6
Sb U	16.3 2.2	14.2 3.2	4.4 21.8	1.9 1.1	2.0 0.3	3.0 0.0	2.5 0.3	3.2 0.3	0.8	2.4	0.8	44.0	1.4	0.4	4.2	5.3	0.6	0.7	0.8
Bi	1.3	0.9	1.3	0.3	0.0	0.3	0.0	0.0	0.1	3.0	1.0	0.4	1.8	0.0	2.1	1.1	0.0	0.2	0.5
Whole Rock (ppm)																			
Zn	81.9	110.2	98.8	39.5	157.3	177.5	518.1	159.3	1064.4	37.4	37.2	42.0	73.3	109.7	4.5	13.5	128.9	247.8	427.9
Sn	0.5 99.7	0.5 68.3	0.5 217.0	0.5	0.5 336.3	0.5 32.4	0.5 15.4	1.0 39.8	0.5 72.8	0.5 4.0	0.5 4.1	0.5 129.8	0.5 111.0	0.5 35.2	0.5 16.6	0.5 5.2	1.0 41.4	0.5 7.0	0.5 60.5
Cu Mo	99.7	0.8	217.0	1.7	0.2	0.7	0.1	0.7	0.4	65.8	1.4	0.6	0.7	0.4	0.7	10.6	0.4	0.1	1.8
La	6.5	8.7	16.9	13.2	5.8	4.1	6.0	12.5	11.6	9.7	4.1	8.6	10.9	12.1	10.2	14.3	6.8	7.0	8.6
Y	19.5	23.7	16.3	17.6	16.4	32.1	17.7	22.3	20.1	15.6	9.5	22.1	22.0	15.2	5.5	17.5	31.8	23.2	25.8
Zr	48.8	66.5	106.6 636.2	100.5 428.2	46.1 313.2	79.5 170.5	55.4 192.0	93.3 327.2	75.3 300.9	72.4 134.7	36.5 447.8	59.2 619.6	76.8 529.6	85.2 447.9	95.9 221.3	141.8 899.6	62.3 147.6	61.6 347.7	56.3 330.2
Sr As	438.3 2.9	646.9 2.2	030.2	428.2	10.3	36.0	6,1	0.3	22.9	1.0	0.8	1.3	0.8	3.8	0.3	0.7	34.8	52.0	14.9
Pb	5.4	3.2	1.6	1.9	47.3	10.6	129.6	4.9	60.0	1.3	1.3	4.9	2.9	2.8	0.8	1.4	27.6	15.3	101.4
Sb	0.1	0.2	0.0	0.1	0.1	0.7	0.4	0.1	0.3	0.1	0.1	0.1	0.1	0.1	0.0	0.2	0.3	0.5	0.5
U Bi	0.4 0.0	0.4 0.1	1.5 0.0	0.9 0.6	0.5 0.1	0.2 0.2	0.4 0.2	0.8 0.0	0.7	1.9 0.1	1.8 0.1	0.4 0.0	0.7	0.9 0.6	1.9 0.0	1.4 0.2	1.6 0.1	0.5 0.7	0.6 0.2
Plagioclase Avg (p Zn	pm) 10.5		3.3	11.5			79.8												
Sn	0.6		1.0	4.8			0.8												
Cu	0.7 0.0			95.0 5.5			1.1 0.1												
Mo La	0.0		4.4	2.0			4.4												
Ŷ	0.7		0.1	0.7			5.8												
Zr	2.1		0.2	15.0			7.0												
Sr	788.7		1321.9	965.5 1.7			302.8 3.2												
As Pb	2.3 2.5		5.4	4.5			3.6												
Sb	0.2		0.3	1.4			2.1												
U	0.0 0.0		0.0	0.2 0.1			0.1												
Bi				0.1			0.0												
Hornblende Avg (j			082.0																
Zu Sn	39.2 1.3		253.2 2.8																
Cu	3.4		24.4																
Mo			0.3																
La	1.2		8.4																
Y Zr	16.6 19.0		42.8 36.9																
Zr Sr	272.2		50.9 87.0																
As			1.7																
Pb	0.5		6.1																
Sb	0.2		0.5 0.1																
U Bi	0.0 0.0		0.1																
וע	0.0		0.0																

Table 7.1 - Mean average of pathfinder element concentrations in epidote, and plagioclase feldspar and hornblende phenocrysts for individual samples and their corresponding whole rock values. ("rep" indicates replacement-type epidote.)

Table 7.1 continued

Sample #	BA08GS019	BA08GS038	BA08GS047	BA08GS052A	BA08GS052B	BA08GS054	BA08GS057	BA08GS033A	BA08GS033B	BA08GS026	BA08GS035	BA08GS043
Date Collected	2008	2008	2008	2008	2008	2008	2008	2008	2008	2008	2008	2008
Epidote Type Host Rock	rep	rep	rep	rep	rep	тер	rep	skarn	skarn	vein	vein	vein
HOST KOCK	andesite	bas-andesite	basah	bas-andesite	bas-andesite	andesite	basalt	andesite	andesite	bas-andesite	bas-andesite	andesite
Epidote Avg (ppm)												
Za Sn	1.9	19.2	8.6	2.4	3.0	3.6	6.7	7.0	8.5	10.1	18.1	7.2
Cu	1.4 20.8	1.8 2.0	1.6	0.9	1.5	1.1	1.0	8.7	4.6	0.4	1.0	2.3
Mo	20.8	2.0	2.4	2.2 0.1	0.7	0.6 0.1	0.8	16.5	1.6	5.6		1.7
La	17.2	84.8	3.6	5.2	7.4	5.9	1.0	30.7	71.1	7.8	0.2 8.8	0.1 45.4
Ŷ	19.2	46.6	12.2	3.4	5.0	3.5	2.2	21.5	50.6	0.6	0.0 16.8	43.4
Zr	1.4	9.9	4.0	0.9	1.8	0.5	0.4	7.4	27.2	1.0	8.9	2.5
Sr	1011.8	1241.2	1028.2	681.6	847.3	773.9	595.9	888.8	839.5	910.2	827.2	719.9
As	15.9	18.6	7.9	3.6	5.1	7.3	6.3	5.3	3.1	27.0	16.8	23.6
Pb	6.3	45.4	8.0	12.5	17.6	19.5	16.9	6.1	3.7	14.9	32.1	68.3
Sb	42.0	20.5	0.9	0.7	1.1	2.6	1.0	1.1	0.7	2.5	2.8	8.8
U	1.1	13.9	2.6	0.5	0.5	1.0	0.3	13.4	14.1	0.2	0.8	2.6
Bi	6.8	0.6	0.6	0.5	0.9	0.3	0.6	4.1	4.8	0.1	0.3	1.0
Whole Rock (ppm)												
Zn	15.2	117.4	19.7	30.6	30.6	22.6	31.9	10000.0	10000.0	86.6	127.6	128.5
Sn Cu	1.0	1.0	1.0	1.0	1.0	1.0		4.0	4.0	1.0	2.0	1.0
Cu Mo	290.7 2.2	141.1 0.7	81.3 0.4	119.0	119.0	39.2	333.8	1631.1	1631.1	85.3	115.6	97.9
La	11.3	14.9	11.2	1.7	1.7	0.6 12.7	0.4 5.1	2.1	2.1 3.8	0.9	0.9	1.0
Y	11.5	14.9	16.7	17.4	17.4	12.7	5.1 16.1		3.8 11.9	17.1 15.6	7.7 21.9	21.0 23.0
2r	124.9	107.4	78.6	106.4	106.4	109.6	39.8	30.7	30.7	114.1	21.9 56.6	153.6
Sr	558.9	545.8	515.4	549,4	549.4	558.7	387.5	13.7	13.7	636.2	574.6	209.1
As	0.5	2.0		0.4	0.4	0.6	0.7	9.3	9.3	1.8	3.8	1.3
Pb	0.4	4.2	0.5	2.5	2.5	0.8	1.7	4.1	4.1	5.6	3.2	1.7
Sb	0.1	0.2	0.0	0.1	0.1	0.3	0.1	0.3	0.3	0.2	0.3	0.2
U	1.0	1.4	0.8	1.0	1.0	1.0	0.3	2.7	2.7	1.4	0.6	1.8
Bi	0.0	0.8	0.0	0.1	0.1	0.2	0.8	2.4	2.4	0.9	6.4	0.1
Plagioclase Avg (pp												
Zn	3.1	22.3	7.4	4.1	5.0	5.5	10.3	6.5	5.4	7.5		
Sn Cu	0.7	0.3	1.0	0.2	0.2	0.3		0.6		0.6		
Mo	12.1 0.3	9.1	2.5	1.8	0.9	1.9	5.9	6.3	1.4			
La	4.4	0.5 4.3	2.5	0.1 2.6	0.0 3.1	0.1 5.5	1.8	0.3 4.5	8.9	3.9		
Y	0.1	0.3	2.7	0.5	0.3	2.0	1.5	4.3	6.9 0.4	0.1		
Zr	10,5	4.2	72.2	2.7	5.5	48.8	0.5	7.5	1.0	0.2		
Sr	1147.6	1329.7	800.9	962.2	1065.8	1113.1	562.4	1095.4	1136.7	1305.3		
As		1.3		1.1	0.9	2.1	1.8			2.2		
Pb	3.6	6.4	1.3	3.3	3.5	4.9	2.1	4.5	4.4	6.0		
Sb		0.3		0.2	0.3	0.4	0.5			0.6		
U Bi	0.1 0.1	0.1	1.0	0.1	0.1 0.0	0.6 0.0	0.2 0.1	0.3 0.0	0.0	0.1 0.1		
								010		0.1		
Hornblende Avg (pj Zn	m)	265.1	75.0				54.1	211.5	194.3	190.5	82.9	
Sn		1.6	1.2				1.7	2.6	1.9	2.3	1.0	
Cu		5.4	3.1				0.9	4.0	21.6	0.9	3.4	
Mo		0.1					0.1	0.2	0.2			
La		9.1	1.5				0.5	10,1	8.4	9.6	0.5	
Y		25.7	18.8				14.3	61.6	47.7	36.8	12.8	
Zr		23.7	25.3				9.9	44.4	62.0	28.1	8.5	
Sr		208.3	242.4				198.0	57.1	88.7	56.6	203.3	
As Pb		2.3 4.9	0.8				0.5	0.0	1.1	1.0	1.5	
Sb		4.9	0.8				0.5	0.9 0.1	3.3 0.3	1.0	0.4	
U		0.9	0.0					0.0	0.3	0.2 0.0	0.3 0.0	
Bi		0.1	0.0				0.0	0.0	0.1	0.0	0.0	
			5.0		****		0.0	0.0	0.1	0.0	0.0	

ICPMS. This methodology was preferred over a cumulative approach (a mean average of all epidote analyses for a given sample, including BDL values set to either 0.00 or the respective detection limit) as the former more readily exposes any correlation between epidote trace element values and the respective whole rock composition. Furthermore, exclusion of the BDL data in the calculated means reflects a sample average of the data used to determine spatial variations in trace element concentrations (Figs. 7.9 and 7.10; Cooke et al., 2006). Inclusion of BDL data (set to null or the respective detection limit) in the calculation of sample mean trace element values, would subdue the peaks of geochemical signals detected in the epidote, making any correlations between elevated trace elements in epidote and whole rock more difficult to detect.

Results

Distinct correlations between epidote and whole rock trace element concentrations are present within the Black Mountain Southeast data set (Fig. 7.11). Of the elements outlined by AMIRA P765 as epidote vector elements (Cooke et al., 2006), Zn and Sr (and to a lesser extent La and U) in epidote exhibit weak positive correlations with whole rock concentrations (Figs. 7.11a, d, e, h and 7.12d). Sr reflects a strong correlation between epidote and corresponding whole rock samples for the Black Mountain Southeast data set, with Sr-enriched whole rock samples generally containing Sr-rich replacement- and vein type-epidotes (Fig. 7.11h). Epidote Sr is enriched with respect to whole rock values, with epidote values generally 2-5 times that of the whole rock (Table 7.1). A linear regression run separately for the replacement- and vein-type epidote subgroups returned R² values of 0.5382 and 0.3377, respectively, confirming positive correlations with whole rock Sr (Fig. 7.10h). Srontium in skarn-related epidote does not reflect this positive correlation, though it should be noted that there is little statistical significance with only four data points (Fig. 7.10h). Zinc, U and La reflect similar positive correlations, but only between individual epidote subgroups and whole rock compositions. Zinc contents of vein-type epidote are positively correlated with whole rock values, with whole rock values up to an order of magnitude higher than epidote (Fig. 7.11a; Table 7.1). A linear regression of the vein-type epidote subset yields an \mathbb{R}^2 value of 0.8499, indicating a strong positive correlation. U and La contents of vein-type epidote are also positively correlated with whole rock concentrations, with R^2 values of 0.3117 and 0.4766, respectively (Figs. 7.11e and 7.12d). Similar to Sr, epidote is enriched in U and La with values 2-3 times those of whole rock concentrations.

Relative concentrations of the other vector elements within epidote and whole rock compositions can be broadly subdivided based on the subdivisions of Cooke et al. (2006). Zirconium and Y are both enriched in epidote by less than an order of magnitude over whole rock values. Lead, Bi and As are enriched in epidote by up to an order of magnitude over whole rock values. Antimony is enriched by up to two orders of magnitude. Copper and Mo values are 10 to 100 times higher in whole rock samples than in epidote (Table 7.1). Tin is enriched in epidote by up to an order of magnitude over whole rock values.

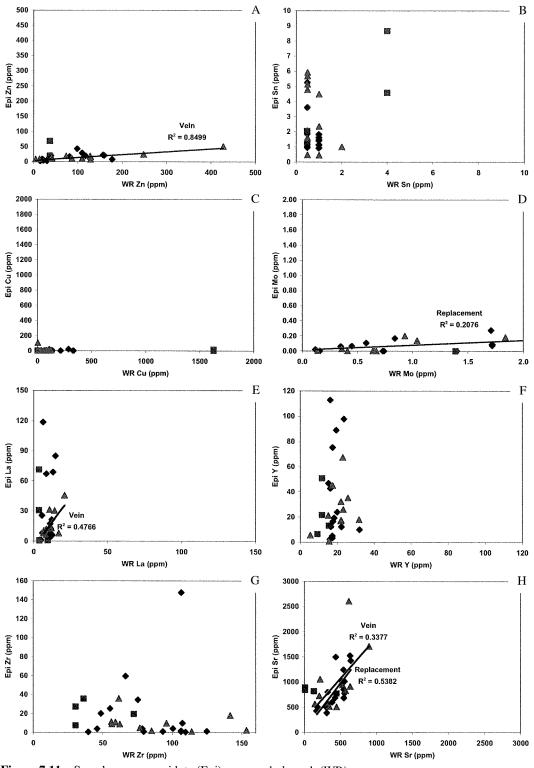
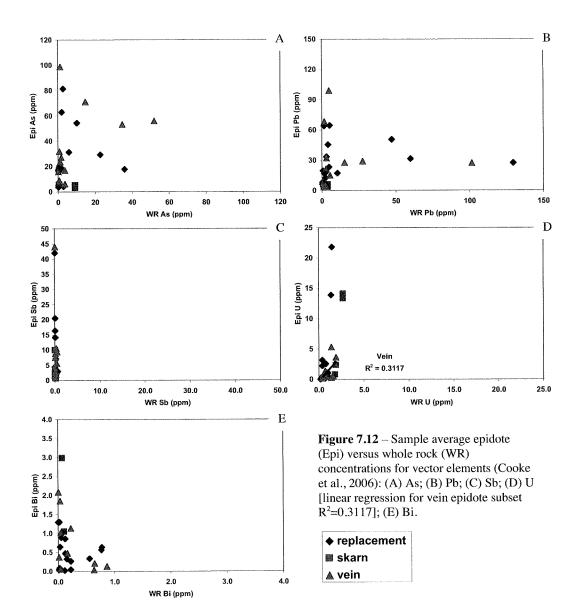


Figure 7.11 – Sample average epidote (Epi) versus whole rock (WR) concentrations for vector elements (Cooke et al., 2006): (A) Zn [linear regression for vein epidote subset $R^2=0.8499$]; (B) Sn; (C) Cu; (D) Mo [linear regression for replacement epidote subset $R^2=0.2076$]; (E) La [linear regression for vein epidote subset $R^2=0.4766$]; (F) Y; (G) Zr; (H) Sr [linear regression for replacement epidote subset $R^2=0.5382$; linear regression for vein epidote subset $R^2=0.3377$].





Discussion

The weak positive correlations between Zn, Sr, La and U from specific epidote morphologies and corresponding whole rock compositions raises the possibility that a feature (or features) of the protolith (phenocrysts and/or groundmass) exerts some influence on the trace element composition of epidote. Were groundmass compositions to supply vector elements via localized hydrothermal scavenging, similar concentrations of the trace elements monitored in both vein-type epidote (which typically replaces the groundmass around epidote veins; Fig. 7.4b) and whole rock would be expected, as the majority of samples contain over 45% groundmass by volume (Section 3.4). Given that enrichments of an order of magnitude occur for most of the pathfinder in vein-type epidote over bulk rock values, the groundmass does not appear to have influenced the trace element geochemistry of epidote. The potential control of phenocryst geochemistry on epidote composition is explored in detail below.

The positive correlations between whole rock geochemistry and vein-type epidote (Zn, Sr, La and U; Figs. 7.11a, e, h and 7.12d) may be due to propylitic alteration of veinbearing samples yielding volumetrically greater amounts of vein-type epidote relative to other morphologies. Given the level of pathfinder element enrichment in epidote relative to whole rock values (up to an order of magnitude), the amplification of the alteration geochemical signature within the whole rock geochemical values could reflect the relative abundance of epidote. For example, samples that contain abundant vein-type epidote would yield whole rock compositions that are elevated in the elements enriched in the epidote.

With the exception of Sr, there is no evidence that phenocrysts or groundmass compositions affected the trace element compositions of epidote. Rather, it appears that hydrothermal fluids alone provided the pathfinder elements detected in the propylitic halo to Black Mountain.

7.3.5 Epidote and Primary Phenocryst Chemistry

Plagioclase and hornblende were analyzed for their trace element compositions. The raw data from the 204 plagioclase spot analyses (15 samples) and 141 hornblende analyses (11 samples) can be found in Appendices 2.7 and 2.8, respectively. As the purpose of

this investigation was to explore the potential controls of primary phenocryst compositions on secondary epidote, it was necessary to obtain trace element analyses for both epidote and the respective host phenocrysts from individual samples. However, not all samples contained plagioclase and/or hornblende phenocrysts, so some epidotebearing samples are excluded from this portion of the study. Data sets for both epidote and plagioclase were determined from 14 samples, and epidote and hornblende from nine samples. Sample mean average plagioclase and hornblende trace element values are provided in Table 7.1.

Results

Any correlation between epidote and plagioclase trace element compositions from individual samples is minimal (Figs. 7.13 and 7.14). Of the pathfinder elements defined by P765 (Cooke et al., 2006), most show little or no correlation for any of the epidote morphologies, although for vein- and skarn-type epidote, this is also a function of the small sample population (vein-type n=1, skarn-type n=2; Table 7.1; Figs. 7.13 and 7.14). Strontium and As in replacement-style epidote are weakly correlated with plagioclase concentrations, with R^2 values of 0.3195 and 0.2700, respectively (Figs. 7.13h and 7.14a). Relative to the plagioclase values, epidote is enriched in As by an order of magnitude, and broadly equivalent in Sr values (Table 7.1).

Of the remaining vector elements, REE (La, Zr and Y) and Pb, Sb, U and Bi are all similarly enriched in epidote relative to the plagioclase phenocrysts, with most up to an order of magnitude higher in epidote. Uranium and Y are up to two orders of magnitude higher in epidote than in plagioclase. Average Zn concentrations are broadly similar in plagioclase and replacement-style epidote (Table 7.1).

There is a positive correlation between Y in epidote and hornblende, with R^2 values of 0.4948 (Fig. 7.12f). However, this positive correlation is in fact statistically weak, as the populations for each epidote subset are small (replacement-type n=5, vein-type n=2, skarn-type n=2; Table 7.1). The replacement-style epidote has Y contents broadly equivalent to hornblende (Table 7.1). No correlations can be determined between the vein- and skarn-type epidote and hornblende phenocrysts because these are two point population data subsets.

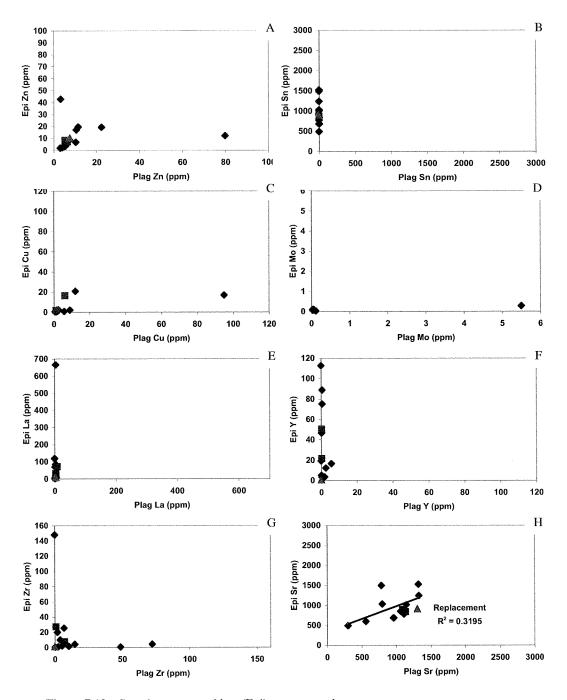
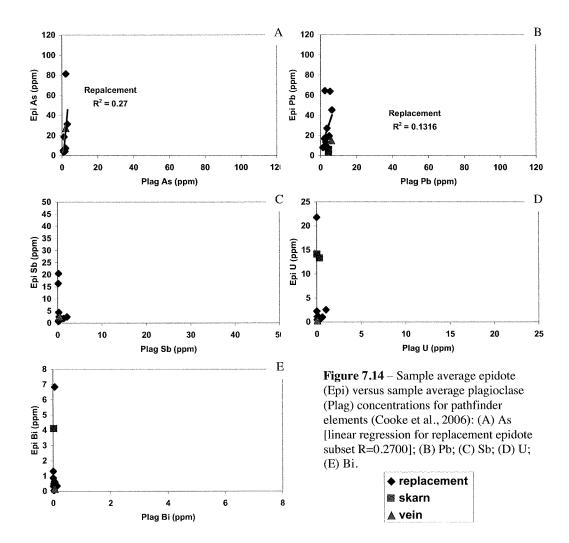


Figure 7.13 – Sample average epidote (Epi) versus sample average plagioclase (Plag) concentrations for pathfinder elements (Cooke et al., 2006): (A) Zn; (B) Sn; (C) Cu; (D) Mo; (E) La; (F) Y; (G) Zr; (H) Sr [linear regression for replacement epidote subset R²=0.3195].





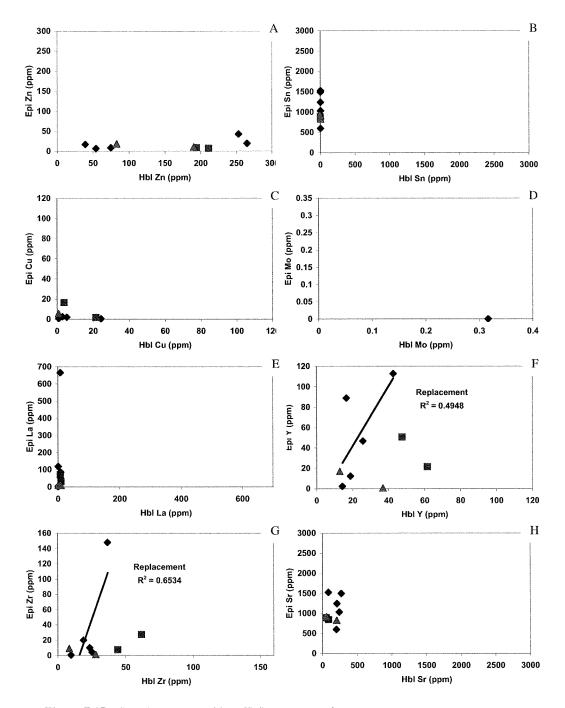
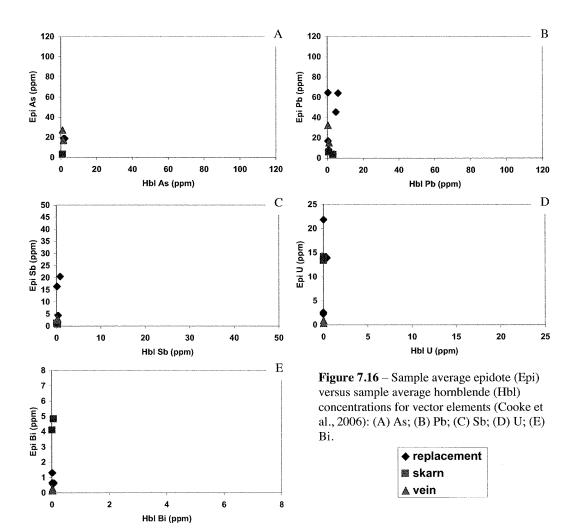


Figure 7.15 – Sample average epidote (Epi) versus sample average hornblende (Hbl) concentrations for vector elements (Cooke et al., 2006): (a) Zn; (b) Sn; (c) Cu; (d) Mo; (e) La; (f) Y [linear regression for replacement epidote subset R^2 =0.4948]; (g) Zr [linear regression for replacement epidote subset R^2 =0.6534]; (h) Sr.





The remaining pathfinder elements La, Zr, Sr, Pb, As, Sb, U, Bi and Sn are all enriched in epidote by up to an order of magnitude relative to hornblende, with some elements up to two (Sb, U and Bi) or three (Sn) orders of magnitude above hornblende values (Table 7.1). There are no statistical correlations between these elements.

Discussion

Coupled with the positive correlation between Sr in replacement-style epidote and primary plagioclase, the broad equivalence between the Sr values suggests that the epidote Sr could originate solely from the replaced plagioclase phenocrysts (the most commonly altered mineral in the propylitic halo to the Black Mountain; Section 7.2). Conversely, the fact that the replacement epidote values for As are up to an order of magnitude greater than plagioclase phenocrysts implies that excess As was introduced at the grain scale. Whether local scavenging of trace elements has caused their enrichment, or if their elevation in epidote is a primary feature of the hydrothermal fluids has been assessed via grain mapping techniques Section 7.3.6).

Given the statistical weakness of the correlation of Y concentrations between hornblende and replacement epidote, it is difficult to conclude that there has been any control by hornblende phenocrysts on replacement epidote chemistry. Coupled with the fact that most of the epidote is replacing plagioclase phenocrysts, it seems unlikely that the weak correlation that was observed implies a control of hornblende phenocryst geochemistry on replacement epidote.

7.3.6 Chemical Mapping

Eight chemical maps of epidote grains and their surrounding material were produced using the LA-ICPMS for five samples from across the Black Mountain Southeast map area. The samples were chosen to highlight the range of epidote morphologies (replacement of plagioclase, vein-type, replacement of hornblende), rock types, phenocryst populations and distance from the porphyry center. Figure 7.8 show the locations of the five samples, and correlating LA-ICPMS spot analyses are in Table 7.2.

Sample	BA08GS026 I	3A08GS026	BA08GS026	BA08GS026	BA08GS035	BA08GS035	BA08GS036	BA08GS036	BA08GS047	BA08GS047	BA08GS047	BA08GS047	BA08GS052B	BA08GS052B
Grain Map		А	в	в	в	в	А	A		A	в	в	А	А
Analysis	ma31a45	ma31a51	ma31a68	ma31a72	ma27a82	ma27a81	ap01a34	ap01a36	ap01a76	ap01a77	ap01a71	ap01a72	de04a17	de04a18
Min	epi	piag	epi	plag	epi	. cpi	epi	pl						
Na		40267	51	47265	155	233	38	25		185	135	60	827	30999
Mg	613	211	792	35	492	448	3336			205		183	539	781
Al	128902	144000	138532	144000	116331	120352	105249	111514		131316		122533	126490	145000
ĸ		3385	17	2077	8		51	44	3288	1072	223	36	766	11213
Ca	168000	71619	168000	61639	163000	163000	166000	166000	167000	167000	167000	167000	164000	67510
Ti	23	12	29	29	139	134	31569	7014		137	292	840	77	59
v	44.04	10.04	5.85		211.60	330.79	844.43	725.03	420.72	209.99	226.62	288.32	53.02	0.99
Mn	3417	246	1090	23	3403	2819	2416	1387		1553	1451	1180	2363	59
Fe	109477	5822	76432	1113	119718	105937	103168	127719	109384	107741	98908	114005	113702	2634
Cu					1	1			2	2	1	1		1
Zn	6	11	10	3	7	7	20	6		7		3	5	5
Ga	46	31	24	22	32	40	58	77		36		44	45	26
As	56		8		15	19	33	16		3	3		8	
Sr	1443	909	779	1460	771	983	680	740		722	904	561	524	1059
Y	0.04	0.24	0.22		9.42	18.84	49.18	9.11	26.65	10.86	7.52	15.27	1.35	0.63
Zr		0.14			1.54	0.75	7.91	1.43	1.76	0.94	0.92	1.17	6.28	4.49
Mo					0.20									
Sn			0.54		0.89	0.99	6.35	2.62		1.12	1.07	1.13	0.44	0.18
Sb	0.41	0.89	2.13		0.64	3.96	7.78	4.00	0.58	0.41	1.00	0.20	0.64	0.23
Ba	1	600	1	92	6	8	7	2		3		2		510
La	4	1	9	5	7	35	38	24		6	2	2		4
Ce	4	2	10	6	16	78	72	45	17	11	3	3	3	6
Pr	0	0	1	0	2	10	8	5		1	0	0	0	1
Nđ	1	0	2	1	10	50	31	19	11	6	2	2	1	2
Sm			0.09		2.43	10.31	6.53	3.43		1.52	0.49	0.70		0.22
Eu	0.43	0.16	0.51		1.42	4.02	5.12	3.09	4.44	1.45	1.07	1.54	0.32	0.45
Gð					2.29	8.47	7.42	2.42		2.03	0.67	1.00	0.15	0.26
Dy					1.90	4.95	9.26	1.70	5.06	2.05	1.15	2.12	0.17	0.12
Er					0.90	1.74	5.44	0.77		1.21	1.20	1.93		0.08
Yb					0.81	1.12	5.03	0.66	1.49	0.74	0.64	1.48	0.12	
Lu					0.10	0.15	0.68	0.11	0.18	0.08	0,08	0.13	0.03	0.02
Pb	14	7	10	6	22	33	31	21	4	5	5	4	30	4
Bi	0.08	0.06			0.11	0.51	0.61	0.22		0.59	0.40	0.24	0.24	
Th		0.14			0.04	0.24	0.31	0.03					0.54	0.26
U		0.10	0.06		0.60	1.24	3.22	0.97	8.06	2.43	1.43	1.45	0.15	0.07
	• • • • • • • • • • • • • • • • • • • •													- Alexandress and a statistic statistic

Table 7.2 – Individual LA-ICPMS spot analyses used to quantify the chemical grain map images. Below detection limit values are left blank.

Sample BA08GS026

Two grain maps were produced for sample BA08GS026, both of which show partial epidote replacement of plagioclase phenocrysts in a plagioclase- and hornblende-phyric basaltic-andesite dike, approximately 62 meters from the center of the map area (Fig. 7.8). Chemical map BA08GS026-A (Fig. 7.17) shows epidote that has partially replaced a plagioclase phenocryst. The relative compositions of plagioclase and epidote were determined by two LA-ICPMS spot analyses (epidote: ma31a45; plagioclase: ma31a51; Table 7.2). The replacement epidote has elevated As, Pb and Sb with respect to the replaced plagioclase phenocryst (Fig. 7.17). However, the groundmass is enriched in Zr relative to epidote. High La and Y zones on the left side of the epidote grain correspond with a small hornblende microphenocryst, visible in the EMP backscatter image (Fig. 7.17). No element zonation was detected in the epidote grain apart from a weak enrichment of Sb along the irregular contact of the epidote grain with the unaltered plagioclase phenocryst. No depletion halos are identifiable in the plagioclase or groundmass surrounding the epidote grain.

Chemical map BA08GS026-B (Fig. 7.18) shows epidote that has partially replaced a plagioclase phenocryst. The relative compositions have been determined by two LA-ICPMS spot analyses (epidote: ma31a68; plagioclase: ma31a72; Table 7.2).

Elevated Sb, As, Bi, Zr, La and Y distinguish the replacement epidote from the unaltered portion of the plagioclase phenocryst. The epidote grain is coarsely zoned with higher values of Sb, La and Y occurring around the edges. A possible depletion halo for La is visible as a 200µm-wide zone of low La to the immediate left of the epidote grain (Fig. 7.18). However, examination of the photomicrograph for the grain map area identifies the area of low La as a crumbly, uneven surface (Fig. 7.18). Despite the fact that no other pathfinder elements display a uniquely low value in this area, the surficial irregularity on the polished face of the laser ablation sample may have caused the lower La value.




Figure 7.17 - BA08GS026 chemical map A, produced by LA-ICPMS line analyses across the red rectangle shown on the laser ablation puck photograph; partial replacement of a plagioclase feldspar phenocryst by epidote in a plagioclase- and hornblende-phyric basaltic-andesite dike approximately 62 meters from the Black Mountain Southeast map center.




Figure 7.18 - BA08GS026 chemical map B, produced by LA-ICPMS line analyses across the red rectangle shown in the laser ablation puck photograph; partial replacement of a plagioclase feldspar phenocryst by epidote in a plagioclase- and hornblende-phyric basaltic-andesite dike approximately 62 meters from the Black Mountain Southeast map center.

Sample BA08GS035

Two chemical maps were produced for sample BA08GS035, both of which were intended to test pathfinder element zonation within epidote replacing plagioclase and hornblende phenocrysts and groundmass in contact with an epidote vein cutting a hornblende megacrystic basaltic-andesite Liw-Liw Creek mafic dike. The sample is located approximately 36 meters from the intrusive center (Fig. 7.8). Grain map BA08GS035-A (Fig. 7.19) shows epidote replacement of groundmass as well as partial replacement of a hornblende phenocryst at the edge of an epidote vein. Although no LA-ICPMS spot analyses were acquired in this grain map area, the epidote and hornblende grain boundaries are visually distinguishable for most elements. The photomicrograph of the grain map area identifies the hornblende phenocryst enveloped by smooth, continuous epidote grading outwards to a patchy, rough-looking epidote (Fig. 7.19). The transition from the hornblende phenocryst into the epidote coincides with increasing distance from the epidote vein. With respect to the hornblende phenocryst, epidote is enriched in all pathfinder elements except Zn and Cu. Arsenic, Sr, Sb and Bi are elevated in a halo around the hornblende phenocryst, coinciding with the transition from smooth to roughtextured epidote. Lanthanum and Y values increase in the patchy epidote. No zonation is present within the hornblende phenocryst, and no depletion halos are identifiable.

Chemical map BA08GS035-B is an example of replacement of a plagioclase microphenocryst by epidote approximately 5mm from an epidote vein. The plagioclase is bordered by a hornblende phenocryst (Fig. 7.20). The chemical map compositions have been quantified by two LA-ICPMS spot analyses of the epidote grain (ma27a81 and ma27a82; Table 7.2). The epidote has elevated Sb, La and Bi, and to a lesser extent As, evident around the edges of the grain (Fig. 7.20). The hornblende phenocryst at the bottom of the map area is enriched in Zn and Cu where it is in contact with the epidote. There are no depletion halos in the groundmass surrounding the epidote grain.

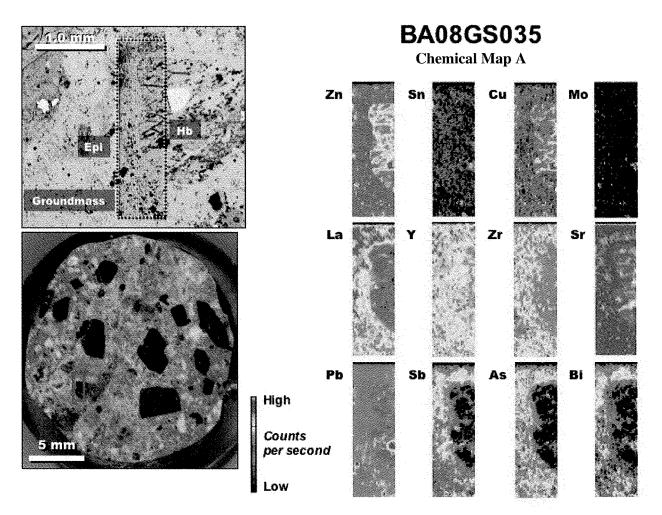


Figure 7.19 - BA08GS035 chemical map A, produced by LA-ICPMS line analyses across the red rectangle shown in the laser ablation puck photograph; partial replacement of a hornblende phenocryst in contact with an epidote vein in a Liw-Liw Creek basaltic-andesite dike approximately 36 meters from the Black Mountain Southeast map center.




Figure 7.20 - BA08GS035 chemical map B produced by LA-ICPMS line analyses across the red rectangle shown in the laser ablation puck photograph; complete replacement of a plagioclase feldspar phenocryst by epidote, approximately 5mm from an epidote vein in a Liw-Liw Creek basaltic-andesite dike approximately 36 meters from the Black Mountain Southeast map center.

Sample BA08GS036

One chemical map (BA08GS036-A) was produced for sample BA08GS036 to examine epidote replacement of hornblende phenocrysts in a hornblende- and plagioclase-phyric diorite (Fig. 7.21). The sample was collected approximately 38 meters from the center of the porphyry (Fig. 7.8). The relative grain map compositions were quantified by two LA-ICPMS spot analyses of the epidote grain (ap01a34 and ap01a36; Table 7.2). Zonation within the epidote is defined by Zn, La and Sb enrichment at the edges of the grain, with relatively lower concentrations at the grain center (Fig. 7.21). The groundmass is enriched in Zr and Cu with respect to epidote (Fig. 7.21). No obvious depletion halos are identifiable within the groundmass.




Figure 7.21 - BA08GS036 chemical map A produced by LA-ICPMS line analyses across the red rectangle shown in the laser ablation puck photograph; complete replacement of a hornblende phenocryst by epidote in a PHD plagioclase and hornblende-phyric diorite dike approximately 38 meters from the Black Mountain Southeast map center.

Sample BA08GS047

Two chemical maps were produced for sample BA08GS047. The section of sample analyzed (both for the LA-ICPMS spot analyses and grain maps) was a portion of a hornblende cluster found in the BA08GS047 basaltic dikes. Within these clusters, epidote has selectively replaced the few anhedral plagioclase phenocrysts that are surrounded by hornblende. The sample is from an outcrop of hornblende clotted basalt (HCB) approximately 458 meters from the deposit center (Fig. 7.8). The image for BA08GS047-A shows the partial, patchy replacement of anhedral plagioclase by epidote (Fig. 7.22). Element concentrations were quantified by two LA-ICPMS spot analyses of epidote in an area of more complete replacement of the plagioclase (ap01a76 and ap01a77; Table 7.2). In general, the area of more complete epidote replacement displays higher Cu, Pb and Bi contents, but lower La, Sr, As and Sb than the area where epidote

replacement was less pervasive (Fig. 7.22). Compositional zonation is minimal in the epidote, although there is a slight enrichment of Sr, As and Sb at contacts with hornblende phenocrysts. No depletion halos are present within the hornblende.

Similar to image BA08GS047-A, BA08GS047-B displays patchy epidote replacement of an anhedral plagioclase crystal (Fig. 7.23). Element concentrations were quantified by two LA-ICPMS spot analyses of areas of intense epidote replacement of the plagioclase grain (ap01a71 and ap01a72; Table 7.2). Lanthanum, Y, Sr and As are elevated within the area where epidote has only partially replacement the plagioclase grain (Fig. 7.23). Conversely, Bi is slightly elevated in the area of more pervasive epidote alteration (Fig. 7.23). The epidote is compositionally zoned with weakly elevated Sr and As values (and La and Y to a lesser extent) a the contacts between epidote and hornblende. No depletion halos were observed.

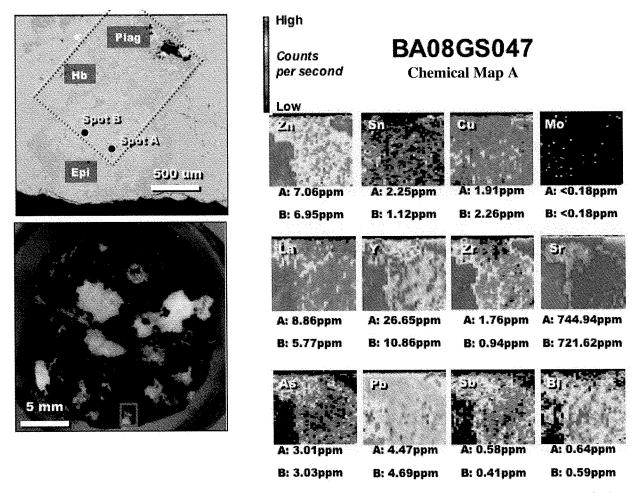


Figure 7.22 - BA08GS047 chemical map A produced by LA-ICPMS line analyses across the red rectangle shown in the laser ablation puck photograph; "patchy" replacement of a plagioclase feldspar phenocryst by epidote in a HCB hornblende-plagioclase "cluster" approximately 458 meters from the Black Mountain Southeast map center.

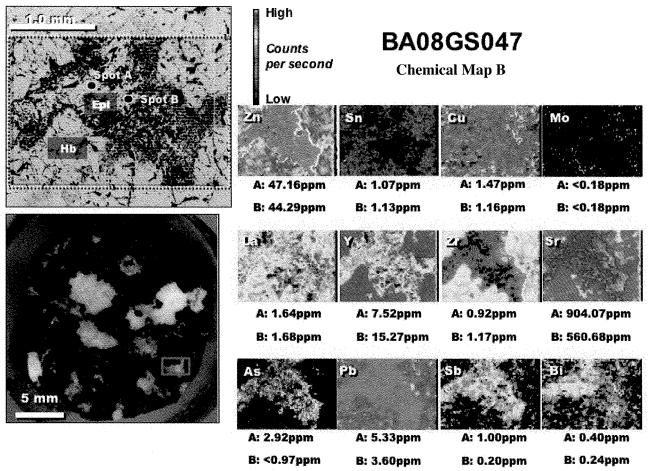


Figure 7.23 - BA08GS047 chemical map B produced by LA-ICPMS line analyses across the red rectangle shown in the laser ablation puck photograph; partial "patchy" replacement of a plagioclase feldspar phenocryst by epidote in a HCB hornblende-plagioclase "cluster" approximately 458 meters from the Black Mountain Southeast map center.

Sample BA08GS052B

One chemical map was produced for sample BA08GS052B in order to examine the distribution of trace elements in epidote replacement of plagioclase from a plagioclaseand variably hornblende-phyric diorite dike (Fig. 7.24). The sample was collected from Liw-Liw Creek, approximately 805 meters from the Southeast orebody (Fig. 7.8). Image BA08GS052B-A displays partial epidote replacement of a cluster of plagioclase grains (Fig. 7.24). Quantification of element concentrations was possible through two LA-ICPMS spot analyses, one of epidote and one of plagioclase (epidote: de04a17; plagioclase: de04a18). The epidote is enriched in La, Y, As, Pb, Sb and Bi relative to the plagioclase (Fig. 7.24). Weak zonation within the epidote is defined by a slight elevation of La and Y at the grain edges. There is no zonation of pathfinder elements with the plagioclase. There is a slight enrichment of Zr, Zn, Cu and Y within the groundmass at the contact with the plagioclase. No depletion halos were detected within the plagioclase surrounding the epidote grain.

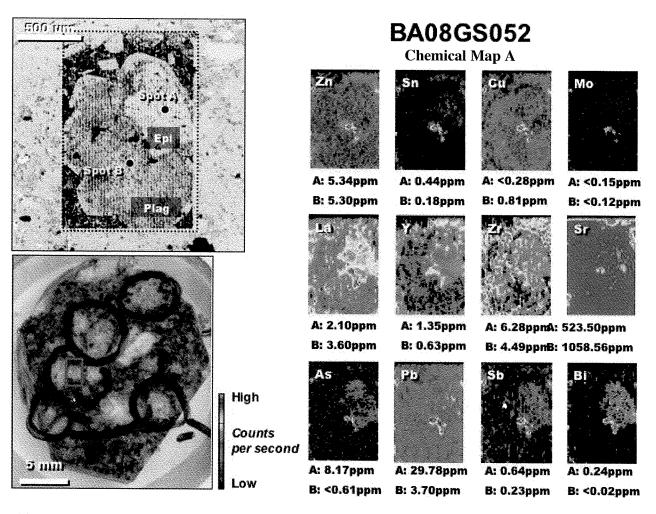


Figure 7.24 - BA08GS052B chemical map A produced by LA-ICPMS line analyses across the red rectangle shown in the laser ablation puck photograph; selective replacement of a plagioclase feldspar phenocryst by epidote in a PHD plagioclase-phyric diorite approximately 805 meters from the Black Mountain Southeast map center.

Discussion

Of the five samples examined by LA-ICPMS mapping techniques, only one demonstrated possible remobilization of vector elements on a grain scale based on the presence of a weak depletion halo in the host mineral (BA08GS026-B; Fig.7.18). Figure 7.25 displays the locations and correlative raw data output for two LA-ICPMS spot analyses in countsper-second. The first spot analysis is located on an even-surfaced core of a hornblende grain from sample BA08GS030 (Fig. 7.25a). The raw output data for this analysis forms a clean graph of counts over time, where the number of counts for individual elements remain at a near-constant proportion to each other (signified by the parallel lines) throughout the roughly 50 second analysis run (Fig. 7.25b). Conversely, the second spot analysis is located on a rough-surfaced plagioclase phenocryst from the same sample (Fig. 7.25c). The raw data plot of counts over time displays variability in some elements (e.g., Fe) whereas others remain relatively constant (e.g., Sr; Fig. 7.25d), yielding proportionally inconsistent (i.e. non-parallel) counts per time plots. This implies that the character of the surface area can be reflected in the output data. However, it is also possible that removal of the upper surface material during ablation exposed a different mineral or inclusion directly below the analysis area. This scenario could also resulted in anomalous compositional values for this part of the grain map area.

In general, the lack of depletion halos associated with partial and complete epidote replacement grains indicates that grain-scale remobilization of trace elements during propylitic alteration did not occur at Black Mountain. The anomalously enriched elements in epidote are interpreted to have been derived from the hydrothermal fluid, rather than the host rock. The only possible exception is Sr in replacement epidote, which may be inherited from the local grains of plagioclase based on the positive correlation between epidote and whole rock Sr, as well as the equivalent sample mean concentrations of replacement epidote and plagioclase phenocrysts. However, the lack of evidence for local remobilization of any pathfinder elements from the chemical maps implies that the inheritance of plagioclase Sr content is an in-situ process. More specifically, during the alteration of plagioclase to epidote, Sr does not appear to be moved or transferred from, or to, the replaced phenocryst, but rather remains in place to be inherited by the epidote.

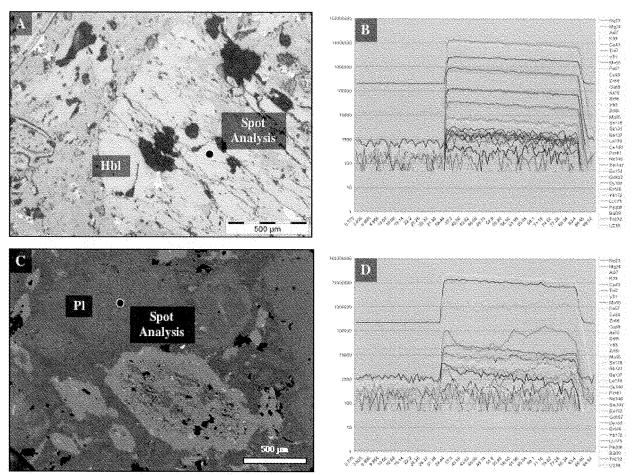


Figure 7.25 - (A) Photomicrograph of an LA-ICPMS spot analysis of a even-surfaced hornblende phenocryst core (sample BA08GS030). (B) Returned raw LA-ICPMS data (in counts per minute) for the hornblende phenocryst core. Note the broadly even element proportions over time (signified by the parallel data lines for most elements). (C) SEM back scatter image of a rough-textured plagioclase phenocryst core analysis (sample BA08GS025). (D) Raw LA-ICPMS data (in counts per minute) for the plagioclase phenocryst core. Note the variable proportions of some elements (the non-parallel data lines) along side the consistent proportions of others (the parallel data lines).

7.3.7 Summary and Implications

With the exception of Sr, sample and grain scale comparative geochemistry (as well as grain mapping techniques) suggest that the composition of epidote in the propylitic halo to Black Mountain is controlled by fluids derived from the porphyry deposit, rather than the local wall rocks. The lack of any positive correlations between pathfinder element compositions in epidote, bulk rock, plagioclase and/or hornblende analyses, the order-of-magnitude enrichment of trace elements in epidote relative to the whole rock analyses, and the lack of evidence for grain-scale scavenging of elements are indicative of a fluid-dominated geochemical signature. This finding is consistent with the spatial zonation of pathfinder elements delineated over a scale of kilometers by Cooke et al. (2006) through the study of multiple porphyry systems. In summary, the detection of similar compositional zonation patterns defined by trace elements between multiple deposits is indicative of a geochemical process that is common to the propylitic alteration environment and is independent of protolith composition.

Confirming the existence of the epidote trace element zonation patterns around porphyry deposits has been a primary objective of the AMIRA P765 and P765A projects. The identification of Sr in replacement-style epidote as a host-rock influenced geochemical feature means that it should be treated with caution when used as a pathfinder element (Cooke et al., 2006). The zonation of the remaining pathfinder elements in both replacement- and vein-type morphologies of propylitic epidote is confirmed from this study of Black Mountain and indicates they can be used to evaluate the alteration halos in porphyry systems.

Chapter 8

A Paragenetic Model for the Black Mountain Porphyry Southeast System

8.1 Introduction

Generation of the Black Mountain Porphyry system magmas and mineralization is coincident with a late-Miocene to early-Pliocene geodynamic shift in the Northern Philippine Arc, involving an arc polarity reversal, subduction of an aseismic seamount chain, shallowing of the eastward subducting South China Sea slab, and/or the formation of a slab tear beneath Luzon (Yang et al., 1996; Bautista et al., 1996 and 2001; Hollings et al., in press). Mineralogical, geochemical and isotopic data presented here suggests that the evolution of Black Mountain system itself is a product of intra-crustal magma pooling, fractional crystallization, magma mixing and partial melting as a result of the generation, ascension and interaction of two discrete magmatic components (the Liw-Liw Creek magmas and the hybrid mafic magma; Chapter 5). Interaction between the base of a stagnant Liw-Liw Creek magma chamber and the ascending hybrid mafic melt (Chapter 5) is interpreted to have produced a series of partial melting events, generating felsic magmas (the EMD and PHD intrusive phases) in an otherwise mafic-dominated system (Chapter 5). The generation of bimodal magmatism through mafic underplating is not an uncommon feature in porphyry systems, and has been previously noted in the formation of world-class porphyry systems (e.g., Keith et al., 1998, Maughan et al., 2002; Lickfold et al., 2007; Sillitoe, 2010). This chapter discusses the application of, and evidence for, mafic underplating within the Black Mountain Porphyry system and ultimately arrives at a paragenetic model.

8.2 The Mafic Underplating Model

Convective volatile exchange between an underplated mafic melt and an overlying felsic magma chamber has been cited as a driving force behind world-class porphyry mineralization (e.g. Keith et al., 1998; Maughan et al., 2001; Hattori and Keith, 2001; Lickfold et al., 2007; Sillitoe, 2010). These models argue that the metal, sulfur, volatile and/or heat budgets observed in shallow, intermediate porphyry systems may be sourced in part from the underplating of a typical intermediate/felsic calc-alkaline magma by a

volatile-rich mafic melt. However, the process of component exchange between an underplated mafic melt and the overlying magma chamber is not well constrained, leaving the nature of interaction between the two magmas open to interpretation.

Keith et al. (1998) proposed that the interaction between a wet, oxidized mafic melt and a stagnant intermediate/felsic magma chamber could result in several scenarios. Upon contact with the base of the stagnant chamber, the additional heat of the mafic melt could effectively "re-energize" the remnant liquid and promote convection of volatiles and metals already present within the overlying magma chamber (Keith et al., 1998). Similarly, crystallization of the mafic melt at the base of the magma chamber could also result in exsolution and upward release of a volatile and metal rich. Coupled with the increased heat provided by the mafic melt, a stream of volatile rich fluids and gases would rise into the overlying intermediate/felsic magma, likely accumulating near the top of the magma chamber. Alternatively, co-mingling of the two magmas could yield similar volatile and metal exchange as well as produce hybrid melts that reflect textural, mineralogical and geochemical evidence of overt mixing (Keith et al., 1998; Maughan et al., 2002; Lickfold et al., 2007). It is also possible that two (or all three) of these processes play a role in generating mineralizing fluids over the lifetime of a porphyry system. In their study of the Northparkes porphyry systems (NSW, Australia), Lickfold et al. (2007) cited a process similar to that proposed by Keith et al. (1998) wherein quenching of the underplated mafic magma expelled a "buoyant stream of volatile-rich magma and bubbles of volatiles" into the overlying felsic magma chamber (Lickfold et al., 2007). However, they also noted the presence of mineralogical, textural and geochemical indicators of overt mixing of a felsic and mafic component in latemineralization intrusive units, indicating that the nature of interaction between the felsic and mafic components changed over time (Lickfold et al., 2007).

Although the exact nature of interaction within a subvolcanic porphyry environment is the subject of debate, the presence of mafic magmatism broadly contemporaneous with intermediate/felsic-hosted porphyry mineralization is indicative of an important role for mafic components in the generation of porphyry systems (Sillitoe, 1973; Keith et al., 1998; Maughan et al., 2001; Hattori and Keith, 2001; Lickfold et al., 2007).

171

8.3 Mafic Underplating at Black Mountain Southeast

8.3.1 Indications for Mafic Underplating

The data and observations cited as evidence for mafic underplating vary from system to system (e.g., Hattori and Keith, 1997; Keith et al., 1998; Maughan et al., 2002; Lickfold et al., 2007), making the construction of a comprehensive checklist of "mafic underplating indicators" all but impossible. However, within the context of the timing relationships established for the intrusive phases of the Black Mountain Southeast Intrusive Suite (Chapters 3 and 4), specific lithological and geochemical trends and features point to mafic underplating having played a role in the evolution of the system. These are:

- The temporal trend of mafic-to-felsic-to-mafic intrusive emplacement suggests a role for ongoing mafic magmatism during the lifetime of the Black Mountain Porphyry Southeast system. This trend is evidenced by the evolving mineralogy, major and trace element geochemistry and isotope geochemistry (Chapters 3 and 5). In particular, the abrupt departure from mafic magmatism (the basaltic Liw-Liw Creek dikes) with the emplacement of the voluminous, granitic-to-dioritic EMD and PHD intrusive phases is implicative of processes other than fractional crystallization. Similarly, the following gradual return to mafic magmas geochemically similar to the Liw-Liw Creek dikes cannot be attributed to fractional crystallization (Chapter 5).
- 2. The identification of two temporally and spatially distinct magmatic components (the Liw-Liw Creek magmas and the hybrid mafic melt), and litho-geochemical evidence for intra-crustal ponding and fractional crystallization of the Liw-Liw Creek magmas (Chapters 3, 5 and 6) suggests a scenario wherein relatively shallow intra-crustal underplating took place between the ascending hybrid mafic melt and the base of the fully- or partially-crystallized Liw-Liw Creek magma chamber to produce an initially felsic partial melt product (the EMD and PHD intrusive phases).
- 3. The identification of two spatially and chemically distinct hornblende crystallization events and the presence of both hornblende populations in

172

individual samples implies the presence of two physically disparate crystallization events in the presence of an intermediate and a mafic melt (respectively), and a physical interaction of the two magmas at some point after hornblende crystallization (Chapter 6).

4. The presence of zoned hornblende phenocrysts with high silica, low alkali cores and low silica, high alkali rims is indicative of an increasingly mafic liquid composition during crystal growth, consistent with mixing of a felsic/intermediate melt with an increasing proportion of mafic melt (Chapter 6).

These geochemical and lithological patterns suggest a scenario wherein a partially to completely crystallized chamber of Liw-Liw Creek magma was underplated by the hybrid mafic melt (Chapter 5). The nature of interaction between the two magmas appears to have changed over time as well, with a progressively increasing proportion of the hybrid mafic component present within the upper reaches of the system (indicated by the broadly increasing radiogenic character of successive intrusive phases). More specifically, emplacement of the hybrid melt at the base of the magma chamber initially produced low degree partial melts of solidified Liw-Liw Creek chamber (giving rise to the felsic EMD and evolved PHD intrusive phases). These melts were spatially and temporally associated with the onset of mineralization of the system. However, the increasingly mafic geochemistry and mineralogy of successive intrusive phases (as well as the increasingly radiogenic character) implies a progressively higher ratio of the hybrid mafic melt to the partial melt component.

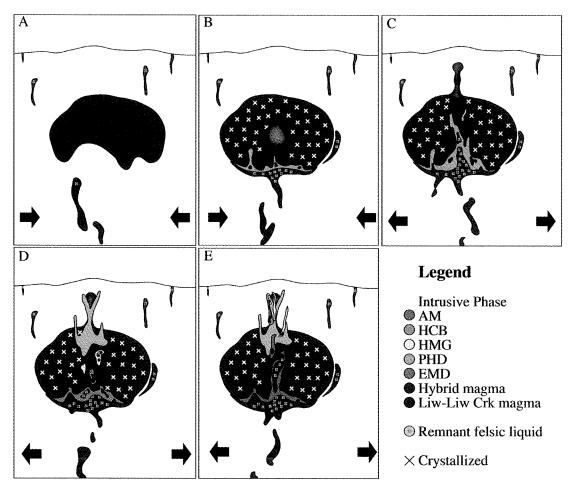
8.3.2 Paragenetic Model for the Black Mountain Southeast

Coupled with the relative timing relationships of the alteration and mineralization observed, a paragenetic model for the Black Mountain Southeast system has been constructed around the process of mafic underplating (Fig. 8.1), and is broken down into four major magmatic events:

 (>3.20 Ma) The generation and emplacement of the Liw-Liw Creek magma chamber at shallow crustal levels under locally compressional tectonics led to intra-crustal stagnation and fractional crystallization of the magma (Fig. 8.1a). The presence of Liw-Liw Creek dikes at the current day surface (Chapter 3)

implies that small volumes of the Liw-Liw mafic magmas made their way to higher stratigraphic levels than the magma chamber, facilitated by E-trending structures. The ubiquitous presence of high-aluminum Group 2 hornblendes in the Liw-Liw Creek dikes indicates that these magmas stagnated and underwent crystallization at depth prior to their shallower level emplacement (Chapter 6). It is possible that the protolith of the EMD intrusive phase (prior to quartz flooding, stockwork veining and mineralization) was actually a mafic offshoot of the Liw-Liw Creek magma chamber, the emplacement of which was also facilitated by local structure. However, in the absence of unaltered EMD it is not possible to test this. Nevertheless, the brittle rheology required to produce the observed stockwork veining in the EMD rocks (Chapter 7) implies that it had to have cooled prior to the introduction of the quartz flooding and mineralization. This, coupled with the fact that biotite produced by potassic alteration (associated with mineralization at Kennon) was dated at 2.9-3.0 Ma (Waters and Gonzales, 2005; Chapter 4), requires that the unaltered EMD magmas had to have been emplaced prior to 2.9-3.0 Ma. This is broadly in line with upper limit of dated Liw-Liw Creek samples reported in Chapter 4 (3.18-3.22 Ma; Table 4.1).

2. (~3.20 Ma) The generation of the radiogenic hybrid mafic melt and its ascension to the base of the partially crystallized Liw-Liw Creek magma chamber resulted in a low-degree partial melt and the generation of a felsic-to-intermediate melt (Fig. 8.1b). Upon expending heat to produce partial melting of the overlying Liw-Liw Creek magma chamber, the underplating mafic melt would have quenched and exsolved volatile-rich fluids upwards in a fashion similar to that described by Maughan et al. (2002) for the Bingham system. The additional heat provided by the hybrid mafic melt would have also "reenergized" any remnant volatile-rich magma left over from ongoing fractional crystallization in the Liw-Liw Creek magma chamber. This hybrid magma-derived volatile-rich fluid would have migrated to the top of the magma chamber along with any "re-energized" fluid. Continued local compression



would have prevented large volumes of melt from reaching higher stratigraphic levels.

Figure 8.1 – A schematic model of the intrusive history of the Black Mountain Southeast Porphyry Cu-Au system. (A) Generation and emplacement of primitive mafic magma (Liw-Liw Creek mafic dikes) and intra-crustal stagnation under locally compressional tectonics. (B) Underplating of the partially crystallized Liw-Liw Creek magma chamber by the hybrid mafic magma yielded heat, volatile and metal budget exchange as well as partial melting "re-energizing" of remnant volatiles within the overlying chamber. Localized compression prevented significant volumes of any component from migrating upwards. (C) A shift to localized extension allowed for the emplacement of the volatile-rich fluids (leading to mineralization and early alteration) and ascension of initial partial melt components within the magma chamber. Continued addition of mafic magma to the base of the chamber resulted in mixing of hybrid mafic magma and partial melt. (D) Continued extension facilitated ascension of the hybrid mafic magma through the felsic/intermediate magma chamber, yielding lower levels of partial melt production at base of the system. (E) As a result, the ratio of hybrid mafic magma to partial melt component rose, resulting in an increasing expression of the hybrid mafic magma within the upper porphyry system.

- 3. (3.2 2.9 Ma) A shift to locally extensional tectonics (indicated by the change in magma emplacement nature from dikes of Liw-Liw Creek magma to plugs and stocks of EMD and PHD magmas; Chapter 3) would have facilitated upwards migration of the volatile-rich fluids to the cupola, leading to the quartz stockwork veining and flooding, potassic alteration and mineralization of the now cooled EMD stock (Fig. 8.1c). The derivation of much of the mineralizing and potassic-altering fluids from the underplating hybrid mafic magma would have produced the coincident Sr and Nd radiogenic spikes that are observed in the EMD rocks (Chapter 5). This would have been followed by the upward movement of the initial, intermediate partial melt product. Emplacement and crystallization of this magma proceeding the peak of mineralization (Chapter 7) and yielded the PHD intrusive phase.
- 4. (2.9 2.7 Ma) Continued generation and ascension of hybrid mafic melt to the base of the Liw-Liw Creek magma chamber during this time produced additional partial melts (Fig. 8.1d and e). However, under extensional tectonics (and ascension pathways established by the rise of previous partial melts), the hybrid mafic melt would not have had the opportunity to stagnate at the base of the magma chamber, instead ascending quickly to shallow stratigraphic levels. This resulted in the emplacement of successive intrusive phases that reflected a higher and higher hybrid mafic melt to partial melt mixing ratio, resulting in the broadly increasing radiogenic character alongside an increasingly mafic geochemical signature (Chapter 5).

8.3.2 Summary

In a broad sense, the paragenetic model for the Black Mountain Southeast system conforms to the porphyry models proposed for other porphyry systems (Keith et al., 1998, Maughan et al., 2002; Lickfold et al., 2007; Sillitoe, 2010); a hot, volatile-rich mafic magma underplated a stagnant intermediate magma chamber at shallow crustal levels, and generated a porphyry system through the addition of heat, volatiles and metals. Interaction between the underplated mafic magma and the overlying stagnant

magma chamber ranged considerably during the lifetime of the Black Mountain system: early underplating of the crystallized magma chamber generated intermediate partial melts that mixed with the underplating magma. Partial quenching of the hybrid magma released volatiles and metals into the base of the magma chamber in a fashion similar to that proposed by Maughan et al. (2002). However, a switch to a more extensional tectonic regime facilitated ascension of both the hybrid magma-derived volatile-rich fluids and the partial melt mixtures. Continued extensional tectonics and the establishment of magma pathways facilitated ascension of the underplating mafic melt, resulting in an increased presence at shallow levels within the porphyry system. This temporal variability is similar to that observed by Lickfold et al. (2007) for the porphyry systems at Northparkes, New South Wales. Similarly, the local structural control on magma emplacement at Black Mountain is mirrored by the model proposed for the Bingham porphyry system (Keith et al., 1998; Maughan et al., 2002).

8.3 Implications for Magmatism within the Baguio District

The onset of mineralization within the Baguio mineral district (concurrent with the generation and ascension of the hybrid mafic melt) at the beginning of the Pliocene indicates a contemporaneous shift in magma production within the arc (Chapter 5). The models of Yang et al. (1996), Bautista et al. (1996, 2001) and Hollings et al. (in press) dictate a major change in intra-arc geodynamics during the same time period, (Section 2.2). In particular, Hollings et al. (in press) noted that generation of the Liw-Liw Creek magmas were concurrent with subduction of the Scarborough seamount chain beneath Luzon. However, the distinct isotopic differences between the unradiogenic Liw-Liw Creek magmas and the radiogenic hybrid mafic magma suggest different generative histories. Given their radiogenic character (Chapter 5), the generation of the hybrid mafic magma may be sourced from melting of an influx of continental sediment to the sub-arc environment along the subducting South China Sea plate (Lo, 1989; Defant et al., 1989, 1990; McDermott et al., 1993; Fourcade et al., 1994; Yang et al., 1994) coupled with increased sub-arc temperatures as a byproduct of a slab tear (Yang et al., 1996; Bautista et al., 1996, 2001). Beyond this, the variety of magmatic implications for the proposed arc reversal, subduction of the aseismic Scarborough Ridge, formation of a slab

177

tear and/or shallowing of the subduction angle are beyond the scope of this thesis. However, the occurrence of such dynamic changes in the sub-arc environment would undoubtedly be manifested in the resultant magmatism. In the context of the Pliocene mineralization of the Baguio district, this is observable in the eastward younging direction of porphyry intrusive centers coupled with broadly increasing metal endowment (Waters and Gonzales, 2005). As the oldest and westernmost porphyry deposit in the district, the introduction of the fertile hybrid magma at Black Mountain is perhaps representative of a parental component for the younger east-lying deposits (Section 2.4). Aoki M., Comsti E.C., Lazo F.B. and Matsuhisha Y., 1993. Advanced argillic alteration and geochemistry of alunite in an evolving hydrothermal system at Baguio, northern Luzon, Philippines. Resource Geology, 43, 155-164.

Arnason J., 1992. Formation of zoned epidote in hydrothermal systems. Proceedings - International Symposium on Water-Rock Interaction, 7, 1473-1476.

Arnason J., 1993. Variables controlling epidote composition in hydrothermal and lowpressure regional metamorphic rocks. Abhandlungen der Geologischen Bundesanstalt, 49, 17-25.

Balce G.R., Encina R.Y., Momongan A. and Lara E., 1980. Geology of the Baguio district and its implication on the tectonic development of the Luzon Central Cordillera: Geology and Palaeontology of Southeast Asia, 21, 265-287.

Bautista B., 1996. Implications of Recent Philippines earthquakes to the seismotectonics of southern Philippines. Eos, Transactions, American Geophysical Union, 77 (46, Suppl.), 522.

Bautista B.C., Bautista M.L., Oike K., Wu F.T. and Punongbayan R.S., 2001. A new insight on the geometry of subducting slabs in northern Luzon, Philippines. Tectonophysics, 339, 279-310.

Bellon H., 2001. Miocene to Quaternary adakites and related rocks in western Philippine Arc sequences. Comptes Rendus de l'Academie des Sciences, Serie II. Sciences de la Terre et des Planetes, 333(6), 343-350.

Bouysse P. and Westercamp D., 1990. Subduction of Atlantic aseismic ridges and Late Cenozoic evolution of the Lesser Antilles island arc. Tectonophysics, 175, 349-380.

Bowman J., 1987. Chemical and isotopic evolution of hydrothermal solutions at Bingham, Utah. Economic Geology and the Bulletin of the Society of Economic Geologists, April, 82(2), 395-428.

Bureau of Mines and Geosciences, 1986. Geology and mineral resources of the Philippines, Volume 2 – Mineral resources: Bureau of Mines and Geosciences, Ministry of Natural Resources, Metro Manila, Philippines, 446.

Callow K.J., 1967. The geology of the Thanksgiving mine, Baguio district, Mountain Province, Philippines. Economic Geology, 60, 251-268.

Castillo P., 1999. Petrology and geochemistry of Camiguin Island, southern Philippines; insights to the source of adakites and other lavas in a complex arc setting. Contributions to Mineralogy and Petrology, January, 134(1), 33-51.

Cawthorn R., 1976. Some chemical controls on igneous amphibole compositions. Geochimica et Cosmochimica Acta, November, 40(11), 1319-1328.

Cloos M., 1993. Lithospheric buoyancy and collisional orogenesis; subduction of oceanic plateaus, continental margins, island arcs, spreading ridges, and seamounts. Geological Society of America Bulletin, June, 105(6), 715-737.

Comsti M.E.C., Villones R.I., de Jesus C.V., Natividad A.R., Rollan L.A. and Duroy A.C., 1990. Mineralization at the Kelly gold mine, Baguio district, Philippines: fluidinclusion and wall-rock alteration studies: *in* Hedenquist, J.W., White, N.C., and Siddeley, G. (eds.), Epithermal Gold Mineralization of the Circum-Pacific; Geology, Geochemistry; Origin and Exploration, I. Journal of Geochemical Exploration, 35, 297-340.

Conceicao R., 2005. Andean subduction-related mantle xenoliths; isotopic evidence of Sr-Nd decoupling during metasomatism. Lithos, June, 82(3-4), 273-287.

Cooke D.R. and Bloom M.S., 1990. Epithermal and subjacent porphyry mineralization, Acupan, Baguio District, Philippines: a fluid-inclusion and paragenetic study. Journal of Geochemical Exploration, 35, 297-340.

Cooke D.R., McPhail D.C. and Bloom M.S., 1996. Epithermal gold mineralization, Acupan, Baguio district, Philippines: geology, mineralization, alteration and the thermochemical environment of ore deposition. Economic Geology, 91, 243-272.

Cooke D.R., Wilson A.J., House M. J., Wolfe R. C., Walshe J.L., Lickfold V. and Crawford A.J., 2006. Alkalic porphyry Au-Cu and associated mineral deposits of the Ordovician to Early Silurian Macquarie Arc, NSW: Australian Journal of Earth Sciences.

Crawford A. J., Meffre S., Squire R. J., Barron L. M. and Falloon T. J., 2007. Middle and Late Ordovician magmatic evolution of the Macquarie Arc, Lachlan Orogen, New South Wales. Australian Journal of Earth Sciences, 54, 181–214.

De Guzman M.T., 1986. Geology and mineralization of the Balatoc diatreme, Acupan Mine, Benguet. Unpublished report, Benguet Consolidated, Inc., 66.

De Guzman M.T., 1988. Geology and gold mineralization of Acupan diatreme, Philippines: Unpublished poster display, Bicentennial Gold 88, Melbourne, 29.

De los Santos R. B., 1982. Geology of the Southwestern Baguio District. BMG Technical Information Series. Geology, 53, 17.

Defant M., Jacques D., Maury R., De Boer J. and Joron J.-L., 1989. Geochemistry and tectonic setting of the Luzon arc, Philippines. Geological Society of America Bulletin, 101, 663-672.

Defant M.J. and Drummond M.S., 1990. Derivation of some modern arc magmas by melting of young subducted lithosphere. Nature, 347, 662-665.

Deyell C.L. and Cooke D.R., 2003. Mineralogical and isotopic evidence for the genesis of the Kelly goldsilver deposit, Baguio District, Philippines: Diverse mineral assemblages in a hybrid epithermal system in Eliopoulos, D.G. (ed.) Mineral exploration and sustainable development. Proceedings of the 7th Biennial Meeting, Society for Geology Applied to Mineral Deposits, Milpress, Rotterdam, 4.

Dimalanta C. and Yumul G., 2003. Magmatic and amagmatic contributions to crustal growth of an island arc system: The Philippine example. International Geology Review, 45, 922-935.

Dunlap J., 2002. ⁴⁰Ar-³⁹Ar age determinations of hornblende and biotite samples from Mindanao and Luzon. Report R01-190 Part II and Final, March 2002, Research School of Earth Sciences, The Australian National University. Unpublished Report for Anglo American.

Durkee E.F. and Pederson S.L., 1961. Geology of Northern Luzon, Philippines. Bulletin of the American Association of Petroleum Geologists, 45, 137-168.

Femenias O., 2006. Calcic amphibole growth and compositions in calc-alkaline magmas; evidence from the Motru dike swarm (Southern Carpathians, Romania). American Mineralogist, January, 91(1), 73-81.

Fourcade S., Maury R.C., Defant M.J. and McDermott F., 1994. Mantle metasomatic enrichment versus arc crust contamination in the Philippines: Oxygen isotope study of Batan ultramafic nodules and northern Luzon arc lavas. Chemical Geology, 114, 199-215.

Gervasio F., 1971. Geotectonic development of the Philippines. Proceedings of the Pacific Science Congress, January, 12(1), 380.

Gregoire M., Jego S., Maury R. C., Polve M., Payot B., Tamayo R. A. Jr. and Yumul G. P. Jr., 2008. Metasomatic interactions between slab-derived melts and depleted mantle; insights from xenoliths within Monglo Adakite (Luzon Arc, Philippines). Lithos, July, 103(3-4), 415-430.

Gustafson L. and Hunt J., 1975. The porphyry copper deposit at El Salvador, Chile. Economic Geology and the Bulletin of the Society of Economic Geologists, August, 70(5), 857-912.

Hall R., 1996. Reconstructing Cenozoic SE Asia. In: Hall, R., and Blundell, D. (eds.), Tectonic evolution of SE Asia. Geological Society of London Special Publication, 106, 153-184.

Hall R., 1997a. Cenozoic plate tectonic reconstructions of SE Asia. In: Fraser, A., Matthews, S., and Murphy, R., (eds.), Petroleum Geology of SE Asia. Geological Society of London Special Publication, 126, 11-23.

Hall R., 1997b. Cenozoic tectonics of SE Asia and Australasia. Indonesia: Indonesian Petroleum Association : Jakarta, Indonesia.

Hall R., 2001. Cenozoic reconstructions of SE Asia and the SW Pacific: changing patterns of land and sea. In: Metclafe, L., Smith, J., Morwood, M., and Davidson, I., (Eds), Faunal and floral migrations and evolution in SE Asia-Australasia. A.A. Balkema (Swets & Zeitlinger Publishers) Lisse, 35-56.

Hammarstrom J. and Zen E., 1986. Aluminum in hornblende; an empirical igneous geobarometer. American Mineralogist, 71(11-12), 1297-1313.

Hattori K. and Keith J., 2001. Contribution of mafic melt to porphyry copper mineralization; evidence from Mount Pinatubo, Philippines, and Bingham Canyon, Utah, USA. Mineralium Deposita, 36(8), 799-806.

Hawthorne F. and Oberti R., 2007. Classification of the amphiboles. Reviews in Mineralogy and Geochemistry 67,1, 55-88.

Hedenquist J.W., Arribas A. Jr. and Reynolds T.J., 1998. Evolution of an intrusioncentered hydrothermal system: Far Southeast–Lepanto porphyry and epithermal Cu–Au deposits, Philippines. Economic Geology, 93, 373–404.

Holdaway M., 1972. Thermal Stability of Al-Fe Epidote as a Function of f (sub O2) and Fe Content. Contributions to Mineralogy and Petrology, 37(4), 307-340.

Hollings P., 2006. Whole Rock Geochemistry of the Baguio District. AMIRA-CODES P765 Final Report, December 2006. Section 2.3, 1-53.

Hollings P. and Cooke D., 2005. Tectonic Setting and Geological Evolution of Norther Luzon, Philippines. Northern Luzon Field Guide: P765 – Transitions and Zoning in Porphyry-Epithermal Districts: Indicators, Discriminators and Vectors. April 2005, Chapter 1, 1-40.

Hollings P., Wolfe R., Cooke D. and Waters P. (in press, 2010). Geochemistry of Tertiary igneous rocks of Northern Luzon, Philippines: evidence for a back arc-setting for alkalic porphyry copper-gold deposits and a case for slab roll-back? Economic Geology Special Issue – Porphyry and Epithermal Deposits of the Philippines and Indonesia.

Hollister L., Grissom G. C., Peters E. K., Stowell H. H. and Sisson V. B., 1987. Confirmation of the empirical correlation of Al in hornblende with pressure of solidification of calc-alkaline plutons. American Mineralogist, 72(3-4), 231-239.

Imai A., 2001. Generation and evolution of ore fluids for porphyry Cu-Au mineralization of the Santo Tomas II (Philex) deposit, Philippines. Resource Geology, 51, 71-96.

Jego S., Maury R.C., Polve M., Yumul G.P., Bellon H., Tamayo R.A. and Cotton J., 2005. Geochemistry of adakites from the Philippines: Constraints on their origins. Resource Geology, 55, 161-185.

Japan International Cooperation Agency, 1983. Report on Acupan-Itogon Geothermal Development. First Phase Survey. Unpublished Report, Japan International Cooperation Agency, 94.

Johnson M. and Rutherford M., 1989. Experimental calibration of the aluminum-inhornblende geobarometer with application to Long Valley Caldera (California) volcanic rocks. Geology, 17(9), 837-841.

Kay M. and Mpodozis C., 2002. Magmatism as a probe to the Neogene shallowing of the Nazca Plate beneath the modern Chilean flat-slab. Journal of South American Earth Sciences, 15(1), 39-57.

Keith J., Waite K., Christiansen E., Deino A. and Ballantyne G., 1997. Contributions of mafic alkaline magmas to the Bingham porphyry Cu-Au-Mo system, Utah. Abstracts with Programs. Geological Society of America, 29(6), 282.

Keith J., Christiansen E., Maughan D. and Waite K., 1998. The role of mafic alkaline magmas in felsic porphyry-Cu and Mo systems. Short Course Handbook, 26, 211-243.

Kelleher J. and McCann W., 1976. Buoyant zones, great earthquakes, and unstable boundaries of subduction. Journal of Geophysical Research, 81(26), 4885-4896.

Leake B., 1968. Amphibole from the Moine nappe in Skye. Scottish Journal of Geology, 4, Part 3, 287-289.

Leake B., 1978. Nomenclature of amphiboles. Canadian Mineralogist, 16, 4, 501-520.

Leake, B., Woolley A., Arps C., Birch W., Gilbert C., Grice J., Hawthorne F., Kato A., Kisch H., Krivovichev V., Linthout K, Laird J., Mandarino J., Maresch W., Nickel E., Rock N., Schumacher J., Smith D., Stephenson N., Ungaretti L., Whittaker E. and Guo Y., 1997. Nomenclature of amphiboles; Report of the Subcommittee on Amphiboles of the International Mineralogical Association, Commission on New Minerals and Mineral Names. American Mineralogist, 82(9-10), 1019-1037.

Leon M. and Militante-Matias P., 1991. Calcareous nannofossils from the Aksitero-Moriones area western part of Tarlac Province central Luzon Basin, Philippines. Journal of Nannoplankton Research, 13(2), 54.

Lickfold V., Cooke D., Smith S. and Ullrich T., 2003. Endeavour Copper-Gold Porphyry Deposits, Northparkes, New South Wales: Intrusive History and Fluid Evolution. Economic Geology, 98, 1607–1636

Lickfold V., Cooke D., Crawford A. and Fanning C., 2007. Shoshonitic magmatism and the formation of the Northparkes porphyry Cu - Au deposits, New South Wales. Australian Journal of Earth Sciences, 54:2, 417 – 444.

Liou J., 1973. Synthesis and Stability Relations of Epidote, Ca (sub 2) Al (sub 2) FeSi (sub 3) O (sub 12) (OH). Journal of Petrology, 14(3), 381-413.

Lowell D. and Guilbert J., 1970. Lateral and vertical alteration-mineralization zoning in porphyry ore deposits. Economic Geology and the Bulletin of the Society of Economic Geologists, 65(4), 373-408.

Maleterre P., 1989. Histoire, sedimentation, magmatique, tectonique et metallogenique d'un arc oceanique deforme en regime de transpression. PhD Thesis Universite de Bretagne Occidentale, Brest.

Margoum A., 2002. Géochimie et géochronologie du magmatisme de la région de Baguio (Ile de Luzon, Philippines). Mémoire de DEA Géosciences Marines – EDSM. Université Bretagne Occidentale, Brest.

Martin R., 2007. Amphiboles in the Igneous Environment. Reviews in Mineralogy and Geochemistry; Amphiboles: Crystal Chemistry, Occurrence, and Health Issues. 67, Ch. 9, 323–358.

Maughan D., Keith J., Christiansen E., Pulsipher T., Hattori K. and Evans N., 2002. Contributions from mafic alkaline magmas to the Bingham porphyry Cu–Au –Mo deposit, Utah, USA. Mineralium Deposita 37, 14 - 37.

Maury R., Defant M. and Bellon H., 1998. Temporal geochemical trends in northern Luzon arc lavas (Philippines: implications on metasomatic processes in the island arc mantle. Bulletin de la Societe Geologique de France, 169, 69-80.

McCabe R., Almasca J. and Diegor W., 1982. Geologic and paleomagnetic evidence for a possible Miocene collision in western Panay, Central Philippines. Geology, 10, 325-329.

McCann W. and Sykes L., 1984. Subduction of aseismic ridges beneath the Caribbean plate: implications R~r the tectonics and seismic potential of the northeastern Caribbean. Journal of Geophysical Research, 89(B6), 4493-4519.

McCulloch M. and Gamble A., 1991. Geochemical and geodynamical constraints on subduction zone magmatism. Earth and Planetary Science Letters, 102(3-4), 358-374.

McDermott F. and Hawkesworth C., 1991. Th, Pb, and Sr isotope variations in young island arc volcanics and oceanic sediments. Earth and Planetary Science Letters, 104(1), 1-15.

McDermott F., Defant M., Hawkesworth C., Maury R. and Joron J., 1993. Isotope and trace element evidence for three component mixing in the genesis of the North Luzon arc lavas (Philippines). Contributions to Mineralogy and Petrology, 113, 9-23.

McGeary S., Nur A. and Ben-Avraham Z., 1985. Spatial gaps in arc volcanism: the effect of collision or subduction of oceanic plateaus. Tectonophysics, 119, 195-221.

Meyer C. and Hemley J., 1967. Wall rock alteration. Chapter 6. International: Holt, Rinehart and Winston : New York, Toronto, and London, International.

Mitchell A. and Leach T., 1991. Epithermal Gold in the Philippines. Island Arc Metallogenesis, Geothermal Systems and Geology. Academic Press Geology Series, London, 457.

Nur A. and Ben-Avraham Z., 1983. Volcanic gaps due to oblique consumption of aseismic ridges. Tectonophysics, 99, 355-362.

Nur A. and Ben-Avraham Z., 1989. Oceanic plateaus and the Pacific ocean margins. In: Z. Ben-Avraham (Editor), The Evolution of the Pacific Ocean Margins. Oxford Univ. Press, New York. NY, 3-19.

Payot B., Jego S., Maury R., Polve M., Gregoire M., Ceuleneer G., Tamayo E.A., Yumul G., Bellon H. and Cotton J., 2007. The oceanic substratum of Northern Luzon: Evidence from xenoliths within Monglo adakite (the Philippines). Island Arc, 16, 276-290.

Peccerillo A. and Taylor S., 1976. Rare earth elements in the East Carpathian volcanic rocks. Earth and Planetary Science Letters, 32(2), 121-126.

Pena R., 1998. Further notes on the stratigraphy of the Baguio District: Journal of Geological Society of the Philippines, Vol. LIII, 3-4, 141-157

Pena R. and Reyes M., 1970. Sedimentological study of a section of the Upper Zig-Zag Formation along Bued River, Tuba, Benguet, Geological Society of the Philippines, 24, 1-19.

Polve M., Maury R.,, Jego S., Bellon H., Margoum A., Yumul G., Payot B., Tamayo R. and Cotton J., 2007. Temporal geochemical evolution of Neogene magmatism in the Baguio Gold-Copper mining district (Northern Luzon, Philippines). Resource Geology, 57, 197-218.

Rae A., Cooke D., Phillips D. and Zaide-Delfin M., 2004. The nature of magmatism at Palinpinon geothermal field, Negros island, Philippines: implications for geothermal activity and regional tectonics. Journal of Volcanology and Geothermal Research; 129, 321-342.

Rollinson H., 1993. Total alkalis versus silica (Na2+K2O vs SiO2) general igneous rocks classification diagram. Using Geochemical Data, 49-51.

Sajona F. and Maury R., 1998. Association of adakites with gold and copper mineralization in the Philippines. Comptes Rendus Academy Science Paris. Sciences de la Terre et des Planetes, 326, 27-34.

Sajona F., Maury, R., Bellon, H., Cotton, J., Pubelier, M., and Rangin., C., 1993. Initiation of subduction and the generation of slab melts in western and eastern Mindanao, Philippines. Geology, 21, 1007-1010.

Sajona, F., Bellon, H., Maury, R., Pubelier, M., Cotton, J., and Rangin., C., 1994. Magmatic response to abrupt changes in tectonic setting: Pliocene-Quaternary calc alkaline lavas and Nb-enriches basalts of Leyte and Mindanao (Philippines). Tectonophysics, 237, 47-72.

Sajona, F., Maury, R., Bellon, H., Cotton, J., and Defant, M.J., 1996. High field strength element enrichment of Pliocene-Pleistocene island arc basalts, Zamboanga Peninsula, Western Mindanao, Philippines. Journal of Petrology, 37, 693-726.

Sajona F.G., Bellon, H., Maleterre P., Ringenbach, J.C., Billedo, E.B., David, S.D., Stephan, J.F., Delteil, J., Feraud, G., Winter, W. and Cotton, J., 1999. Time and space geochemical evolution of magmatism in Luzon (Philippines) and its geodynamic implications. Unpublished manuscript.

Saunders A., Norry M. and Tarney J., 1988. Origin of MORB and chemically-depleted mantle reservoirs; trace element constraints. Journal of Petrology, 415-445.

Sawkins F., O'Neill J. and Thompson J., 1979. Fluid inclusion and geochemical studies of vein gold deposits, Baguio district, Philippines. Economic Geology, 74, 1420-1434.

Schaffer P., 1956. Progress report on the geology of the Baguio district, Philippines. Philippines Society of Mining, Metallurgical, Geological Engineers Mining Newsletter. 5, 5.

Schmidt M., 1992. Amphibole composition in tonalite as a function of pressure; an experimental calibration of the Al-in-hornblende barometer. Contributions to Mineralogy and Petrology, 110, 304-310.

Shannon, J., 1979. Igneous petrology, geochemistry and fission track ages of a portion of the Baguio Mineral District, Northern Luzon, Philippines: Unpublished MSc. Thesis, Golden, Colorado, Colorado School of Mines, 173.

Shikazono N., 1984. Composition variations in epidote from geothermal areas. Geochemical Journal, 18(4), 181-187.

Sillitoe R., 1972. A Plate Tectonic Model for the Origin of Porphyry Copper Deposits. Economic Geology and the Bulletin of the Society of Economic Geologists, 67(2), 184-197.

Sillitoe R., 1973. The tops and bottoms of porphyry copper deposits. Economic Geology and the Bulletin of the Society of Economic Geologists, 68(6), 799-815.

Sillitoe R., 1989. Gold deposits in western Pacific island arcs; the magmatic connection. Economic Geology Monographs, 6, 274-291.

Sillitoe R., 2000. Gold-rich porphyry deposits; descriptive and genetic models and their role in exploration and discovery. Reviews in Economic Geology, 13, 315-345.

Sillitoe R., 2010. Porphyry copper systems. Economic Geology and the Bulletin of the Society of Economic Geologists, 105(1), 3-41.

Sillitoe R. and Gappe I., 1984. Philippine porphyry copper deposits: geologic setting and characteristics: Technical Publication, United Nations Development Programme, Committee for Co-ordination of Joint Prospecting for Mineral Resources in Asian Offshore Areas (CCOP), 14-89.

Smith W. and Eddingfield F., 1911. Additional notes on the economic geology of the Baguio Mineral District. Philippine Journal of Sciences, 6, 429-445.

Spieler O., Kennedy B., Kueppers K., Dingwell D., Scheu B. and Taddeucci J., 2003. A fragmentation threshold for the initiation and cessation of explosive eruptions. Eos, Transactions. American Geophysical Union, 84(46), AbstractV51B-01.

Taylor H., 1974. The Application of Oxygen and Hydrogen Isotope Studies to Problems of Hydrothermal Alteration and Ore Deposition. Economic Geology and the Bulletin of the Society of Economic Geologists, 69(6), 843-883.

UNDP, 1987. Geology and mineralization in the Baguio area, Northern Luzon. UNDP BMG Technical report 5, 82.

Vogt P., 1973. Subduction and aseismic ridges. Nature, 241, 189 191.

Waters P., 1999. Exploration Potential of the Nugget Hill Cu-Au Porphyry Prospect, Baguio District, Philippines. Unpublished Internal Anglo American Report PW-99-1, 15. Waters P. and Gonzales R., 2005. Geological Setting and Mineral Deposits of the Baguio Mineral District. AMIRA-CODES P765 Philippines Field Guide, April 2005. Chapter 6, 41-63.

Waters P., Cooke D., Gonzales R. and Phillips D., in press, 2010. Porphyry and epithermal deposits and ⁴⁰Ar-³⁹Ar geochronology of the Baguio district, Philippines. Economic Geology Special Issue – Porphyry and Epithermal Deposits of the Philippines and Indonesia.

Waters P., Gonzales R. and Cooke D., 2006. Geological setting and mineral deposits of the Baguio district. AMIRA-CODES P765 Final Report, December 2006. Section 2.2, 1-28.

White W. and Patchett J., 1984. Hf-Nd-Sr isotopes and incompatible element abundances in island arcs; implications for magma origins and crust-mantle evolution. Earth and Planetary Science Letters, 67(2), 167-185.

Wilson A., Cooke D. and Harper B., 2003. The Ridgeway gold-copper deposit; a highgrade alkalic porphyry deposit in the Lachlan fold belt, New South Wales, Australia. Economic Geology and the Bulletin of the Society of Economic Geologists, 98(8), 1637-1666.

Yang T., Lee T., Chen C., Cheng S., Knittel U., Punongbayan R. and Rasdas A., 1996. A double island arc between Taiwan and Luzon: consequence of ridge subduction. Tectonophysics, 258, 85-101.

Yang T., l,ee T., Chen C. and Kurz. M., 1994. Geochemical variations along the North Luzon Arc (Taiwan): An example of arc magmatism during arc-continent collision. Annual Meeting of the Geological Society of America, Seattle, WA (abstract).

Yumul G., Manjoorsa M. and Datuin R., 1995. Baguio Mining District, Luzon, Philippines: From marginal basin to mature island arc setting. II. Geochemistry of the plutonic rocks. Journal of the Geological Society of the Philippines, 50, 1-20.

Yumul G., Dimalanta C., Bellon H., Faustino D., De Jesus J., Tamayo R. and Jumawan F., 2000. Adakitic lavas in the Central Luzon back-arc region, Philippines: lower crustal partial melting products?

Yumul G., Dimalanta C., Tamayo R. and Maury R., 2003a. Collision, subduction and accretion in the Philippines: A synthesis. The Island Arc, 12, 77-91.

Yumul G., Dimalanta C., Tamayo R. and Bellon H., 2003b. Silicic arc volcanism in Central Luzon, the Philippines: Characterisation of its space, time and geochemical relationships. The Island Arc, 12, 207-218.

Zindler A. and Hart S., 1986. Chemical geodynamics. Annual Review of Earth and Planetary Sciences, 14, 493-571.

1.1 U-Pb Geochronology

New U-Pb dates for the intrusive rocks associated with the Black Mountain Southeast deposit were produced by the Pacific Centre for Isotopic and Geochemical Research at the Department of Earth and Ocean Sciences, University of British Columbia.

Zircon was separated from samples using conventional crushing, grinding, and Wilfley table techniques, followed by final concentration using heavy liquids and magnetic separations. Mineral fractions for analysis were selected on the basis of grain quality, size, magnetic susceptibility and morphology. All zircon was air abraded prior to dissolution to minimize the effects of post-crystallization Pb-loss, using the technique of Krogh (1982). Single zircon grains were dissolved in sub-boiled 48% HF and 14 M HNO₃ (ratio of ~10:1, respectively) in the presence of a mixed 233-235U-205Pb tracer for 40 hours at 240°C in 300 mL PFA or PTFE or microcapsules contained in high pressure vessels (Parr[™] acid digestion vessels with 125 mL PTFE liners). Sample solutions were then dried to salts at ~130°C. Zircon residues were redissolved in ~50 mL of sub-boiled 6.2 M HCl for 12 hours at 210°C, again in high-pressure vessels. These solutions were transferred to 7 mL PFA beakers, dried to a small droplet after addition of 2 mL of 0.5 N H3PO4. Samples were loaded on single, degassed zone refined Re filaments in 5 mL of colloidal silicic acid - phosphoric acid emitter (Gerstenberger and Haase, 1997). Isotopic ratios were measured using a modified single collector VG-54R thermal ionization mass spectrometer equipped with an analogue Daly photomultiplier. All measurements were done in peak-switching mode on the Daly detector. Analytical blanks during the course of this study were 0.2 pg for U and for Pb 0.5-1.5 pg. U fractionation was determined directly on individual runs using the 233-235U tracer, and Pb isotopic ratios were corrected for fractionation of 0.23%/amu, based on replicate analyses of the NBS-982 Pb standard and the values recommended by Thirlwall (2000). Reported precisions for Pb/U and Pb/Pb dates were determined by numerically propagating all analytical uncertainties through the entire age calculation using the

technique of Roddick (1987). Standard concordia diagrams were constructed and regression intercepts, concordia ages and weighted means calculated with Isoplot 3.00 (Ludwig, 2003). All errors are quoted at the 2-sigma level unless otherwise noted.

1.2⁴⁰Ar-³⁹Ar Geochronology

Performed at the College of Oceanic and Atmospheric Sciences, Oregon State University, Corvallis, Oregon.

Incremental heating 40Ar/39Ar age determinations were performed on crystalline groundmass separates using a CO2 laserprobe combined with a MAP-215/50 mass spectrometer at Oregon State University (Corvallis). Sample preparation and acid leaching are described in Koppers et al. (2000). The mass spectrometer is a 90-sector instrument with a Nier-type source with an allmetal extraction system for 40Ar/39Ar age determinations. It has an electron multiplier for high sensitivity and an electrostatic analyzer with adjustable collector slit for an effective resolution (600) of Ar peaks from small hydrocarbon peaks. For incremental heating the system is equipped with a Merchantek integrated CO² laser gas extraction system connected to an ultra-clean gas cleanup line (1000 cc; Zr-Al getters). Irradiated groundmass samples were loaded into Cu-planchettes designed with a variety of pans that hold up to 50 mg of material, which are then pumped within a sample chamber fitted with a ZnSe window transparent to the CO² laser wavelength. Software allows for scanning across samples in a preset pattern with a defocused beam, to evenly heat the material. Ion beam currents are measured with the electron multiplier at m/z = 35, 36, 37, 38, 39, 40 and intervening baselines with an 8.5 digit integrating HP multimeter. The multiplier is operating at 2050 Volt with a system sensitivity of $4x10^{14}$ mol/volt. Peak decay is typically less than 10% during analyses and the regressed peak heights against time (normally) follow first-order and second-order polynomial fits. The background for the mass spectrometer (subsequent to 20 min isolation from pumps) is 1×10^{18} mol at m/z = 36, 2 x 10^{18} mol at m/z = 39 and 2 x 10^{16} mol at m/z = 40. The average extraction line blank is 4×10^{19} mol at m/z = 36 and 2 $x10^{16}$ mol at m/z = 40. Mass discrimination (1.0149 ± 0.0012 amu1) is monitored using zero age basaltic glass. Estimated uncertainties for the J-values are between 0.3-0.4%

standard deviation. Sample irradiation was carried out using the TRIGA CLICIT at the OSU reactor facility for 6 hours.

1.3 Whole Rock Geochemistry

Whole rock composition analysis protocols (Anglo American package AA group LITHO, ACME Lab, Vancouver, Canada).

	Unit	Detee. Limit	Method code		Unit	Detec. Limit	Method code		Unit	Detec. Limit	Method code
SiO ₂	%	0.02	G4A	Cs	ppm	0.1	G48	Мо	ppm	0.01	GIF-MS
Al ₂ O ₃	%	0.03	G4A	Ga	ppm	0.5	G4B	Cu	ppm	0.01	GIF-MS
Fe_2O_3	%	0.04	G4A	Hf	ppm	0.5	G4B	Pb	ppm	0.01	GIF-MS
MgO	3% M	0.01	G4A	Nb	ppm	0.5	G4B	Zn	ppm	0.1	GIF-MS
CaO	%	0.01	G4A	Rb	ppm	0.5	G4B	Ag	ppb	2	GIF-MS
Na ₂ O	%	0.01	G4A	Sn	ppm		G4B	Ni	ppm	0.1	GIF-MS
K_2O	%	0.04	G4A	Sr	ppm	0.5	G4B	Co	ppm	0.1	GIF-MS
TiO ₂	2/0	0.01	G4A	Ta	ppm	0.1	G4B	Mn	ppm	1	GIF-MS
P_2O_3	9 <u>/</u> 4	0.01	G4A	Th	ppm	0.1	G4B	As	ppm	0.1	GIF-MS
MnO	%	0.01	G4A	U U	ppm	0.1	G4B	Au	ppb	0.2	GIF-MS
Cr_2O_2	%	0.001	G4A	v	ppm	5	G4B	Cd	ppm	0.01	GIF-MS
Ba	ppm	0.5	G4A	w	ppm	0.1	G4B	Sb	ppm	0.02	GIF-MS
Ni	ppm	10	G7TD	Zr	ppm	0.5	G4B	Bi	ppm	0.02	GIF-MS
Se	ppm	0.1	G4A	Y	ppm	0.1	G4B	Cr	ppm	0.5	GIF-MS
LOI	%	0.1	G4A	La	ppm	0.5	G4B	В	ppm	1	GIF-MS
Total C	%	0.02	G4A	Ce	ppm	0.5	G4B	п	ppm	0.02	GIF-MS
Total S	%	0.02	G4A	Pr	ppm	0.02	G4B	Hg	dqq	5	GIF-MS
				Nd	ppm	0.4	G4B	Se	ppm	0.1	GIF-MS
				Sm	ppm	0.1	G4B	Te	ppm	0.02	GIF-MS
				Eu	ppm	0.05	G48	Ge	ppm	0.1	GIF-MS
Au_G3B	ppb	2	G3B	Gd	ppm	0.05	G4B	ln	ppm	0.02	GIF-MS
Pt_G3B	ppb	3	G3B	Tb	ppm	0.1	G4B	Re	ppb	1	GIF-MS
Pd_G3B	ppb	2	G3B	Dy	ppm	0.05	G4B	Be	ppm	0.1	GIF-MS
				Ho	ppm	0.05	G4B	Li	ppm	0.1	GIF-MS
				Er	ppm	0.05	G4B	Pd	ppb	10	GIF-MS
				Tm	ppm	0.05	G4B	Pt	ppb	2	GIF-MS
				Yb	ppm	0.05	G48		a 14 .		
				La	ppm	0.01	G4B				

ACME Laboratories whole rock analysis package. (LOI = loss on ignition; Total C = total carbon; Total S = total sulfur)

Method G4A-G4B: A 0.2g sample split is fused at 1000°C with 1.5g of a 80:20 lithium metaborate/tetraborate mix. The cooled bead is digested in 100 mL of 5% HNO3. ICP-ES analysis determines major element concentrations reported as the common oxides. Loss on Ignition (LOI) is report as % weight loss on a 1g split is ignited at 1000°C. LECO analysis determines total C and S on a 0.2g sample split. The same whole rock fusion

solution is analysed by ICP-MS (Perkin Elmer Elan 6000) to determine absolute concentrations of these trace elements.

Method 1F-MS: A 1g subsample is digested in 6 mL of hot (95°C) modified Aqua Regia (1:1:1 HCl:HNO₃:H₂O) for 1 hour, cooled and made to 20 mL volume with 5% HCl. Solution is analysed by ICP-MS (Perkin Elmer Elan 6000 or 9000). *Some minerals of these elements may be only partly attacked. This method is effective in dissolving sulfides and other minerals soluble is strong acid such as alunite and carbonates but it may only dissolve silicates partially. Comparing with a granitic standard (TASGRAN), a basaltic standard (TASBAS), a soil power standard (GXR-2), and a copper mill-head powder standard (GXR-4) reveals that the ACME results are 0-70% lower than accepted values. In particular, Pb is 18-69% lower, but if Pb is mostly in alunite, then the error should be smaller as alunite will dissolve; Mercury is 1-10% lower.

Method G3B: A 30g sample split is custom mixed with PbO fire assay fluxes and fired for 45 minutes at 1050°C. Molten Pb + slag is poured into an iron mold, cooled and Pb button recovered. Heating at 950°C in a MgO cupel renders a Ag \pm Au, Pt, Pd dore bead. The bead is parted in hot HNO3, digested by adding HCl and aspirated into a Jarrel Ash Atomcomp 875 ICP-ES to determine Au, Pt and Pd. Upper limits = 10 ppm.

Method G7TD - A 0.5g sample split is digested in 20 mL of 4-Acid solution $(HNO_3:HClO_4:HF:H_2O)$ at 200°C and taken to dryness. Residue is dissolved in 16 mL of 50% HCl at ~95°C for 1 hour then made to volume in a 100 mL volumetric flask with 5% HCl. ICP-ES analysis determines total Ni

1.4 Rb/Sr and Sm/Nd Isotope Geochemistry

Performed at Carleton University Laboratories, Ottawa, Ontario.

Sample Dissolution: Between 100 and 200 milligrams of powder are dissolved in 50% HF-12N HNO₃, then attacked with 8N HNO₃ and finally 6N HCl. The residue is taken up in 1N HBr for Pb/Sr/Nd, or 2.5N HCl for Sr/Nd only.

Rb/Sr: The sample, dissolved in 2.5N HCl, is pipetted into a 14-ml Bio-Rad borosilicate glass chromatography column containing 3.0 ml of Dowex AG50-X8 cation resin. Rb and Sr are eluted in succession using 2.5 N HCl. The rare earth elements are then eluted using 6N HCl. The REE solution is dried and the residue dissolved in 0.26N HCl.

Total procedural blanks for Sr are < 250 picograms. We have two mixed ⁸⁷Rb/⁸⁴Sr spikes, one for felsic rocks and another for mafic to intermediate rocks. Sr is loaded onto a single Ta filament with H_3PO_4 and is run at filament temperatures of 1380-1600°C. Isotope ratios are normalized to ⁸⁶Sr/⁸⁸Sr = 0.11940 to correct for fractionation. Two standards are run at Carleton, NIST SRM987 (TRITON: ⁸⁷Sr/⁸⁶Sr = 0.710234 ± 14, n=22, Sept 08 – Aug 09) and the Eimer and Amend (E&A) SrCO₃ (TRITON – not enough data available at this point). Rb is loaded with H₃PO₄ onto one side of a double Re filament assembly and run at temperatures of 1250-1300 °C. No correction for fractionation is made.

Sm/Nd: Samples are dissolved in 0.26N HCl and loaded onto Eichrom Ln Resin chromatographic columns containing Teflon powder coated with HDEHP [di(2-ethylhexyl) orthophosphoric acid, *Richard et al.*, 1976]. Nd is eluted using 0.26N HCl, followed by Sm in 0.5N HCl.

Total procedural blanks for Nd are < 50 picograms; < 6 picograms for Sm. Samples are spiked with a mixed ¹⁴⁸Nd-¹⁴⁹Sm spike prior to dissolution. Concentrations are precise to $\pm 1\%$, but ¹⁴⁷Sm/¹⁴⁴Nd ratios are reproducible to 0.5%. Samples are loaded with H₃PO₄ on one side of a Re double filament, and run at temperatures of 1700-1800 °C. Isotope ratios are normalized to ¹⁴⁶Nd/¹⁴⁴Nd = 0.72190. Analyses of the USGS standard BCR-1 yield Nd = 29.02 ppm, Sm = 6.68 ppm, and ¹⁴⁶Nd/¹⁴⁴Nd = 0.512668 \pm 20 (n=4). The international La Jolla standard produced: <u>TRITON</u>: ¹⁴³Nd/¹⁴⁴Nd = 0.511847 \pm 7, n = 26 (Feb 2005 – June 2007). Internal lab standard = 0.511818 \pm 8, n = 28 (Feb 2005-June 2007) and 0.511819 \pm 10 n = 94 (Feb 2005 – Aug 2009).

1.5 Electron Microprobe (University of Tasmania)

Conducted at the Center of Excellence in Ore Deposit Research (CODES), University of Tasmania, Hobart, Tasmania.

Instrumentation: Cameca SX100 Electron Microprobe

1.6 Electron Microprobe (Massachusetts Institute of Technology)

Conducted at the Earth, Atmosphere and Planetary Sciences division of MIT University, Boston, Massachusetts.

Instrumentation: JEOL JXA-733 Electron Microprobe

1.7 Laser Ablation-Inductively Coupled Plasma Mass Spectrometry

Conducted at the Center of Excellence in Ore Deposit Research (CODES), University of Tasmania, Hobart, Tasmania.

Laser Ablation Spot Analysis

(Modified after Baker, unpublished, 2010)

Samples selected for mineral chemical analyses were first prepared as epoxy-mounted 1inch diameter round mounts. Epidote bearing veins and individual grains of interest within each sample were then selected via reflected light petrography.

The internal standard (IS) values for major elements (Ca, Fe, Al etc.) were then determined using the Cameca SX100 Electron Microprobe housed at the University of Tasmania Central Science Laboratory. A single internal standard measurement was made per sample for epidote due to its reasonably consistent major element chemistry.

Raw mineral chemical data acquisition was undertaken for selected spot analyses by LA-ICPMS. During this study two instruments were used: an Agilent 7500cs Inductively Coupled Plasma-Mass Spectrometer (ICP-MS) with an attached Resonetics M50 Excimer laser ablation system, or an Agilent 7500a ICPMS with an attached New Wave 193 nm solid state laser ablation system. A typical analytical run consisted of the analysis of several unknown mineral samples, bracketed by four analyses of an external

standard (ES) material of known composition (NIST-612), with two ES analyses conducted before and two after the unknowns to correct for analytical drift over the course of the analytical run. The number of unknown analyses between the ES analyses was generally dictated by time: a rule of 1.5 hours between ES runs was adhered to. Analytical conditions for individual LA-ICPMS spot analyses included a laser spot size of ~35 μ m, laser energy of 3-4 J/cm² and a laser pulse rate of 10 Hz. The procedure for a typical spot analysis involved initial measurement of the carrier-gas background (either Ar or He) for ~30 seconds, followed by measurement of ablated sample material for ~60 seconds. Thirty-five elements were analyzed: Na, Mg, Al, K, Ca, Ti, V, Mn, Fe, Cu, Zn, Ga, As, Sr, Y, Zr, Mo, Sn, Sb, Ba, La, Ce, Pr, Nd, Sm, Eu, Gd, Dy, Er, Yb, Lu, Pb, Bi, Th, and U. Due to sample-destructive nature of the analytical procedure, multiple analyses on a single spot were not possible. Minerals less than $\sim 50 \ \mu m$ in diameter were generally not analyzed. The relatively long ablation time (~60 seconds) was necessary in order to minimize the analytical uncertainty for each spot analysis and therefore lower the detection limits for analyte elements. Longer ablation periods also enable the easier recognition of growth zones and inclusions within the mineral of interest, or where the laser beam has ablated through the mineral. These undesirable sections of the ablation period can then be screened out during the data reduction process to give a relatively clean signal.

The conversion of raw mineral chemical data to element concentrations was a multi-step process. The Laser Macro V1 automated spreadsheet (developed in 2006) was used exclusively. Raw data (measured in counts per second and recorded as .csv files) was imported into the Laser Macro V1 spreadsheet, with the four ES analyses (the two to begin the sample run and the two to end the sample run) first, followed by up to 40 unknown analyses. This established a baseline for drift of the machine during the ~1.5 hour session, as well as an assessment of data quality (mentioned above). During the importing of .csv data files, the user was able to run visual quality control, noting consistent counts per second over time (indicative of a good analysis) versus variant counts per second over time (indicative of a poor analysis). A final page was used to enter an internal standard value for the mineral analyzed in order to quantify the counts per second data. Internal standard element values were determined from correlative

microprobe spot analyses based on their consistency throughout individual samples: Ca was used for epidote and plagioclase feldspar, whereas Al was used for hornblende.

Laser Ablation Chemical Mapping

(Modified after Large et al., 2009)

Chemical imaging of selectable rectangular areas on a sample was performed to highlight zoning of trace elements within mineral grains of interest. The chemical imaging was performed by ablating sets of parallel lines in a grid across the sample. Beam size was 15-30µm, line spacing was the same size as the beam, laser pulse rate was 10Hz, and rastering was generally set at 15-30µm per second (again depending on beam size). This yielded chemical map resolution broadly equivalent to one pixel laser per spot size. Individual maps generally took between 45 minutes and 1.5 hours, with ES standard runs both before and after each map. The same suite of 35 elements were analyzed during chemical mapping as for spot analyses.

Data reduction was performed in-house by the CODES laboratory staff, and included: (1) ICPMS sensitivity drift correction for each element individually, based on the standard measurements before and after image acquisition; (2) application of a median filter to remove spikes originating from counting statistics; (3) subtraction of the average background for each element from the filtered counts; (4) assignment of the standard deviation value for each element with background-corrected counts below the standard deviation on the average background; and (5) production of images for each element using a logarithmic color scale.

BA08GS026 BMP SE Pre-BMP	56.17 0.75 6.79 0.19 4.71 8.10 3.05 0.20	446.23 872.88 872.88 872.88 19.30 19.30 11.40 1.50 1.50 1.50 1.50 1.50 1.50 1.50 1.5	0.33 1.45	3 40
BA08GS025 BA08 BMP SE BMP PHD Pre-B	58.02 17.12 0.63 0.11 0.11 2.96 6.07 3.73 0.17	741.88 741.88 741.88 741.88 303.99 303.99 303.99 303.99 14.40 17.40 17.40 17.40 17.40 17.40 17.40 17.40 10.55 10.5	0.39 0.89	3 40
BA08GS023 BA08 BMP SE BMP PHD PHD	59.03 0.60 17.12 6.22 0.09 3.11 5.33 3.81 1.59 0.17	3397.00 741.88 741.88 741.88 111.60 111.60 111.60 111.60 111.60 112.00 12.000 12.000 12.000 12.0000000000	0.13 1.68	02.2
BA08GS022 BA0 BMP SE BMF AM PHD	43.08 1.04 1.05 0.18 9.04 2.25 2.65 2.25 0.23	6234.80 1003.72 1003.72 13.70 14.80 14.80 14.80 15	1.37 0.02	8 10
GS021 SE	47.78 0.97 9.70 9.70 0.17 4.19 8.0.8 8.0.8 8.18 2.03	S815.15 1255.55 7510 25.70 25.70 25.70 25.70 25.70 10.25 25.20 23.80 20.000 20.000 20.000 20.00000000	0.74	4 40
BA08GS020 BA08 BMP SE BMP 1 PHD HMG	60.58 0.72 5.97 5.97 3.20 3.57 1.20 1.20 0.21	 4316 40 5316 40 536 50 536 50 536 50 536 50 536 50 530 50 540 50	0.33 0.08	2.50
BMP SE BM BMP SE BM PHD PHI	62.12 0.67 15.53 6.50 6.50 3.11 3.97 3.97 1.82 3.97 0.18	4016.65 4820 8820 8829 88290 88290 88290 13300 16000 16000 16000 113000 1130000 113000 113000 1130000 1130000 113000 113000	0.07	1.20
BAUSGSOIS BA BMP SE BM AM PHI	5121 0.73 729 729 729 729 729 729 725 725 725 726 721 720 721 720 721 720 721 720 720 720 720 720 720 720 720 720 720	4376.35 916.45 916.45 916.45 11.30 11.30 239.60 11.3000 11.30000 11.30000 11.30000 11.30000 11.30000 11.30000 11.300000 11.30000000000	1.12 0.01	7.20
BA08GS014 BA BMP SE BM Pugo AM	51.31 0.76 8.93 5.57 9.18 9.18 2.97 2.97 0.07	4556.20 305.48 37.60 17000 17000 17000 232.66 86.00 86.00 86.00 86.00 86.00 86.00 86.00 17.00 11	0.09 0.45	1.60
BMP SE BM PHD Pug	59.22 0.76 6.54 6.54 8.46 6.46 6.46 6.46 6.46 6.46 6.45 6.45 6	4556.20 515.60 515.60 515.70 515.70 515.70 515.70 515.70 517.90 527.00 527.00 527.00 527.00 527.00 527.00 527.00 527.00 520.	0.03 0.03	06.0
BMP SE BM	76.72 0.37 11.58 2.36 0.02 1.19 2.98 2.98 0.68	2218.15 905.48 905.48 905.60 111.00 91.00 91.00 91.00 91.00 91.00 91.00 91.00 91.00 92.04 92.04 92.04 92.05 92.04 92.00 92.	0.10 0.23	1.20
BAUGGSULL BA BMP SE BM HMG EM	49.78 0.90 9.12 9.12 3.99 3.12 3.12 3.12 1.18	53395.50 12.50 22.50	0.10 0.01	4.00
AP SE BN AG clot Hb	39.20 2.20 15.00 13.21 14.18 14.18 14.18 14.18 1.74 1.74 0.45 0.08	13139.00 3439.00 35.70 55.70 55.70 55.70 55.70 60.20 60.10 1.1000 1.10000 1.10000 1.10000 1.10000 1.10000 1.10000 1.10000 1.10000 1.100000 1.100000 1.10000	10.0	2.30
APSE BA	59.12 0.71 6.03 6.03 6.03 0.11 2.93 3.86 5.53 3.86 1.69 0.22	4256.45 4256.45 15.0000 15.000 10.0000 10.00000 10.00000 10.00000 10.	0.17 0.01	1.30
BMP SE BM PHD PHD PHI	55.81 0.92 7.67 7.67 7.67 7.67 7.67 3.91 1.10 1.10	5515.40 5515.40 14.40 14.40 14.40 23.2.80 23.2.80 23.2.80 23.2.00	0.03 0.02	1.30
BAUSGSOU4 BA BMP SE BN HMG PH	49.81 0.99 9.68 9.68 4.30 8.59 1.55 1.55	9935.65 935.65 11732.82 235.06 235.06 235.06 335.06 335.06 335.06 335.06 335.06 355	0.16 0.04	2.10
BAUSCOUUS BA BMP SE BA AM HA	43.61 0.86 16.78 0.76 0.15 9.16 11.01 2.17 0.08 0.08	2335.57 2335.68 2535.68 2535.68 2535.68 2535.68 2535.69 2536.73 2530.7	0.49 0.01	5.20
BMP SE BN PHD A	59.06 17.15 5.86 5.96 5.96 2.08 2.08 2.08	347,10 3347,10 334,60 335,60 477,70 477,70 326,00 326,00 326,00 12,20 32,60 32,700 32,7000	0.34 0.04	2.50
BAUSCSOUL B/ BMP SE BN EMD EMD	79.81 9.027 9.03 2.15 2.15 0.03 1.11 1.11 1.11	1618.8.5 1174.55 1174.55 1174.55 1174.55 1174.55 1174.55 1174.55 1174.55 1175.56 11	0.15 0.26	1.80
Sample Location Intrusive Phase Oxide Wrf	7002 7102 A1203 A1203 Mg0 Mg0 Mg0 Mg0 Mg0 Mg2 Na20 P205	ĦĸĊŎĸ&ĸŎ&ĸヽĔŔĸĦĔ⊐≻ZŎŦŚŖĔĠĖĊĦŖĘĊIJŎŹŔŔĔŧĸĸŎĸĂĸŧŎzĸŖĸţġĿĸĸ	TOT/C TOT/S	101

continued
Ľ
Appendix 2

A08GS053 Liw-Liw Liw-Liw	48.79 18.78 18.18 9.15 9.15 8.27 1.45 1.45 1.07 1.07	4076.67 251.84 251.84 251.84 254.40 255.10 138.840 138.840 138.840 138.840 138.840 138.840 138.840 1400 1400 1400 155.01 155.0	0.51 0.49	6.00
BA08GS052 E BMP SE PHD	56.67 0.68 17.88 7.40 0.11 7.40 7.24 3.24 1.04 1.04 1.04	4076.60 829.16 829.16 829.40 135.10 135.10 829.40 829.40 135.00 1720 1720 1720 1720 1720 1720 1720 17	0.07 0.34	1.50
BA08GS051 1 Liw-Liw Crk Pugo	51.41 0.26 9.21 0.16 7.69 1.35 1.35 1.03	3836.80 218.20 22.85.20 22.85.20 22.85.20 22.85.20 25.50 25.	0.07	2.10
BA08GS050 BMP SE 1 AM	49.76 14.76 14.99 0.18 5.06 5.06 5.06 5.06 0.45 0.45	8333.05 721.88 721.88 721.88 721.88 721.88 721.88 721.88 721.88 721.88 721.89 72.80 72.80 72.80 72.80 72.80 72.85 72.75	0.17 1.24	2.80
BA08GS049 BMP SE Pugo	48.03 9.75 19.78 0.15 6.48 1.82 1.82 1.82 1.82 0.33	446.25 174.56 174.56 15.5000 15.5000 15.5000 15.5000 15.5000 15.5000 15.5000 15.5000 15.5000 15.5000 15.5000 15.5000 15.5000 15.5000 15.5000 15.5000 15.5000 15.5000 15.50000 15.50000 15.50000 15.50000 15.500000000 15.500000000000000000000000000	0.03 0.91	2.00
BA08GS047 BMP SE HMB	49.21 0.92 0.14 9.40 9.57 9.67 0.62 0.62	5515.40 96008 96008 97.70 97.70 97.70 97.70 97.70 97.70 97.70 97.70 97.70 97.70 97.70 97.70 97.70 91.1000 91.1000 91.1000 91.1000 91.1000 91.1000 91.1000 91.1000 91.1000 91.1000 91.1000 91.1000 91.1000 91.1000 91.1000 91.10000 91.10000 91.10000 91.10000 91.100000 91.10000000000	0.02 0.10	1.00
BA08GS045 BMP SE HMB	49.33 15.41 9.68 0.17 11.29 1.29 0.55 0.28	5575.35 1750 1750 1750 1750 1750 1750 17700 1770 1770 1770 1770 1770 1770 1770 1770 1770 17	0.04 0.31	1.60
BA08GS044 BMP SE Pugo	52.82 19.11 9.27 9.27 6.13 6.13 6.05 6.05 0.76 0.14	6054.95 24209 24209 24209 24200 24200 25259 252600 252600 252600 252600 252600 252600 252600 252600 2526000 25260000000000	0.03 0.84	2.00
BA08GS043 BMP SE Pugo	59.51 0.76 0.16 0.16 1.70 2.57 2.57 0.13	4556.20 17.60 17.60 17.60 17.60 17.60 17.60 2000 2000 15.70 2000 15.70 2000 15.70 2000 15.70 2000 2000 2000 2000 2000 2000 2000 2	0.04 0.15	2.90
BA08GS040 BMP SE PHD	57.18 0.74 16.75 0.12 0.12 5.34 5.33 5.33 5.33 0.20	435.30 435.30 20.40 11.00 11.00 11.00 11.00 11.00 11.00 11.00 11.00 11.00 10.10	0.06 1.39	2.40
BA08GS039 BMP SE Liw-Liw	46.89 0.94 11.26 0.35 11.25 11.25 2.00 0.30 0.30	5555 30 52139 52139 52139 52139 52139 52139 52139 52230 52230 52230 52330 5134 513555 5135555 513555555555555555555	0.17 2.00	4,40
BA08GS038 BMP SE Pre-BMP	55.13 0.576 15.776 0.21 7.49 0.21 7.41 7.41 7.58 7.58 7.58 7.58 0.21	4556.20 111.10 20.56 20.56 20.56 20.56 20.56 20.50 20.50 20.50 20.55	0.25 0.70	2.90
BA08GS037 BMP SE Zig-Zag	663 0.87 0.53 0.53 0.53 7.49 0.53 7.49 0.37 0.37 0.34	2515 65 133 57 265 70 265 70 265 70 266 90 238 000 236 000 2000 2000 2000 2000 2000 2000 2000	0.03 4.91	6.30
BA08GS035 BMP SE Liw-Liw	47.97 0.93 0.92 0.26 0.26 0.28 0.28 0.28 0.28	\$5753 55753 25756 257666 25766 25766 25766 25766 25766 25766 25766 25766 25766 2576	0.04	3.40
BA08GS032 BMP SE HMB	48.84 0.92 8.90 8.90 0.20 1.1.24 1.27 0.26	5515.45 1144.64 1744.64 25.100	1.26 0.01	5.30
BA08GS030 BMP SE PHD	58,48 0,89 6,81 6,81 0,12 5,96 5,96 1,05 1,05 0,23	3335.55 15.46 15.46 15.46 15.46 15.46 15.46 15.46 15.46 15.46 15.46 15.45 15.4	0.15 0.49	1.80
BA08GS029 BMP SE HMG	50.88 0.93 9.44 0.18 8.31 1.29 3.84 0.29 0.29	5575.35 7 200 7 23.00 7 33.00 7 33.00 7 33.00 7 33.00 7 33.00 7 33.00 7 33.00 7 33.00 7 35.00 7 35.00 7 35.00 7 35.00 7 4 4 50 7 1 1 7 7 4 50 7 1 7 7 4 50 7 1 7 7 4 50 7 1 7 7 4 50 7 1 7 7 50 7 1 7 7 50 7 5 7	0.31 0.05	2.10
BA08GS028 1 BMP SE AM	47.26 0.73 9.23 0.18 9.40 3.17 1.20 0.25	5575.35 5.575.35 5.100 5.100 5.100 5.100 5.100 5.100 5.100 5.100 5.100 5.100 5.100 5.100 5.2000 5.2000 5.2000 5.2000 5.2000 5.2000 5.2000 5.2000 5.2000 5.20000000000	0.91 0.02	5.10
BA08GS027 E BMP SE AM	47.41 0.94 0.746 0.21 0.21 9.65 3.195 3.195 0.23	5655 30 57.60 7.50 7.	1.08 0.01	5.90
Sample Location Intrusive Phase	0.0246 W/9% 51022 71022 71023 71023 71203 71203 71203 71203 71203 71203 71203 71203	〒~ひのNあないぬな>432HHホッ>304N版品の454H中か305%がオ1465万万人。 	TOT/C TOT/S	101

Appendix 2.1 continued

012000000000000000000000000000000000000			
17.98 6.70			
 6.75 7.18 7.18 7.18 7.18 7.19 7.11 7.14 7.14 7.17 7.18 7.19 7.19 7.14 <li< td=""><td></td><td>0.57 0.89</td><td></td></li<>		0.57 0.89	
$\begin{array}{c} 3.0.0\\ 3.0.6\\ 0.10\\ 0.13\\ 0.13\\ 0.14\\ 0.14\\ 0.23\\ 0.2$			
$\sum_{\substack{7,7,8\\7,10}} \sum_{\substack{7,7,8\\7,10}} \sum_{\substack{7,7,8\\7,10}} \sum_{\substack{7,7,8\\7,10}} \sum_{\substack{7,7,8\\7,10}} \sum_{\substack{7,7,7\\7,10}} \sum_{7,7,7$			
2000 2000			
0.77 0.78 0.79 0.79 0.79 0.79 0.79 0.79 0.79 0.79 0.79 0.79 0.79 0.79 0.79 0.79 0.79 0.79 0.79 0.74 0.74 0.76			
$\begin{array}{c} 0.19\\ 8.86.80\\ 8.86.80\\ 8.85.80\\ 8.82.916\\ 8.82.916\\ 8.82.916\\ 8.82.916\\ 8.82.916\\ 8.82.916\\ 8.82.916\\ 0.84.0\\ 0.84.0\\ 0.84.0\\ 0.84.0\\ 0.84.0\\ 0.84.0\\ 0.84.0\\ 0.84.0\\ 0.84.0\\ 0.86.0\\ 0.86.0\\ 0.10\\ $			
335.88 329.16 329.16 329.16 329.16 329.16 329.16 329.06 329.06 329.06 320.06		0.19 0.11	
282915 28292 2			41
258.98 14.56 14.56 15.58		4	567.32
2,255 2,			89.70
1,1,2,2,2,2,2,2,2,2,2,2,2,2,2,2,2,2,2,2		13.80 11.20	
58,75 0.46 58,75 57,75 57			
0.40 141000 141000 141000 141000 141000 141000 141000 141000 1		02.01 01.10	
151.00 151.00 152.00			
1,2,00 1,2,00 1,2,00 1,2,00 1,2,00 1,2,00 1,2,00 1,2,00 1,2,00 1,2,00 1,2,00 1,2,00 1,2,00 1,2,00 1,2,00 1,2,00 1,0,000 1,0,	00	7	
15280 15290 4.70 2.956 4.70 2.956 4.70 2.957 2.958 0.10 0.10 0.10 0.10 0.10 0.10 0.10 0.1	00		
0.38 0.39 0.30	52.00	m	
0,450 0,450 1,250 1,250 1,250 1,254 1,254 1,254 1,254 1,254 1,254 1,254 1,254 1,254 1,254 1,254 1,254 1,254 1,254 1,254 1,254 1,254 1,254 1,254 1,256 1,	30		
2958 2958 2958 2958 2958 2958 2958 2958	02	4.60 1.30	
2,2,8 2,2,5 2,5	88		
- 1.50 - 1.50 - 1.50 - 1.50 - 2.53 - 2.5	84		
1,1,00 1,1,00 2,2,3 2,3,3 2,3,3 2,3,3 2,3,3 2,3,3	2 €	5.80 0.60 1.20 0.50	
52 22 22 22 22 22 22 22 22 22	2 9	-	
25.28 25.28	2 2	12.50 4.50	
2,23 2,25 2,25 2,25 2,25 2,25 2,25 2,25	0		
228 228 228 227 227 227 228 228 228 228	3.20 3.	3.15 1.58	
2.33 2.35 2.45 2.55 2.55 2.55 2.55 2.55 2.55 0.55 0.5	80	10	
2 58 2 58 2 58 0 2 58		2.51 2.35	
0.0 0.1 0.1 0.1 0.1 0.1 0.1 0.1			
2.55 2.75 0.26 0.26 0.26 0.26 0.26 0.20 0.20 0.20			
0.54 0.17 0.17 0.17 0.10		0.41 0.46 230 250	
1.74 1.72 1.72 1.72 1.72 1.72 1.72 1.72 1.72		48	
0.28 0.28 0.25 0.25 0.25 0.25 0.20 0.20 0.20 0.20			
1.72 1.72 3.82 3.82 3.82 0.10 0.20 0.10 0.10 0.10 0.10 0.10 0.1		0.22 0.21	
2188 258 258 258 258 258 258 012 258 012 258 012 258 012 258 012 258 012 258 012 258 012 258 012 258 012 258 012 258 258 258 258 258 258 258 258 258 25			
23.65 29.65 20.88 20.88 20.88 20.90			
0.58 0.00 0.00 0.00 0.00 0.00 0.00 0.00		28.25 IS4.24 40.20 24.80	333.83
21.09 21.09 0.03 0.03 0.04 0.05 0.05 0.05 0.05 0.05 0.05 0.05			0.37
0.06 0.06 1.00 0.00 0.00 0.00 0.00 0.16 0.10 0.10	w,	12	230.00
1083 1093 039 0100 0500 0500 0500 010 010 010 010 010			
0,100 0,000 0,000000			
17,20 17,20 10,00 0,		11.00	V I C
0.00 0.00 0.80 0.80 0.16 0.10 0.10 0.10 0.10 0.10 0.10 0.1		17.50 16.20	
310.80 2.80 2.80 2.80 2.80 2.80 4.15 6.010 4.50 0.10 4.50 0.10 4.50 0.10 4.50 0.10 0.10 0.10 0.10 0.10 0.10 0.10 0			1.00
	3	'n	60
		0	0.70
		4.00 8.00 0.10	40.00
			0.00
			1.00
		 <.1 0.30 0.36 0.36 	0.80
			01.0
		0	0.06
		<pre>1</pre>	-
		<.5 0.80	1.10
	0.14 0.29 0.	0.39 0.11 0.03 0.03 0.50	0.56 1.55
101		001	

96966 Hollings (2006)	Ampucao Ampucao	Pliocene	88 89 89 89 89 89 89 80 80 80 80 80 80 80 80 80 80 80 80 80	8.3 7.52 6.2 1.55 1.
Hollings F (2006)	Ampucao A	Pliocene P	70.1 0.2 11.6 1.0 3.3 2.6 0.1 0.0 0.1 0.1	6.7 285.13 285.13 695.5 61.7 7.8 7.1 11.8 11.8 11.8 7.5 60.0 00.1 11.8 11.8 5.5 5.6
Hollings F (2006)	Ampucao A	Pliocene F	80 49 49 10 10 10 10 10 10 10 10 10 10 10 10 10	88 4550 4550 100 100 100 100 100 100 100
814456 Hollings I (2006)	Ampucao A	Pliocene F	63:1 2.0 2.5 2.5 2.5 2.5 2.5 2.5 2.5 2.5 2.5 2.5	28882 288882 28882 28882 28882 28882 28882 28882 28882 28882 2
814461 Hollings H (2006)	Ampucao Ar	Pliocene P	258 216 216 216 200 200 200 200 200 200 200 200 200 20	
814471 Hollings F (2006)	Ampucao Ai	Pliocene P	24.8 1.8 1.8 1.8 1.8 1.8 1.8 1.8 1.8 1.8 1	$ \begin{array}{c} & & & & & & & & & & & & & & & & & & &$
814474 : Hollings H (2006)	Ampucao An	Pliocene Pl	502 000 01 01 02 02 02 03 02 02 02 02 02 02 02 02 02 02 02 02 02	500 500 500 500 500 500 500 500
354208 3 Hollings He (2006)	mpucao Am	Pliocene Pl	60.5 7.67 0.1 8.9 8.9 8.9 8.0 1.8 8.0 0.1 8.0 0.2 8.0 0.2 8.0 0.2 8.0 0.2 8.0 0.1 8.0 0.5 5.0 7.0 5.0 5.0 5.0 5.0 5.0 5.0 5.0 5.0 5.0 5	222 222 222 222 222 222 222 222 222 22
354209 3 Hollings He (2006)	Ampucao Am	liocene Pl	623 660 660 641 650 650 650 650 650 650 650 650 650 650	14 14 15 15 15 15 15 15 15 15 15 15
354210 3: Hollings Hc (2006) (Ampucao Am	Pliocene Pli	653 1654 1.6 1.6 1.5 1.6 1.5 1.5 1.5	28 28 28 28 28 29 29 20 20 20 20 20 20 20 20 20 20
354211 81 Hollings Hc (2006) (Ampucao Am	Pliocene Pli	653 670 0.1 4.4 1.5 1.5 1.5	8.85.25.85 8.85.85
806101 3: Hollings Ho (2006) (Ampucao Ant	Pliocene Mi	64.0 0.3 5.7 0.1 0.1 0.1 0.1 0.1 0.1 0.1	228. 228. 238.
353243 35 Hollings Ho (2006) (3	Antamok Ant	Miocene Mic	60.1 16.9 6.6 0.1 0.2 0.2 0.2 0.2	4 4 4 4 4 4 4 4 4 4 4 4 4 4 4 4 4 4 4
353245 35. Hollings Holl (2006) (2	Antamok Anta	Miocene Mio	60 20 20 20 20 20 20 20 20 20 20 20 20 20	231 232
353246 35. Hollings Hol (2006) (2	Antamok Anta	Miocene Mio	60 170 00 170 170 170 170 170 170 170 170	400 400 400 400 400 400 400 400
353247 353 Hollings Holl (2006) (20	Antamok Antamok	Miocene Miocene	50. 885 00. 00. 20. 20. 20. 20. 20. 20. 20. 20.	2210 2210
353247 353248 Hollings Hollings (2006) (2006)	nok Antarnok	cne Miocene	5 555 5 7 5 7 5 7 5 8 5 8 5 8 5 8 5 9 5 9 5 9 5 9 5 9 5 9 5 9 5 9	45 45<
248 353248 ngs Hollings 06) (2006)		ene Miocene	56. 56. 56. 56. 56. 56. 56. 56.	
48 806221 ugs Hollings 06) (2006)		ne Miocene	52.5 67.5 0.3 0.3 0.1 0.1 0.2 0.1 0.1 0.1 0.2 0.1 0.1 0.1 0.2 0.1 0.1 0.1 0.2 0.1 0.1 0.1 0.2 0.1 0.3 0.1	525555 525555 5255555 525555 525555 5255 52
11 121 gs Hollings 6) (2006)			8884116881 00070001010000	2014220201-40202-20000-202020-402004
1 97031 5 Hollings 5) (2006)		e Pliocene	6 2 2 2 2 2 2 2 2 2 2 2 2 2 2 2 2 2 2 2	$\begin{array}{cccccccccccccccccccccccccccccccccccc$
Hollings (2006)		Pliocene	800 800 800 800 800 800 800 800 800 800	1883 3955 3955 3955 3955 3955 115 355 115 355 115 355 115 355 115 355 115 355 115 355 115 355 115 355 115 355 115 35 55 55 55 55 55 55 55 55 55 55 55 55
811568 Hollings (2006)		Pliocene	8022099999999 	88, 10, 10, 10, 10, 10, 10, 10, 10, 10, 10
811569 Hollings (2006)		Pliocene	80 80 90 10 10 10 10 10 10 10 10 10 10 10 10 10	4554 25255 255555 255555 255555 255555 255555 255555 255555 255555 255555 2
811570 Hollings (2006)	Balatoc	Pliocene	55.7 55.7 55.7 55.7 55.7 55.7 55.7 55.7	11 15 15 15 15 15 15 15 15 15
811571 Hollings (2006)	Balatoc	Pliocene	20 20 20 20 20 20 20 20 20 20 20 20 20 2	333.7 335.7 2005.2 2000

continued
2
2
Appendix

10	Hollings (2006)	Clifton- Bumolo	Pliocene	60 20 20 20 20 20 20 20 20 20 20 20 20 20	140 85 82 82 82 82 81 121 121 1221 125 9 13 82 83 83 83 83 83 83 83 83 81 81 81 81 81 81 81 81 81 81 81 81 81	
9	Hollings F (2006)	Clifton- Burnolo	liocene F	8007.80914-00 887.89944-00 897.89944-009	11.5 11.5 20.5 24.1 13.3 12.4 12.4 11.0 5.5 5.9 5.9 5.9	
1.40			Pliocene F	200 200 200 200 200 200 200 200 200 200	258.3 7.4 14.9 14.9 14.9 11.7 78.3 22.8 22.8 22.8 22.8 22.8 22.8 22.8 2	
814526	Hollings 1 (2006)	Hartwell	liocene F	633 172 172 191 191 191 191 191 191 191 191 191 19	29.7 38.0 584.0 534.0 535.0 37.7 21.3 2.5 2.5 2.5 2.5 2.5 2.5 2.5 2.5 2.5 2.5	
814478	Hollings F (2006)	Hartwell H	liocene P	66.6 0.1 0.1 0.1 0.1 0.1 0.1 0.1 0.1	8 8 9 1 2 9 9 9 9 9 9 9 9 9 9 9 9 9 9 9 9 9	2.6
814199	Hollings F (2006)	Balatoc F	liocene P	860 860 860 860 860 860 860 860 860 860	$ \begin{array}{c} & & 888 \\ & & 882 \\ & & 882 \\ & & 882 \\ & & 882 \\ & & 882 \\ & & 882 \\ & & 882 \\ & & & 882 \\ & & & 882 \\ & & & 882 \\ & & & & 882 \\ & & & & 882 \\ & & & & 882 \\ & & & & & 882 \\ & & & & & & 882 \\ & & & & & & & 882 \\ & & & & & & & & & \\ & & & & & & & & $	7.3
814198	Hollings F (2006)	Balatoc	liocene P	888 888 898 898 898 898 898 898 898 898	62.8 8.82.1 8.82.1 8.82.1 8.84.5	8.1
814197	Hollings F (2006)	Balatoc	fiocene P	55 55 55 55 55 55 55 55 55 55 55 55 55	71 71 71 71 71 74 74 74 74 74 74 74 74 74 74	1.7
	Hollings F (2006)	Balatoc	liocene P	80 80 80 80 80 80 80 80 80 80 80 80 80 8	88 87 87 87 87 87 87 87 87 87	
	Hollings F (2006)	Balatoc	liocene P	57 666 79 79 79 79 79 79 79 79 79 79 79 79 79	99 101 102 102 102 102 102 102 102	6.8
1	Hollings F (2006)	Balatoc	Pliocene P	56.7 16.9 16.9 1.8 2.5 0.2 2.5 0.2 2.5 0.2 2.5 0.2 2.5 0.2 2.5 0.2 2.5 0.2 2.5 0.2 2.5 0.2 2.5 0.2 2.5 0.2 2.5 0.2 2.5 0.5 0.5 0.5 0.5 0.5 0.5 0.5 0.5 0.5 0	88 80 80 80 80 80 80 80 80 80	6.3
	Hollings F (2006)	Balatoc	Itocene P	55 170 170 170 170 170 170 170 170 170 170	59.4 59.4 50.4 50.4 50.4 50.4 50.4 50.4 50.4 50.4 50.4 50.4 50.4 50.4 50.4 50.5 50.4 50.5 50.4 50.5 50.4 50.5 50.4 50.5 50.4 50.5 50.4 50.5	
	Hollings F (2006)	Balatoc	liocene P	85 00 00 00 00 00 00 00 00 00 00 00 00 00	48.1 18.1 17.8	
	Hollings F (2006)	Balatoc	Phocene P	55.7 5.7 5.7 5.7 5.7 5.7 5.7 5.7 5.7 5.7	1000 1000	
1	Hollings 1 (2006)	Balatoc	liocene	85 86 86 87 87 87 87 87 87 87 87 87 87 87 87 87	73.4 73.4 73.4 73.5 73.5 73.5 73.5 73.5 73.5 73.5 73.5	6.6
	Hollings 1 (2006)	Balatoc	liocene	88 00 00 00 00 00 00 00 00 00 00 00 00 0	887 887 887 887 887 887 887 887	6.2
	Hollings 1 (2006)	Balatoc	rliocene	53.7 0.7 6.7 0.2 3.3 0.2 0.2 0.2 0.1	59.7 118.7 118.7 118.7 17.8 17	7.0
	Hollings 1 (2006)	Balatoc	liocene	64.1 16.0 6.1 6.1 0.1 16.0 16.0 1.0 1.0 0.1 1.0	101 + 101 +	4.0
	Hollings 1 (2006)	Balatoc	liocene	88.3 6.1 6.1 1.8 0.3 0.3 0.4 0.4 0.1 0.1 0.3	101.6 101.6 101.6 101.6 101.6 101.6 101.6 101.6 102.6 10.6 10.6 10.6 10.6 10.6 10.6 10.6 10	43
	Hollings 1 (2006)	Balatoc	nocene	644 0.6 5.7 0.1 2.6 0.1 0.1 0.1 0.1 0.1	67 2 2 2 2 2 2 2 2 2 2 2 2 2 2 2 2 2 2 2	4.2
	Hollings 1 (2006)	Balatoc	ruocene r	575 0.6 0.2 0.2 0.2 0.4 0.1 0.4 0.1 0.1 0.1 0.1	100.6 10	6.5
	Hollings 1 (2006)		LIIOCEDE 1	560 15.8 2.2 2.2 2.2 2.2 2.2 2.2 2.2 2.2 2.2 2	601 1022 1	7.6
	Hollings 1 (2006)		FIIOCCEIC 1	548 0.02 0.02 0.02 0.02 0.02 0.02 0.02 0.0	1058 1028 1028 1028 1028 1028 1028 1028 102	7.5
	Hollings (2006)			580 15,4 5,7 5,7 5,7 5,7 5,7 5,7 5,7 5,7 5,7 5,7	717 717 718 718 718 718 719 719 719 719 719 719 719 719 719 719	6.4
	Hollings 1 (2006)	Balatoc		543 0.73 6.66 0.73 0.75 0.75 0.75 0.75 0.75 0.75 0.75 0.75	61.8 61.8	7.2
	Hollings F (2006)	Balatoc	L'IIOCCIIC	546 0.7 6.5 0.2 0.2 1 6.5 0.2 1 6.5 0.2 1 6.5 0.2 1 6.5 0.2 0.2 0.2 0.2 0.2 0.2 0.2 0.2 0.2 0.2	288.5 288.5 288.6 288.6 288.6 288.6 288.6 288.6 288.6 100.00	7.2
	Hollings (2006)	Balatoc		55.1 0.7 2.0 2.0 2.0 2.0 2.0 2.0 2.0 2.0 2.0 2.0	255 255 255 255 255 255 255 255 255 255	6.8
Sample	Source	Assoc. Intrusive	Oxide wr	802 1102 1102 1102 1102 1102 1102 1102 1	౸౸౽ఀౚఀ౸౸ౙ౸⋗ౚఀఀఀ౸౸౾ౚఀఀ౽౸౸౾ౚఀౚఀ౸౽ౚఀౚఀౚఀ౸౽౸౽౷ౚఀౚఀౚఀౚఀౚఀౚఀఴఀౚఀఴఀౚఀౚఀౚఀౚఀౚఀౚఀౚఀౚఀౚఀౚఀౚ	LOI

Appendix 2.2 continued

	Hollings	Mexico Mexico	73.4 73.4 73.4 73.4 73.4 7.6 7.0 7.0 7.0 7.0 7.0 7.0 7.0 7.0 7.0 7.0	25 25 25 25 25 25 25 25 25 25 25 25 25 2	1.4
	Hollings F		614 614 7.58 7.58 7.58 7.58 7.58 7.58 7.58 7.58	131 132 135 135 135 135 135 135 135 135	1.8
	Hollings H		76.6 76.6 0.0 0.0 0.0 0.0 0.0 0.0 0.0 0.0	45 55 56 57 57 57 57 57 57 57 57 57 57	0.8
1	Hollings H		760 200 200 200 200 200 200 200 200 200 2	4 4 4 5 5 5 5 5 5 5 5 5 5 5 5 5 5 5 5 5	9.0
1	Hollings H		575 0.7 5.5 0.1 3.6 0.3 0.3 0.3 0.3 0.2	33: 588.5 5887.5 588.5 588.5 588.5 588.5 588.5 588.5 588.5 588.5 588.5 588.5 5	1.1
	Hollings H		8 7 7 7 7 7 7 7 7 7 7 7 7 7	34:1 37:15:1 37:15:1 37:15:1 37:15:1 37:15:1 37:15:15:15:15:15:15:15:15:15:15:15:15:15:	
			24 12 12 12 12 12 12 12 12 12 12 12 12 12	7527 880 880 880 880 880 880 880 880 880 88	
			412 447 447 114 225 225 00 00 00	2724 185 185 185 185 185 195 195 195 195 195 195 195 19	2.1
004746			75.6 12.4 1.4 1.4 1.5 1.0 0.0 0.1 0.1	A 10 10 10 10 10 10 10 10 10 10 10 10 10	1.3
C JUaras			45.3 16.5 10.0 10.0 12.1 2.0 0.1 0.1 0.1	48,222 48,222 48,222 48,222 49,222 40,22	4.1
, ,03736			#00000000	285 861 862 862 862 862 862 862 862 862	2.5
264606		BMP SE B		112 112 112 112 112 112 112 112	3.0
007100			1	24.9 24.9 24.9 24.9 24.9 17.0 17.0 17.0 17.0 17.0 17.0 17.0 17.0	
506107				93.0 282.2 273.1 17.1 17.1 23.5 25.5 25.5 25.5 25.5 25.5 25.5 25.5	
201302			58.6 0.6 5.8 5.8 5.8 7.0 5.8 7.2 7 1.8 6.2 1.8 0.2	29.5 29.5 29.5 15.6 15.6 15.6 1.8 1.8 1.8 1.8 1.8 1.8 1.8 1.8 1.8 1.8	
363775			28 28 28 28 28 28 28 28 28 28 28 28 29 28 20 28 20 28 20 20 20 20 20 20 20 20 20 20 20 20 20	38.3 11.2 12.3	5.2
152774		P44	48 60 57 57 7 50 7 50 7 50 7 50 7 50 7 50	46. 2833 2811 2821 2821 2822 2828 2828 2828	2.6
113732			85 105 105 105 105 105 105 105 105 105 10	452 452 452 452 452 452 452 452	4 8.
015752		BMP Kennon J Pliocene P	573 10.6 0.1 0.8 0.8 0.8 0.8 0.2 0.8	200 200 200 200 200 200 200 200	4.5
354207		Santo Tomas II I Pliocene P	63.8 01 01 05 05 05 05 05 05 05 05 05 05 05 05 05	7.3 8.9 1.9 1.9 1.9 1.9 1.9 1.9 1.9 1.9 1.9 1	1.7
354206	86	2H 2	595 172 172 100 100 100 100 100 100 100 100 100 10	4 2011:22 2005 2012:22 2025:22	1.4
354205		Santo Tomas II T Pliocene F	60 84 80 80 80 80 80 80 80 80 80 80 80 80 80	001 448 448 512 512 512 512 512 512 512 512	1.7
354204		Santo Tomas II T Pliocene I	619 617 619 619 619 619 619 619 619 619 619 619	10. 11. 11. 11. 11. 11. 12. 12. 12	1,4
354203		Clifton- Bumolo T Pliocene I	61.7 61.7 61.1 61.1 61.1 61.7 61.1 61.7 61.7	206.68 10.52 1	1.9
354202		Clifton- Bumolo Pliocene I	619 0.5 0.1 0.5 0.5 0.5 0.5 0.5 0.5 0.5 0.5 0.5 0.5	881 111 111 111 111 111 111 111	0.6
354201		Clifton- Bumolo Pliocene F	10 20 20 20 20 20 20 20 20 20 20 20 20 20	8.9 9.9 1.0 1.0 1.0 1.0 1.0 1.0 1.0 1.0	6.0
2402	Hollings 1 (2006)	Clifton- Bumolo Phocene	60.1 0.6 6.0 6.0 7.1 7.1 7.1 7.1 7.1 0.5 0.5 0.5 0.5 0.5 0.5 0.5 0.5 0.5 0.5	222 1025 5327 134.6 134.6 134.6 1.6 1.6 22.0 54.3 54.3 54.3 0.7	
Sample			02005 W756 2002 7102 7103 71203 71203 71203 71203 71203 71205 71205 71205 71205	ççzzsvzzs>tzzzto> zçzzgzzgzzzzzzzzzzzzzzzzzzzzzzzzzzzzzz	101

continued	
2	
0	
Appendix	

Sample	Source	Assoc. Intrusive	Age Oxide wt%	502 7102 7102 74203 74203 74203 74203 74203 7205 7205 7205	₽₽₽₽₽₽₽₽₽₽₽₽₽₽₽₽₽₽₽₽₽₽₽₽₽₽₽₽₽₽₽₽₽₽₽₽₽₽₽	IOI
354558	(2006)		Pliocene	0 2 2 2 2 2 2 2 2 2 2 2 2 2 2 2 2 2 2 2	20 20 20 20 20 20 20 20 20 20	2.1
354561	Hollings (2006)	Mexico	Pliocene	53.7 0.8 8.1 8.1 8.1 8.4 8.4 1.3 3.0 1.3 0.2 0.2	28250 282500 2825000 2825000 2825000 2825000 2825000 28250000000 282500000000000000000000000000000000000	2.5
354562	Hollings (2006)	Mexico	Pliocene	620 1557 2029 2029 2029 2029 2029 2029 2029 202	225 225 225 225 225 225 225 225	13
354563	Hollings (2006)	Mexico	Pliocene	88 88 89 89 89 89 89 89 80 80 80 80 80 80 80 80 80 80 80 80 80	256 256 257 257 257 257 257 257 257 257	2.3
354564	Hollings (2006)	Mexico	Pliocene	59.7 0.67 0.7 0.7 0.7 0.7 0.7 0.7 0.7 0.7 0.7 0.	725 725 725 725 725 725 725 725	2.8
	Hollings (2006)	Mexico	Pliocene	58.6 27.7 2.5 2.5 2.5 2.5 2.5 2.5 2.5 2.5 2.5 2.5	17. 17. 17. 17. 17. 17. 17. 17.	3.2
	Hollings (2006)	Mexico	Pliocene	535 035 352 352 352 352 352 352 352 352 352 3	2239 2414 2414 2414 2414 2414 2414 2525 25555 2555 2555 2555 2555 2555 2555 2555 2555 2555 2555	2.1
	Hollings (2006)	Mexico	Pliocene	55.2 0.7 5.5 0.5 3.1 7.5 2 7.5 2 1.5 0.2		4.1
	Hollings (2006)	Mexico	Pliocene 1	365 0.3 6.7 0.6 0.6 0.1 0.1 0.1	2001 2002 2003 2004 2005	34.5
	Holfings 1 (2006)	Mexico	Pliocene I	80 80 80 80 80 80 80 80 80 80 80 80 80 8	491:1:5:5:5:5:5:5:5:5:5:5:5:5:5:5:5:5:5:5	2.3
	Hollings (2006)	Mexico	Pliocene 1	80 80 80 80 80 80 80 80 80 80 80 80 80 8	356 295 295 295 295 295 225 225 225 255 255	
	Hollings 1 (2006)	Mexico	Pliocene F	80 20 20 20 20 20 20 20 20 20 20 20 20 20		
	Hollings 1 (2006)	Camp 4	Pliocene F	575 0.7 0.6 0.6 0.7 0.7 0.7 0.7 0.7 0.7 0.7 0.7 0.7 0.7		
	Hollings I (2006)	Camp 4	Pliocene F	880 400 400 400 11400 11400		
	Hollings 1 (2006)	Camp 4	Pliocene I	58.0 17.0 6.0 3.8 5.1 3.6 1.7 0 2		
	Hollings I (2006)	Camp 4	Pliocene F	64 0.0 0.0 0.0 0.0 0.0 0.0 0.0 0.0 0.0 0.	20 20 20 20 20 20 20 20 20 20	3.9
1416	Hollings I (2006)	Camp 4	Pliocene F	6.5 8.6 9.1 9.5 1.0 1.0 1.0 1.0 1.0 1.0 1.0 1.0 1.0 1.0	255 78 1118 555 555 555 555 51 112 112 112 112 112	
3416	Hollings F (2006)	Camp 4	liocene P	2000 2000 2000 2000 2000 2000 2000 200	15.3 11.5.3 11.5.3 11.5.3 11.4.1 11.1.3 11.4.3 11.4.3 21.4.4 25.9.9 25.9.9 25.9.9 110.1	
353214	Hollings F (2006)	Camp 4	Pliocene P		$\begin{smallmatrix} & 33 \\ & 372 \\ & 3$	2.8
353215	Hollings H (2006)		Pliocene Pl		222 222 2222 2222 2228 2228 2228 2228	2.2
353216	Hollings H (2006)		Pliocene Pl		2828.927 2828.927 2828.927 2828.927 2828.927 2828.927 2829.929.929 2929.929.929 201.72 201.73 201.929.929.929 201.73 201.929.929 201.73 201.929.75 201.929.75 201.929.75 201.929.75 201.929.75 201.929.75 201.929.75 201.929.75 201.929.75 201.929.75 201.929.75 201.929.75 201.929.75 201.929.75 201.929.75 201.920	6.3
353217 3	Hollings H (2006)	Dike	Pliocene Pl			3.6
353218 3	Hollings Hd (2006)	Dike				2.5
353219 3	Hollings H (2006)					42
353221 3	Hollings Hc (2006) (1		3.1
353223 3						2.8
354216	Hollings	Dike	Pláocene	84 94 60 10 10 10 10 10 10 10 10 10 10 10 10 10	0.2 2.2 2.2 2.2 2.2 2.2 2.2 2.2	2.6

Appendix 2.2 continued

353226 353227 Hollings Hollings	(2006) (2006) (2006) (2006)	w-Liw Liw-Liw Liw-Liw	Pliocene Pliocene Pliocene	466 490 59.3 48.1 179 179 109 105 110 179 179 16.7 176 28.1 105 17.9 16.7 176 28.2 105 103 15.3 55 29 28 105 17.3 16.7 11.0 28 43 28 105 17.3 16.7 26 43 29 23 24 23 23 23 23 24 23 23 24 23 24 23 24 23 24 23 24 23 24 23 24 24 24 24		3.4 1.6 3.4 5.1
35322 Holline	(2006)	Liw-Liw	Pliocene	59 0.55 0.55 0.55 0.55 0.55 0.55 0.55 0.	282 282 282 282 282 282 282 282	3.4
	(200	Liw-Liv	Pliocen	84 1000 1000 1000 1000 1000 1000 1000 10	243.3 269.1 2000 2000 2000 2000 2000 2000 2000 20	5.1
	Hollings (2006)		Pliocene	85.7 11.5 15.5 15.5 15.5 15.5 15.5 15.5 1	258 258 258 258 258 258 258 258	3.6
353230 4000000	Hollings (2006)		Pliocene	404000000000 88400000000000000000000000	84 84 84 84 85 85 85 85 85 85 85 85 85 85	7.1
	Hollings (2006)	Liw-Liw	Pliocene	53.4 18.1 8.2 3.1 3.1 5.2 3.1 1.0 1.0 1.0 1.0 0.2 0.2 0.2 0.2 0.2 0.2 0.2 0.2 0.2 0	$\begin{array}{c} \begin{array}{c} & & & & & & & & & & & & & & & & & & &$	3.0
	Hollings (2006)	Liw-Liw	Pliocene	80 80 80 80 80 80 80 80 80 80 80 80 80 8	48 1008 1	6.8
	Hollings (2006)	Liw-Liw	Pliocene	80 20 20 20 20 20 20 20 20 20 20 20 20 20	2555 25555 2555 2555 2555 2555 2555 2555 2555 2555 2555 2555	7.0
	Hollings (2006)	Liw-Liw	Pliocene	84 80 10 10 10 10 10 10 10 10 10 10 10 10 10	223 2530 2530 2530 2530 2530 2530 2530 2	4
	Hollings (2006)	Liw-Liw	Pliocene	480 101 105 105 105 107 107 107 107 100 100 100 100	233 3968 3968 3968 3968 3968 3968 3968 39	4.2
	Hollings (2006)	Liw-Liw	Pliocene	40 60 60 60 60 60 60 60 60 60 60 60 60 60	908 908 909 909 909 909 900 900	ŝ
355192	Hollings (2006)	Liw-Liw	Pliocene	483 15.9 15.9 1.0 1.0 1.0 1.0 1.0 1.0 1.0 1.0	6250 6218 6218 6218 6218 6218 6218 6218 6219 6219 6219 6219 6219 6219 6219 6219	2.8
355192	Hollings (2006)	Liw-Liw	Pliocene	64 2007 2008 2008 2008 2008 2008 2008 2008	248 242 2425 2525 2525 2525 2525 2525 25	2.9
355193	Hollings (2006)	Liw-Liw	Pliocene	658 658 659 650 651 001 001 001 001 001 001 001 001 001 0	1068 8903 8903 8903 8903 8903 8903 8903 8002 8003 8003 8003 8003 8003 8003 80	6.0
355198	Hollings (2006)	Liw-Liw	Pliocene	45.9 0.8 0.1 0.1 0.1 0.1 0.1 0.9 0.9 0.9	1225 1225	5.0
355198	Hollings (2006)	Liw-Liw	Pliocene	64 610 812 812 812 812 812 812 812 812 812 812	200 200 200 200 200 200 200 200	7.0

Appendix 2.3 – Major element oxide composition for rim and core spot analyses of hornblendes of the Black Mountain Southeast Intrusive Suite. (r = phenocryst rim analyses; c = phenocryst core analysis; all values in wt%)

Sample #	Spot	Intrusive	Lab	SiO ₂	TiO ₂	Al ₂ O ₃	FeO	MnO	MgO	CaO	Na ₂ O	K20	Total
BA08GS035	Location	Phase	Location						·····			-	
BA08GS035 BA08GS035	c r	Liw-Liw Liw-Liw	MIT MIT	41.06 40.38	1.78	14.11	13.66	0.22	12.62	11.99	2.08	0.49	98.01
BA08GS035	c	Liw-Liw	MIT	40.38 39.83	1.74 1.51	14.97 15.32	12.63	0.20	12.61	12.26	2.19	0.57	97.55
BA08GS035	r	Liw-Liw	MIT	40.09	1.45	15.20	11.55 11.17	0.08 0.10	13.78 14.12	12.26	2.22	0.73	97.28
BA08GS035	с	Liw-Liw	MIT	40.23	1.67	15.26	11.62	0.10	14.12	12.34 12.25	2.02 2.15	0.76 0.62	97.25 97.64
BA08GS035	r	Liw-Liw	MIT	41.43	2.07	12.95	13.21	0.24	12.96	11.75	2.13	0.62	97.84 97.31
BA08GS035	с	Liw-Liw	MIT	42.06	1.18	14.24	9.07	0.10	15.38	11.94	2.15	0.83	96.95
BA08GS035	r	Liw-Liw	MIT	39.78	1.74	15.51	10.72	0.15	13.40	12.49	2.12	0.60	96.50
BA08GS035	с	Liw-Liw	MIT	39.97	1.57	15.83	11.32	0.19	13.59	11.85	2.05	0.67	97.04
BA08GS035 BA08GS035	r	Liw-Liw	MIT	39.60	1.65	16.09	12.18	0.18	12.68	12.10	2.04	0.63	97.14
BA08GS035 BA08GS035	c r	Liw-Liw Liw-Liw	MIT	40.19	1.56	15.23	11.62	0.16	12.72	12.12	2.12	0.65	96.36
BA08GS035	c	Liw-Liw	MIT Tas	39.95 39.70	1.50 1.64	15.75	11.50	0.08	13.22	12.09	2.14	0.62	96.85
BA08GS035	r	Liw-Liw	Tas	39.26	1.64	15.49 16.12	12.52 11.58	0.20	13.06	12.22	2.22	0.57	97.61
BA08GS035	c	Liw-Liw	Tas	40.26	1.63	15.65	11.38	0.15 0.05	13.64 13.76	11.84 12.19	2.10 2.20	0.83 0.61	96.94
BA08GS035	r	Liw-Liw	Tas	39.52	1.56	16.09	11.43	0.05	13.30	12.19	2.20	0.81	97.78 97.35
BA08GS035	r	Liw-Liw	Tas	39,49	1.47	16.07	11.56	0.17	13.41	12.52	2.09	0.81	97.33
BA08GS035	с	Liw-Liw	Tas	49.69	0.20	4.90	14.37	1.13	14.58	11.17	0.29	0.15	96.49
BA08GS035	с	Liw-Liw	Tas	39.63	1.43	15.83	12.07	0.05	13.49	12.57	2.35	0.61	98.02
BA08GS035	r	Liw-Liw	Tas	39.76	1.52	16.18	11.49	0.17	13.33	12.25	2.06	0.72	97.48
BA08GS035	с	Liw-Liw	Tas	45.43	0.82	10.30	11.66	0.48	14.70	12.59	1.52	0.57	98.06
BA08GS035 BA08GS035	r	Liw-Liw	Tas	39.75	1.50	16.12	11.38	0.10	13.70	12.13	2.38	0.84	97.90
BA08GS035	r c	Liw-Liw Liw-Liw	Tas Tas	40,69	1.45	15.27	10.90	0.13	14.55	12.11	2.15	1.03	98.28
BA08GS035	r	Liw-Liw	Tas	38.92 38.56	1.63	16.91	12.59	0.10	12.25	12.41	2.11	0.75	97.67
BA08GS035	c	Liw-Liw	Tas	41.20	1.69 1.26	16.56 15.02	12.94 10.36	0.14 0.11	12.36 14.55	12.30	1.93	0.65	97.14
BA08GS035	r	Liw-Liw	Tas	41.08	1.46	14.65	13.27	0.11	14.55	12.26 12.11	2.20 1.87	0.84 0.49	97.79
BA08GS035	с	Liw-Liw	Tas	40.57	1.35	15.46	10.99	0.16	14.17	12.11	2.22	0.49	98.09 97.95
BA08GS035	r	Liw-Liw	Tas	40.42	1.37	15.42	10.82	0.10	14.81	12.12	2.32	1.00	98.38
BA08GS035	с	Liw-Liw	Tas	40.89	1.17	14.97	10,54	0.11	14.65	12.02	1.99	0.74	97.08
BA08GS035	r	Liw-Liw	Tas	40.46	1.40	15.35	11.20	0.11	14.16	12.00	2.08	0.83	97.58
BA08GS035	r	Liw-Liw	Tas	40.24	1.42	15.59	10.89	0.13	14.19	12.22	1.97	0.81	97.46
BA08GS035 BA08GS035	c	Liw-Liw	Tas	39.97	1.40	15.84	11.18	0.13	13.83	12.17	2.08	0.68	97.28
BA08GS055 BA08GS056	r c	Liw-Liw Liw-Liw	Tas	40.27	1.41	15.19	11.05	0.06	14.19	12.19	2.19	0.78	97.33
BA08GS056	r	Liw-Liw	MIT MIT	41.61 50.77	1.51 1.16	14.70 5.14	10.96	0.13	14.20	12.35	1.98	0.49	97.93
BA08GS056	c	Liw-Liw	MIT	41.00	1.33	15.68	11.31 10.59	$0.41 \\ 0.11$	16.85 14.45	10.97	1.07	0.26	97.95
BA08GS056	r	Liw-Liw	MIT	45.80	1.62	9.51	11.45	0.11	14.43	12.37 11.07	2.15 2.00	0.54 0.39	98.23 98.04
BA08GS056	с	Liw-Liw	MIT	40.72	1.53	15.65	11.51	0.09	13.93	12.25	2.00	0.39	98.04 98.48
BA08GS056	r	Liw-Liw	MIT	41.57	1.47	14.70	10.99	0.10	14.36	12.36	1.98	0.72	98.25
BA08GS056	с	Liw-Liw	MIT	41.48	1.53	15.09	10.97	0.08	14.26	11.90	1.83	0.50	97.63
BA08GS056	r	Liw-Liw	MIT	41.26	1.50	15.05	10.61	0.11	14.02	12.29	2.02	0.55	97.40
BA08GS056 BA08GS056	с	Liw-Liw	MIT	41.79	1.31	14.70	8.85	0.04	15.67	11.93	2.05	0.72	97.07
BA08GS056	r c	Liw-Liw Liw-Liw	MIT	41.93	1.51	14.30	10.84	0.15	14.90	12.00	1.98	0.43	98.04
BA08GS056	r	Liw-Liw	MIT MIT	41.74 43.06	1.25	14.62	8.87	0.07	15.81	12.15	2.27	0.78	97.56
BA08GS056	r	Liw-Liw	MIT	43.00	1.10 2.34	13.38 10.51	11.27 10.76	0.16	14.83	11.96	1.91	0.42	98.09
BA08GS056	c	Liw-Liw	MIT	41.75	1.37	14.90	8.73	0.31 0.09	15.56 15.46	11.22 12.07	2.12 2.13	0.40	97.86
BA08GS056	r	Liw-Liw	MIT	44.14	0.92	12.44	9.07	0.05	16.27	11.50	1.57	0.63 0.55	97.13 96.61
BA08GS056	с	Liw-Liw	Tas	41.64	1.41	14.83	8.56	0.06	16.14	12.18	2.26	0.69	90.01 97.76
BA08GS056	r	Liw-Liw	Tas	40.05	1.39	16.25	11.36	0.08	13.73	12.57	2.26	0.58	98.27
BA08GS056	с	Liw-Liw	Tas	41.26	1.20	15.16	9.37	0.06	15.57	11.98	2.32	0.75	97.67
BA08GS056	r	Liw-Liw	Tas	41.52	1.21	14.36	10.02	0.13	15.11	11.95	1.92	0.50	96.73
BA08GS056	с	Liw-Liw	Tas	41.53	1.26	15.55	10.48	0.18	14.49	12.15	2.12	0.72	98.47
BA08GS056 BA08GS056	r	Liw-Liw Liw-Liw	Tas Tas	41.32	1.28	14.74	9.56	0.14	15.39	12.57	2.46	0.52	97.98
BA08GS056	r c	Liw-Liw	Tas	40.04	1.43	15.62	12.57	0.20	13.28	12.16	2.04	0.56	97.90
BA08GS056	r	Liw-Liw	Tas	41.31 41.43	1.16 1.23	14.72 14.98	8.47	0.03	16.13	11.92	2.55	0.75	97.03
BA08GS056	c	Liw-Liw	Tas	39.74	1.23	14.98 15.69	8.53 13.75	0.04	16.20	12.26	2.31	0.78	97.77
BA08GS056	r	Liw-Liw	Tas	39.83	1.50	15.09	11.08	$0.15 \\ 0.08$	11.98 13.82	12.39 12.24	1.87	0.52	97.58
BA08GS056	r	Liw-Liw	Tas	41.36	1.39	14.62	8.25	0.08	15.82	12.24	1.89 2.24	0.61	97.21
BA08GS057	с	Liw-Liw	Tas	39.12	1.70	16.58	14.05	0.03	11.67	12.07	2.24	0.72 0.58	96.69 98.23
BA08GS057	r	Liw-Liw	Tas	41.27	1.18	14.33	10.82	0.03	14.98	12.10	2.10	0.38	98.25 97.26
BA08GS057	c	Liw-Liw	Tas	39.35	1.59	15.73	14.11	0.17	11.88	11.98	2.16	0.53	97.49
BA08GS057	r	Liw-Liw	Tas	39.91	1.44	15.20	11.09	0.06	14.17	12.26	2.10	0.59	96.82
BA08GS057	с	Liw-Liw	Tas	40.93	1.38	15.48	9.22	0.12	15.19	12.14	2.41	0.90	97.76
BA08GS057	r	Liw-Liw	Tas	40.09	1.75	14.80	10.79	0.09	14.79	12.21	2.02	0.50	97.02

Appendix 2.3 continued

Sample #	Spot Location	Intrusive Phase	Lab Location	SiO ₂	TiO ₂	Al ₂ O ₃	FeO	MnO	MgO	CaO	Na ₂ O	K ₂ O	Total
BA08GS057	с	Liw-Liw	Tas	40.93	1.50	15.10	8.57	0.12	15.89	12.38	2.07	0.64	97.19
BA08GS057	r	Liw-Liw	Tas	41.66	1.32	14.69	8.95	0.03	15.82	12.36	2.07	0.66	97.19
BA08GS057	с	Liw-Liw	Tas	41.41	1.24	14.85	8.77	0.11	15.83	11.93	2.03	0.71	97.07
BA08GS057	с	Liw-Liw	Tas	41.20	1.16	15.02	8.82	0.08	15.95	12.06	2.05	0.70	97.05
BA08GS057	r	Liw-Liw	Tas	41.90	1.17	14.77	8.61	0.10	15.92	12.04	2.49	0.65	97.64
BA08GS002	c	PHD	MIT	45.59	1.13	10.11	15.19	0.37	12.60	11.26	1.52	0.44	98.21
BA08GS002	r	PHD	MIT	46.24	1.32	8.69	13.83	0.45	13.76	11.30	1.36	0.47	97.42
BA08GS002	с	PHD	MIT	45.58	1.51	9.26	15.16	0.37	13.16	11.00	1.47	0.53	98.03
BA08GS002 BA08GS002	r	PHD	MIT	44.75	1.30	9.93	16.09	0.42	12.15	11.30	1.31	0.65	97.91
BA08GS002 BA08GS002	с	PHD	MIT	52.37	0.52	4.22	10.92	0.25	16.73	12.24	0.55	0.20	97.99
BA08GS002	r c	PHD PHD	MIT	50.45	0.69	5.44	12.10	0.41	15.93	11.61	0.78	0.22	97.63
BA08GS002	r	PHD	MIT MIT	51.73 46.74	1.23	8.44	13.38	0.43	11.99	10.24	1.14	0.39	98.96
BA08GS002	c	PHD	MIT	46.22	0.99 1.01	8.38	13.68	0.56	14.31	11.29	1.30	0.34	97.58
BA08GS002	r	PHD	MIT	40.22	0.92	9.30 7.85	14.37	0.45	12.89	11.43	1.40	0.39	97.46
BA08GS002	c	PHD	MIT	47.20	1.25	7.83	13.18	0.48	14.50	10.88	1.21	0.29	97.04
BA08GS002	г	PHD	MIT	47.25	1.10	8.22	13.91 13.58	0.48 0.46	14.20 14.04	11.32	1.19	0.37	97.91
BA08GS005	с	PHD	MIT	43.62	1.65	11.85	15.75	0.40	14.04	11.23	1.37	0.31	97.56
BA08GS005	r	PHD	MIT	45.47	1.30	9.88	15.98	0.41	12.15	11.08 11.37	1.51 1.07	0.66 0.67	98.19
BA08GS005	с	PHD	MIT	50.75	0.52	5.44	11.20	0.33	15.41	12.22	0.51	0.07	98.35 96.67
BA08GS005	r	PHD	MIT	44.42	1.65	10.30	15.74	0.47	12.20	11.06	1.38	0.61	97.83
BA08GS005	с	PHD	MIT	45.49	1.17	10.12	15.46	0.47	13.12	11.18	1.52	0.50	99.03
BA08GS005	r	PHD	MIT	41.05	2.35	13.86	15.56	0.29	10.96	11.96	1.73	0.59	98.36
BA08GS005	с	PHD	MIT	45.03	1.62	10.44	14.60	0.43	12.86	11.44	1.25	0.52	98.18
BA08GS005	г	PHD	MIT	40.63	2.00	13.49	15.02	0,35	11.00	12.25	1.61	0.64	97.00
BA08GS005	с	PHD	MIT	44.74	1.35	10.91	15.46	0.43	12.17	11.28	1.33	0.58	98.25
BA08GS005	г	PHD	MIT	44.54	1.39	10.75	16.33	0.40	11.67	11.14	1.34	0.67	98.24
BA08GS005	c	PHD	MIT	44.06	1.27	11.13	15.54	0.39	11.99	11.25	1.58	0.60	97.81
BA08GS005 BA08GS005	r	PHD	MIT	42.09	2.11	12.85	15.34	0.42	11.53	11.39	1.46	0.71	97.91
BA08GS005	c r	PHD PHD	MIT	44.45	1.28	10.99	14.59	0.45	12.69	11.08	1.55	0.58	97.66
BA08GS005	c	PHD	MIT MIT	44.41 44.13	1.37	10.70	15.90	0.46	11.95	11.27	1.24	0.63	97.93
BA08GS005	r	PHD	MIT	44.13	1.38 2.21	11.35	15.35	0.37	11.86	11.32	1.53	0.63	97.92
BA08GS005	c.	PHD	MIT	44.08	1.67	12.95 10.77	16.68 15.67	0.27	10.95	11.92	1.80	0.57	98.79
BA08GS005	r	PHD	MIT	43.27	1.96	12.24	10.50	0.38 0.09	11.81 15.52	11.23	1.33	0.74	97.69
BA08GS005	с	PHD	MIT	44.09	1.26	11.16	15.37	0.09	13.52	11.52 11.20	2.28	0.53	97.92
BA08GS005	r	PHD	MIT	41.90	2.05	13.92	10.52	0.12	14.30	11.20	1.52 2.11	0.60 0.59	97.61 97.44
BA08GS006	с	PHD	MIT	43.26	1.55	11.53	14.80	0.36	12.08	11.95	1.63	0.59	97.44 97.01
BA08GS006	r	PHD	MIT	45.02	1.57	9.73	14.85	0.38	12.73	11.41	1.55	0.52	97.76
BA08GS006	с	PHD	MIT	44.93	1.32	9.95	15.23	0.42	12.55	11.31	1.60	0.59	97.91
BA08GS006	r	PHD	MIT	44.14	1.28	10.09	14.70	0.48	12.12	10.87	1.52	0.58	95.78
BA08GS006	с	PHD	MIT	43.95	1.85	10.60	15.56	0.48	12.16	11.24	1.74	0.66	98.25
BA08GS006	r	PHD	MIT	43.36	1.83	11.04	16.01	0.34	11.40	11.35	1.55	0.52	97.41
BA08GS006	с	PHD	MIT	44.22	1.35	11.27	14.49	0.43	12.17	10.93	1.65	0.53	97.04
BA08GS006	r	PHD	MIT	44.92	1.35	9.81	14.72	0.43	12.71	11.24	1.61	0.56	97,35
BA08GS006	с	PHD	MIT	44.16	1.47	10.88	15.62	0.40	12.19	11.35	1.50	0.57	98.14
BA08GS006 BA08GS006	r	PHD	MIT	45.14	1,43	9.69	14.91	0.43	12.89	11.33	1.56	0.52	97.90
BA08GS006	с r	PHD PHD	MIT	42.33	2.30	11.95	14.52	0.39	12.16	11.43	1.84	0.72	97.63
BA08GS006	c	PHD	MIT MIT	44.93	1.55	9.55	14.74	0.40	13.21	11.19	1.46	0.53	97.56
3A08GS006	r	PHD	MIT	43.96	1.30	10.98	15.28	0.40	12.11	11.05	1.64	0.56	97.29
3A08GS006	c	PHD	MIT	48.39 44.25	0.99	7.64	13.40	0.41	14.45	10.58	1.31	0.28	97.45
3A08GS006	r	PHD	MIT	43.80	1.34 1.48	11.11 10.91	15.88	0.43	12.03	11.30	1.45	0.65	98.44
3A08GS006	c	PHD	MIT	45.16	1.48	10.91	16.06 15.02	0.36	11.55	10.86	1.82	0.64	97.48
3A08GS006	r	PHD	MIT	46.07	1.29	8.75		0.33	12.57	11.16	1.49	0.49	97.59
3A08GS006	с	PHD	MIT	44.70	1.23	10.43	14.73 15.14	0.36	13.10	11.13	1.36	0.44	97.16
3A08GS006	r	PHD	MIT	45.31	1.33	9.58	13.14	0.41 0.43	12.57 12.68	11.15 11.14	1.61 1.57	0.52	97.75
3A08GS030	с	PHD	MIT	45.94	1.07	9.65	13.89	0.43	12.08	10.73	1.57	0.60 0.44	97.09 96.64
3A08GS030	r	PHD	MIT	48.92	1.16	5.92	12.21	0.37	13.47	10.75	0.51	0.44	96.64 95.95
3A08GS030	с	PHD	MIT	44.41	1.51	10.64	14.11	0.36	12.57	11.04	1.29	0.52	95.95 96.47
3A08GS030	r	PHD	MIT	44.04	1.36	10.75	15.30	0.33	12.37	10.94	1.29	0.50	96.47 97.31
3A08GS030	с	PHD	MIT	44.12	1.32	11.11	14.84	0.44	12.49	10.94	1.38	0.52	97.31 96.53
3A08GS030	r	PHD	MIT	49.15	0.69	5.87	13.58	0.53	14.63	11.83	0.41	0.34	90.55 97.04
3A08GS030	с	PHD	MIT	44.49	1.18	10.97	14.24	0.34	12.65	10.91	1.31	0.33	97.04 96.56
3A08GS030	r	PHD	MIT	49.30	0.93	6.37	12.68	0.59	14.96	11.59	0.49	0.47	90.50
100000000	r	PHD	MIT	43.22	1.45	11.52							97.22
3A08GS030 3A08GS030		1110		45.66	1.40	11.94	15.86	0.44	11.96	11.09	1.22	0.61	9/ 1/

Appendix 2.3 continued

BAMEXISSOB r PHD MIT 4135 137 1146 156 0.37 12.15 1146 156 BAMEXISSOB r PHD MIT 4435 133 1146 156 0.37 12.23 1146 156 0.38 12.66 1166 14.33 0.54 BAMEXISSOD r PHD MIT 44.22 1.15 10.71 14.66 0.64 12.79 11.01 1.32 0.45 BAMEXISSOD r PHD MIT 44.22 1.15 10.77 1446 0.63 13.79 1.127 1.12 1.42 0.44 1.137 1.43 0.44 1.14 1.14 1.14 1.14 1.14 1.14 1.14 1.14 1.15 1.15 0.16 0.44 1.12 1.10 0.16 0.43 1.24 1.13 0.14 1.13 0.14 1.120 1.20 0.10 0.55 0.35 1.23 1.120 1.23 0.43	Sample #	Spot Location	Intrusive Phase	Lab Location	SiO ₂	TiO ₂	Al ₂ O ₃	FeO	MnO	MgO	CaO	Na ₂ O	K ₂ O	Total
BA08GS000 r PHD MTT 44.73 12.5 10.62 11.83 10.66 1.43 0.54 BA08GS000 r PHD MTT 44.23 1.15 10.73 14.66 0.40 12.29 11.04 1.37 0.36 BA08GS000 r PHD Tas 44.48 1.13 10.57 14.46 0.53 13.82 11.42 0.52 0.42 BA08GS000 r PHD Tas 44.20 1.152 14.90 0.44 12.94 1.00 1.55 1.43 0.53 1.23 1.12 1.00 0.44 1.24 1.00 1.55 1.30 0.64 1.24 1.00 1.55 1.35 0.50 1.30 0.51 1.35 0.50 1.30 0.51 1.35 0.51 1.35 0.56 0.35 1.28 1.40 1.20 1.20 0.55 1.34 1.31 1.31 0.54 1.41 1.30 1.31 1.31 0.31						1.37	11.97	15.88	0.39	11.79	11.03	1.46	0.65	98.07
BARGE0300 c PHD MIT 43.24 144 12.06 0.03 12.06 10.04 1.37 0.46 BARGE0300 c PHD Tas 44.48 1.13 10.73 14.46 0.38 13.09 11.04 1.37 0.46 BARGE0300 c PHD Tas 44.26 0.71 14.46 0.38 13.09 11.42 0.52 0.42 BARGE0300 c PHD Tas 44.33 1.158 1.56 0.48 12.44 1.05 1.00 0.55 BARGE0300 c PHD Tas 44.30 1.36 1.26 1.57 0.74 1.20 1.12 0.42 0.45 0.30 Das 0.53 1.25 0.13 0.30 Das 0.44 1.18 1.20 0.35 Das 1.20 1.20 1.20 1.20 1.20 1.20 1.20 1.20 1.20 1.20 1.20 1.20 1.20 1.20 <t< td=""><td></td><td></td><td></td><td></td><td></td><td></td><td></td><td></td><td></td><td></td><td>11.07</td><td>1.49</td><td></td><td>97.08</td></t<>											11.07	1.49		97.08
BABEGS100 r PHD MIT 45.23 11.5 10.73 14.66 0.40 12.79 11.07 12.70 11.07 12.70 11.07 12.70 11.07 12.70 11.07 12.70 10.87 BAMGS0300 r PHD Tas 44.48 1.13 10.37 14.46 0.38 12.04 10.47 1.08 10.0 BAMGS0300 r PHD Tas 43.17 12.33 11.58 15.69 0.48 12.04 10.47 1.08 1.00 0.55 BAMGS0300 r PHD Tas 49.42 0.65 5.69 13.15 0.59 15.05 11.8 0.50 1.01 1.13 0.31 BAMGS0303 r PHD Tas 45.68 1.28 1.47 1.420 0.52 1.3.8 1.50 0.31 BAMGS0303A r PHD Tas 45.68 1.38 9.47 14.22 0.50 1.3.8 1.1.9 <td< td=""><td></td><td></td><td></td><td></td><td></td><td></td><td></td><td></td><td></td><td></td><td></td><td></td><td></td><td>97.10</td></td<>														97.10
BADBCS000 c PHD Tas 44.4 1.13 10.77 14.46 0.38 15.06 11.07 12.1 0.42 BADBCS000 c PHD Tas 44.50 1.17 11.52 1.40 0.52 0.42 BADBCS000 c PHD Tas 44.31 1.32 11.58 1.56 0.64 1.204 11.05 1.30 0.64 BADBCS000 c PHD Tas 44.31 1.32 11.56 11.65 11.13 1.31 0.74 BADBCS000 c PHD Tas 43.60 1.28 11.66 11.31 1.31 0.37 0.44 1.20 1.21 1.20														97.04
BAMBGR030 r PHD Tas 462.0 0.91 6.87 13.44 0.55 13.22 11.42 0.52 0.62 BAMBGR030 r PHD Tas 44.50 1.17 11.52 14.09 0.44 1.04 1.03 1.04 1.03 0.055 BAMGR0300 r PHD Tas 49.42 0.65 5.59 13.15 0.59 15.05 11.8 0.51 0.30 0.64 1.04 1.13 1.31 0.74 BAMGR0300 r PHD Tas 43.08 1.36 1.21.11 1.60 1.1.31 1.31 0.37 BAMGR0303 r PHD Tas 45.44 1.18 2.7 1.33 1.34 1.12 1.43 0.33 BAMGR0303 r PHD Tas 45.44 1.32 1.02 1.55 1.32 1.14 1.43 1.33 0.34 BAMGR03033 r PHD Tas 45.44 <														97.83
BAUGS030 c PHD Tas 44.50 1.17 11.32 14.00 0.44 12.94 10.07 10.05 13.0 0.64 BAUGS030 c PHD Tas 44.31 13.58 11.56 11.66 11.37 10.00 0.55 BAUGS030 c PHD Tas 44.36 1.36 15.0 59 13.15 15.05 11.85 0.50 11.31 1.31 0.74 BAUGS0300 c PHD Tas 43.56 12.81 11.66 11.12 1.02 11.20 0.62 14.42 11.81 1.30 0.35 0.54 BAUGS0331 c PHD Tas 45.56 1.35 9.44 14.12 0.45 0.53 13.48 1.12 1.43 0.43 BAUGS0333 c PHD Tas 45.58 0.39 8.25 15.66 0.33 1.218 1.44 1.30 0.44 1.43 1.44 1.43 1.44														96.84 94.22
BAGES030 r PHD Tas 41.7 12.3 11.58 15.69 0.48 12.04 11.05 1.30 0.64 BAGES030 r PHD Tas 49.42 0.65 1.59 1.35 0.59 15.05 1.13 1.30 0.65 BAGES030 r PHD Tas 49.04 0.65 1.59 1.47 1.00 1.13 1.31 0.74 BAGES030 r PHD Tas 43.08 1.36 1.21 1.66 1.57 0.47 1.207 1.33 0.53 0.53 1.38 1.09 1.34 1.12 1.43 0.33 BAGES033A r PHD Tas 45.44 1.32 1.02 0.53 1.23 1.102 1.13 0.14 0.43 0.43 1.33 0.44 1.41 1.30 1.18 0.44 0.43 1.45 0.53 1.23 1.102 1.43 0.43 0.43 0.53 0.23 1.5	BA08GS030													94.22
BAORGX030 c PHD Tas 44,35 1.35 11.96 14.26 0.38 12.83 11.27 1.00 0.55 BAORGX030 c PHD Tas 43,08 1.36 12.11 16.05 0.41 11.66 11.3 0.51 0.30 0.74 BAORGX030 c PHD Tas 43,00 1.28 11.66 15.97 0.47 12.07 11.20 1.21 0.62 BAORGX033 r PHD Tas 45,04 1.32 10.62 14.22 0.42 14.22 11.3 0.35 BAORGX033, r PHD Tas 45,04 1.32 0.77 13.34 0.62 14.42 11.39 0.35 BAORGX033, r PHD Tas 45,04 1.32 0.27 14.22 0.55 13.48 11.92 1.34 0.43 BAORGX033, r PHD Tas 45,04 1.32 0.27 14.22 0.55 13.48 11.92 1.43 0.43 BAORGX033, r PHD Tas 45,44 1.18 2027 14.22 0.55 13.48 11.92 1.45 0.43 BAORGX033, r PHD Tas 45,44 0.93 0.25 15.00 0.55 12.03 11.07 1.08 0.43 BAORGX033, r PHD Tas 45,43 0.33 9.42 15.00 0.53 12.28 11.07 1.08 0.43 BAORGX033, r PHD Tas 44,48 1.33 9.42 14.17 0.67 14.42 14.14 1.20 1.22 0.148 0.43 BAORGX033, r PHD Tas 45,83 0.93 0.25 15.00 0.55 12.03 11.07 1.08 0.43 BAORGX033, r PHD Tas 45,83 0.93 0.25 15.00 0.55 11.45 1.20 1.18 0.44 BAORGX033, r PHD Tas 46.96 1.23 9.41 4.17 0.60 14.04 12.60 0.40 BAORGX033, r PHD Tas 44.04 1.54 1.33 9.40 14.51 0.43 12.60 11.40 1.22 0.51 BAORGX033B r PHD Tas 45.00 1.27 9.01 4.51 0.43 0.35 11.20 1.18 0.32 BAORGX033B r PHD Tas 45.00 1.57 9.47 14.68 0.54 13.5 0.12 9 1.14 0.32 BAORGX033B r PHD Tas 45.00 1.54 9.70 14.53 1.59 0.30 14.13 0.49 1.25 0.41 BAORGX033B r PHD Tas 45.00 1.54 9.78 14.52 0.55 13.56 10.97 1.29 0.41 BAORGX033B r PHD Tas 45.30 1.15 9.47 14.68 0.54 1.35 1.20 1.14 0.32 BAORGX033B r PHD Tas 45.30 1.15 9.41 4.59 0.55 13.50 1.077 1.29 0.41 BAORGX033B r PHD Tas 45.30 1.15 9.41 4.59 0.55 13.50 1.077 1.29 0.41 BAORGX033B r PHD Tas 45.30 1.15 9.41 4.59 0.55 13.50 1.077 1.29 0.41 BAORGX033B r PHD Tas 45.30 1.15 9.41 4.20 0.51 13.40 1.14 1.20 0.27 BAORGX033B r PHD Tas 45.30 1.15 9.41 4.20 0.51 13.40 1.14 1.20 1.24 1.42 0.47 BAORGX033B r PHD Tas 45.30 1.15 9.41 4.20 0.51 13.40 1.14 1.20 1.37 0.34 BAORGX033B r PHD Tas 45.30 1.15 9.41 4.59 0.55 13.50 1.13 1.12 1.12 0.41 BAORGX033B r PHD Tas 45.10 1.20 1.31 1.12 1.12 0.50 AARGX033B r PHD Tas 45.10 1.02 1.54 0.43 12.44 1.14 1.20 0.51 BAORGX033B r PHD Tas 45.40 0.6		r	PHD		43.17	1.23	11.58							97.18
BA08(S030) c PHD Tas 43.06 13.6 12.11 16.05 0.41 11.63 11.31 0.73 BA08(S030) r PHD Tas 45.06 11.22 11.66 15.97 0.47 12.07								14.26	0.38	12.83	11.27			97.95
BAMSCN303 r PHD Tas 43.60 1.28 11.66 15.97 0.47 12.07 1.20 1.20 1.21 0.76 BAMSCN33A r PHD Tas 45.68 1.35 9.44 14.12 0.45 13.44 1.129 1.35 0.54 BAMSCN33A r PHD Tas 44.44 1.12 1.002 14.95 0.52 13.34 1.12 1.33 0.54 BAMSCN33A r PHD Tas 44.34 1.32 1.002 14.95 0.52 1.34 1.14 1.34 0.43 BAMSCN33A r PHD Tas 47.74 1.33 9.49 14.54 0.48 1.22 1.16 0.14 1.16 1.18 0.34 BAMSCN33A r PHD Tas 44.74 1.33 9.49 14.54 0.48 1.26 1.13 1.13 1.19 1.22 0.51 BAMSCN33B r PHD											11.85	0.51	0.30	97.22
BAOB(S033)A r PHD Tas 46.94 1.12 7.97 13.34 0.02 1.42 1.88 1.50 0.35 BAOB(S033)A r PHD Tas 45.68 1.35 9.44 1.12 0.45 0.32 1.34 1.04 1.34 0.43 BAOB(S033)A r PHD Tas 44.48 1.37 1.028 1.28 1.12 1.12 1.43 0.43 BAOB(S033)A r PHD Tas 45.38 0.93 9.25 1.293 1.10 1.12 1.18 0.34 BAOB(S033)A r PHD Tas 44.74 1.03 1.42 1.42 1.145 1.22 0.51 BAOB(S033)B r PHD Tas 44.74 1.64 1.63 0.23 1.42 1.10 1.3 1.43 1.30 1.39 1.41 1.00 1.3 1.2 1.00 1.33 1.22 0.40 1.34 1.10 1.3														97.85
BA08(S033) c PHD Tas 45.68 135 9.44 14.12 0.45 13.84 11.12 1.43 0.43 BA08(S033)A c PHD Tas 45.44 1.12 0.02 14.95 0.52 13.88 11.02 1.43 0.64 BA08(S033)A c PHD Tas 45.83 0.93 8.25 15.02 0.55 12.98 11.45 1.53 0.64 BA08(S033)A r PHD Tas 44.74 13.3 9.49 14.54 0.48 12.20 1.61 8.44 1.41 1.66 14.44 1.43 1.54 0.44 1.43 1.52 0.40 BA08(S0338 r PHD Tas 44.53 1.36 0.23 15.60 0.47 1.23 1.14 1.53 0.32 1.53 0.30 1.36 1.42 1.29 0.40 BA08(S0338 r PHD Tas 46.50 1.52 1.51 1.42														98.09
														97.43
BA0803033A c PHD Tas 44.48 1.32 0.02 1.43 0.03 1.54 0.03 BA0803033A r PHD Tas 43.89 1.57 10.88 1.566 0.53 12.18 1.145 1.73 0.64 BA0803033A r PHD Tas 44.74 1.33 9.49 1.408 0.58 1.42 1.120 1.1.8 0.14 BA0803033A r PHD Tas 46.96 1.03 8.12 1.1.7 0.66 1.404 1.43 0.53 BA0803033B c PHD Tas 44.66 0.96 8.30 1.41.3 0.59 1.43 1.54 0.53 BA0803033B c PHD Tas 44.94 1.64 9.30 1.399 0.47 1.31.9 0.33 BA0803033B c PHD Tas 44.53 1.54 0.53 1.32.0 1.14 1.30 9.37 1.30.9 1.44 1.20 <td></td> <td>97.55 97.11</td>														97.55 97.11
BA080S033A c PHD Tas 43.49 1.57 10.88 15.66 0.53 12.18 11.45 17.30 0.643 BA080S033A r PHD Tas 47.36 0.93 9.25 15.02 0.55 12.93 11.07 1.18 0.43 BA080S033A r PHD Tas 44.74 0.93 9.25 1.52 0.55 12.93 11.06 1.22 0.51 BA080S033B r PHD Tas 44.96 1.03 9.14 1.40 1.22 0.51 BA080S033B r PHD Tas 44.94 1.64 9.00 1.45 0.14 1.10 1.37 0.24 BA080S033B r PHD Tas 40.46 1.54 15.23 1.59 0.27 1.35 0.10 1.35 0.11 1.39 0.47 1.35 1.12 1.20 0.41 BA080S033B r PHD Tas 45.20 1.15														97.69
BA08GS0333 r PHD Tas 45.83 0.93 9.25 15.02 0.55 12.93 11.07 1.08 0.43 BA08GS0334 r PHD Tas 44.74 1.33 9.49 14.54 0.48 14.20 11.36 1.22 0.51 BA08GS0338 r PHD Tas 44.74 1.33 9.49 14.54 0.48 14.20 11.40 1.22 0.40 BA08GS0338 r PHD Tas 44.76 1.03 8.12 14.17 0.60 14.04 11.40 1.22 0.40 BA08GS0338 r PHD Tas 44.76 0.93 8.0 14.13 0.59 14.30 11.40 1.22 0.40 BA08GS0338 r PHD Tas 45.70 1.27 9.05 14.50 0.57 14.30 11.40 1.22 0.39 BA08GS0338 r PHD Tas 44.04 1.54 9.30 14.13 0.59 14.31 11.0 1.37 0.32 BA08GS0338 r PHD Tas 45.70 1.27 9.05 14.50 0.50 13.66 11.42 1.29 0.39 BA08GS0338 r PHD Tas 44.04 1.54 9.30 0.47 13.15 11.09 1.39 0.54 BA08GS0338 r PHD Tas 45.13 1.05 9.47 14.68 0.54 13.55 11.27 1.32 0.41 BA08GS0338 r PHD Tas 45.13 1.05 9.47 14.68 0.54 13.55 11.27 1.32 0.41 BA08GS0338 r PHD Tas 45.10 1.15 9.98 14.55 0.55 13.56 10.77 1.29 0.41 BA08GS0338 r PHD Tas 45.00 1.61 15.23 11.91 0.12 13.14 1.20 0.21 0.42 BA08GS0338 r PHD Tas 45.80 1.06 8.77 14.19 0.57 13.30 11.24 0.48 BA08GS0338 r PHD Tas 45.80 1.06 8.77 14.19 0.57 13.30 11.24 1.27 0.47 BA08GS0338 r PHD Tas 45.80 1.06 8.77 14.19 0.57 13.34 11.24 1.27 0.47 BA08GS0338 r PHD Tas 45.80 1.07 31.21 14.42 1.23 0.11.44 1.27 0.47 BA08GS0338 r PHD Tas 45.80 1.06 8.77 14.19 0.57 13.34 11.24 1.55 0.67 BA08GS0338 r PHD Tas 45.80 1.06 8.77 14.19 0.57 13.46 1.12 0.54 BA08GS0338 r PHD Tas 45.80 1.06 8.77 14.19 0.57 13.46 1.12 0.54 BA08GS0340 r PHD MIT 44.52 1.57 1.02 15.46 0.43 12.34 11.54 0.55 BA08GS040 r PHD MIT 44.52 1.42 1.57 0.42 1.54 0.43 BA08GS0340 r PHD MIT 44.52 1.42 1.57 0.54 1.30 11.34 1.55 0.61 BA08GS040 r PHD MIT 44.52 1.42 1.57 1.24 1.55 0.61 BA08GS040 r PHD MIT 44.52 1.42 1.02 1.54 0.43 12.34 11.14 1.52 0.54 BA08GS040 r PHD MIT 44.52 1.42 1.07 14.89 0.43 12.34 11.14 1.52 0.54 BA08GS040 r PHD MIT 44.52 1.42 1.07 14.89 0.43 12.34 11.14 1.55 0.61 BA08GS040 r PHD MIT 44.52 1.42 1.00 15.56 0.41 12.50 1.11.3 1.51 0.54 BA08GS040 r PHD MIT 44.52 1.42 1.00 15.56 0.41 12.50 1.11.3 1.66 0.55 BA08GS040 r PHD MIT 44.52 1.42 1.00 15.50 0.41 12.55 11.13 1.66 0.55 BA08GS040 r PHD MIT 44.59 1.5	BA08GS033A	l c	PHD	Tas										98.13
BA0805033A c PHD Tas 44.74 133 9.40 14.54 0.48 12.0 11.20 11.20 0.51 BA0805033B r PHD Tas 44.74 133 9.40 14.54 0.48 12.20 11.36 1.22 0.40 BA0805033B r PHD Tas 44.15 1.36 10.23 15.60 0.47 12.59 11.43 1.54 0.53 BA0805033B r PHD Tas 44.15 1.36 10.23 15.60 0.47 12.59 11.43 1.54 0.53 BA0805033B r PHD Tas 44.94 1.64 9.30 13.99 0.47 13.15 11.09 1.39 0.54 BA0805033B r PHD Tas 44.94 1.64 9.30 13.99 0.47 13.15 11.09 1.39 0.54 BA0805033B r PHD Tas 44.94 1.64 9.30 13.99 0.47 13.15 11.09 1.39 0.54 BA0805033B r PHD Tas 44.94 1.64 9.54 13.53 11.27 1.32 0.41 BA0805033B r PHD Tas 44.94 1.64 9.54 13.53 11.27 1.32 0.41 BA0805033B r PHD Tas 45.10 1.15 9.94 14.50 0.55 13.56 10.97 1.29 0.41 BA0805033B r PHD Tas 45.10 1.15 9.94 14.52 0.55 13.56 10.97 1.29 0.41 BA0805033B r PHD Tas 45.00 1.61 15.35 11.91 1.20 1.11.4 0.48 BA0805033B r PHD Tas 45.00 1.61 15.31 1.91 0.12 13.14 1.00 2.14 0.48 BA0805033B r PHD Tas 45.80 1.06 8.77 14.19 0.57 13.80 11.24 1.27 0.47 BA0805033B r PHD Tas 45.80 1.06 8.77 14.19 0.57 13.40 11.24 1.27 0.47 BA0805033B r PHD Tas 45.80 1.06 8.77 14.19 0.57 13.40 11.24 1.57 0.57 BA0805033B r PHD Tas 45.80 1.06 8.77 14.19 0.57 13.40 11.24 1.52 0.56 BA0805033B r PHD Tas 45.80 1.06 8.77 14.19 0.57 13.40 11.24 1.52 0.56 BA0805033B r PHD Tas 45.80 1.06 8.77 14.19 0.57 13.40 11.24 1.55 0.67 BA0805033B r PHD Tas 45.80 1.06 8.77 14.19 0.57 13.40 11.24 1.55 0.67 BA08050340 r PHD MIT 45.27 1.25 9.97 14.89 0.42 12.36 11.35 1.15 0.54 BA0805040 r PHD MIT 45.27 125 9.97 14.89 0.42 12.69 11.13 1.51 0.53 BA0805040 r PHD MIT 45.27 125 9.97 14.89 0.42 12.69 11.13 1.51 0.54 BA0805040 r PHD MIT 45.27 125 9.97 14.89 0.42 12.60 11.14 1.52 0.53 BA0805040 r PHD MIT 45.27 125 9.97 14.89 0.42 12.60 11.14 1.52 0.53 BA0805040 r PHD MIT 45.27 125 9.97 14.89 0.42 12.60 11.13 1.51 0.54 BA0805040 r PHD MIT 45.27 125 9.97 14.89 0.42 12.60 11.13 1.51 0.54 BA0805040 r PHD MIT 45.27 125 9.97 14.89 0.42 12.60 11.13 1.51 0.54 BA0805040 r PHD MIT 45.27 125 9.97 14.89 0.42 12.60 11.13 1.51 0.54 BA0805040 r PHD MIT 45.27 125 9.97 14.89 0.42 12.60 11.14 1.52 0					45.83	0.93	9.25	15.02						97.08
BA08G0333 r PHD Tas 44.06 103 8.12 14.17 0.60 14.40 1.22 0.40 BA08G0338 c PHD Tas 44.05 1.36 10.23 15.60 0.47 12.59 11.43 1.54 0.33 BA08G0338 r PHD Tas 45.70 1.27 9.05 14.50 0.59 14.31 1.10 1.37 0.32 BA08G0338 r PHD Tas 45.70 1.27 9.05 14.50 0.59 14.31 1.10 1.37 0.32 BA08G0338 r PHD Tas 44.94 1.64 9.30 13.99 0.47 13.15 11.42 1.27 0.39 BA08G0338 r PHD Tas 45.10 1.57 9.05 14.50 0.59 14.33 11.27 1.32 0.41 BA08G0338 r PHD Tas 45.10 1.59 9.81 1.59 0.20 13.32 12.22 2.19 0.50 BA08G0338 r PHD Tas 45.10 1.89 7.84 1.45 0.55 14.62 0.53 13.20 1.127 1.32 0.41 BA08G0338 r PHD Tas 45.20 1.15 9.98 14.55 0.55 13.20 1.07 1.27 0.34 BA08G0338 r PHD Tas 45.10 1.98 9.58 14.62 0.53 13.20 1.14 1.20 0.41 BA08G0338 r PHD Tas 45.10 1.98 9.58 14.62 0.53 13.20 1.14 1.20 0.41 BA08G0338 r PHD Tas 45.10 1.98 9.57 14.62 0.53 13.20 1.14 1.20 0.34 BA08G0338 r PHD Tas 45.80 1.06 8.97 14.19 0.57 13.80 11.46 1.54 0.37 BA08G0338 r PHD Tas 45.80 1.06 8.97 14.19 0.57 13.80 11.24 1.27 0.47 BA08G0338 r PHD Tas 45.80 1.06 8.97 14.19 0.57 13.80 11.24 1.27 0.47 BA08G0338 r PHD Tas 45.80 1.06 8.97 14.19 0.57 13.80 11.24 1.27 0.47 BA08G0338 r PHD Tas 45.80 1.06 8.97 14.19 0.50 13.13 11.37 1.28 0.56 BA08G0338 r PHD Tas 44.06 1.61 9.33 14.47 0.50 13.13 11.37 1.28 0.56 BA08G0340 r PHD MIT 44.59 1.18 10.22 15.46 0.43 12.34 11.45 0.57 BA08G0340 r PHD MIT 44.52 1.67 10.25 15.46 0.43 12.34 11.44 1.52 0.54 BA08G0340 r PHD MIT 44.52 1.27 1.28 9.07 14.89 0.42 12.36 11.35 1.55 0.61 BA08G0340 r PHD MIT 45.27 1.28 9.07 14.89 0.42 12.36 11.35 1.55 0.61 BA08G0340 r PHD MIT 45.27 1.28 9.07 14.89 0.42 12.46 11.17 1.54 0.59 BA08G0340 r PHD MIT 45.27 1.28 9.07 14.89 0.42 12.46 11.17 1.54 0.59 BA08G0340 r PHD MIT 45.27 1.28 1.13 1.51 0.54 BA08G0340 r PHD MIT 45.27 1.28 1.50 0.44 13.07 11.48 1.51 0.50 BA08G0340 r PHD MIT 45.24 1.65 9.56 14.09 0.41 12.64 11.17 1.54 0.59 BA08G0340 r PHD MIT 45.24 1.65 9.56 14.09 0.41 12.64 11.17 1.54 0.59 BA08G0340 r PHD MIT 45.24 1.65 9.56 14.09 0.41 12.64 11.17 1.54 0.59 BA08G0340 r PHD MIT 45.27 1.28 1.55 0.61 1.30 0.44 1.140 0.55 0.54 BA08G034									0.58	14.21				97.95
BA08GS033B c PHD Tas 44.15 1.36 10.23 15.60 0.47 12.59 11.43 1.24 0.30 BA08GS033B c PHD Tas 445.60 0.96 8.30 14.13 0.57 12.39 0.34 13.09 0.47 12.39 0.34 BA08GS033B c PHD Tas 44.94 1.64 9.30 13.59 0.43 13.15 11.09 1.39 0.54 BA08GS033B c PHD Tas 44.51 1.15 9.47 14.68 0.54 13.55 11.27 1.32 0.64 BA08GS033B c PHD Tas 45.30 1.08 9.55 14.62 0.53 13.30 11.07 1.37 0.34 BA08GS033B c PHD Tas 44.16 0.98 9.13 14.59 1.33 11.07 1.37 0.34 BA08GS033B c PHD Tas 44.16 0.48 1.24<													0.51	96.35
BA08GS033B r PHD Tas 46.36 0.96 8.30 14.30 0.59 14.31 11.20 11.37 0.33 BA08GS033B r PHD Tas 44.94 1.27 9.05 14.51 0.59 14.31 11.00 1.32 0.32 0.39 BA08GS033B r PHD Tas 44.94 1.64 9.30 13.99 0.47 13.15 11.00 1.32 0.41 0.50 BA08GS033B r PHD Tas 45.30 1.05 9.47 14.64 0.54 13.55 1.55 10.57 11.41 1.30 0.37 BA08GS033B r PHD Tas 45.30 1.06 9.55 14.62 0.53 13.73 11.07 1.37 0.32 BA08GS033B r PHD Tas 45.80 1.06 8.77 14.19 0.57 13.40 1.43 1.34 1.32 1.44 1.25 0.47 BA08GS03														97.92
BA08G8033B c PHD Tas 445.70 1.27 0.05 14.50 0.57 13.65 11.42 11.39 0.54 BA08G8033B c PHD Tas 440.46 1.54 15.23 11.59 0.20 13.32 11.22 12.22 1.21 0.54 BA08G8033B c PHD Tas 440.46 1.54 1.55 11.57 0.20 13.32 11.24 1.22 0.21 0.34 BA08G8033B c PHD Tas 45.30 1.08 9.55 14.56 0.55 13.56 10.97 1.27 0.34 BA08G8033B c PHD Tas 40.16 0.98 9.13 14.59 0.53 13.30 11.74 1.43 1.24 1.27 0.44 BA08G8033B c PHD Tas 45.80 1.06 8.77 14.19 0.57 13.80 11.24 1.27 0.47 BA08G80338 c PHD T														97.90
BA08GS033B r PHD Tas 44.94 1.44 9.30 1.33 1.142 1.23 0.34 BA08GS033B c PHD Tas 40.46 1.54 15.23 11.39 0.47 13.15 11.09 1.23 0.41 BA08GS033B r PHD Tas 45.13 1.05 9.47 14.68 0.54 1.35.2 11.22 2.19 0.41 BA08GS033B r PHD Tas 45.20 1.15 9.98 14.55 0.55 13.56 10.97 1.29 0.41 BA08GS033B r PHD Tas 40.90 1.61 15.35 11.91 0.51 13.46 1.46 1.19 0.40 BA08GS033B r PHD Tas 45.80 1.06 8.77 14.19 0.57 13.86 11.24 14.48 0.38 12.15 11.24 14.48 0.38 12.15 11.24 14.48 0.38 12.15 11.29 <														97.94
$ \begin{array}{cccccccccccccccccccccccccccccccccccc$														97.77
BA08GS033B r PHD Tas 45.13 10.5 9.47 14.68 0.54 13.25 11.27 1.32 0.41 BA08GS033B r PHD Tas 45.20 1.15 9.98 14.55 0.53 13.55 11.27 1.32 0.41 BA08GS033B r PHD Tas 40.90 1.61 15.35 11.91 0.12 13.14 12.10 2.14 0.48 BA08GS033B r PHD Tas 46.16 0.98 9.13 14.59 0.59 13.36 11.24 1.48 0.38 12.16 1.40 0.41 BA08GS033B r PHD Tas 45.10 1.73 11.24 14.43 0.38 12.24 1.14 14.83 0.38 12.24 11.44 14.83 0.38 12.36 11.35 1.55 0.67 BA08GS0304 c PHD MIT 44.29 1.61 9.33 14.71 0.50 13.13 <td< td=""><td></td><td></td><td></td><td></td><td></td><td></td><td></td><td></td><td></td><td></td><td></td><td></td><td></td><td>96.50 97.25</td></td<>														96.50 97.25
BA08GS033B c PHD Tas 45 20 115 9.98 14.55 0.55 13.56 10.97 1.29 0.41 BA08GS033B r PHD Tas 45.30 1.08 9.55 14.62 0.53 13.20 11.14 1.13 0.30 BA08GS033B c PHD Tas 40.50 1.61 15.35 11.91 0.12 0.31 11.07 1.37 0.34 BA08GS033B c PHD Tas 45.80 1.06 8.77 14.19 0.57 13.80 11.24 1.27 0.47 BA08GS033B c PHD Tas 44.96 1.61 9.33 14.71 0.50 13.13 11.37 1.28 0.56 BA08GS040 c PHD Tas 44.96 1.61 9.33 14.71 0.50 13.13 11.37 1.28 0.56 BA08GS040 c PHD MIT 45.27 1.25 9.97 14.89	BA08GS033B	r												97.43
BA08CS033B r PHD Tas 45.30 1.08 9.55 1.462 0.53 13.20 1.1.14 1.35 0.37 BA08CS033B r PHD Tas 40.616 0.98 9.13 14.59 0.59 13.44 12.10 2.14 0.34 BA08CS033B r PHD Tas 45.83 1.27 9.20 14.47 0.51 13.46 11.46 1.19 0.47 BA08CS033B r PHD Tas 43.10 1.73 11.24 1.43 0.38 12.15 11.24 1.27 0.47 BA08CS033B r PHD Tas 44.96 1.61 9.33 1.471 0.50 13.13 11.37 1.28 0.56 BA08CS040 c PHD MIT 44.50 1.8 10.22 1.54 0.43 12.36 11.14 1.55 0.51 BA08CS040 r PHD MIT 45.27 1.25 10.31 11.41 </td <td>BA08GS033B</td> <td>с</td> <td>PHD</td> <td>Tas</td> <td>45.20</td> <td>1.15</td> <td></td> <td></td> <td></td> <td></td> <td></td> <td></td> <td></td> <td>97.67</td>	BA08GS033B	с	PHD	Tas	45.20	1.15								97.67
BA08GS033B c PHD Tas 40.90 1.61 15.35 11.91 0.12 13.14 12.10 2.14 0.48 BA08GS033B c PHD Tas 45.83 1.27 9.20 14.47 0.51 13.46 1.107 1.37 0.34 BA08GS033B c PHD Tas 45.80 1.06 8.77 14.19 0.57 13.80 11.24 1.55 0.67 BA08GS033B c PHD Tas 44.96 1.61 9.33 14.71 0.50 13.13 11.37 1.22 0.54 BA08GS040 c PHD MIT 44.22 1.67 10.25 15.46 0.43 12.34 11.14 1.52 0.54 BA08GS040 r PHD MIT 45.27 1.25 19.77 14.89 0.42 1.266 11.13 1.51 0.53 BA08GS040 c PHD MIT 45.27 1.25 19.17 1.450<				Tas	45.30	1.08	9.55	14.62	0.53					97.13
BA08GS033B c PHD Tas 45.83 12.7 9.10 14.47 0.51 13.46 11.96 1.99 0.44 BA08GS033B r PHD Tas 45.80 10.6 8.77 14.19 0.57 13.80 11.24 1.55 0.67 BA08GS033B r PHD Tas 44.96 1.61 9.33 14.71 0.50 13.13 11.37 1.24 1.55 0.67 BA08GS040 c PHD Tas 44.96 1.61 9.33 14.71 0.50 13.13 11.37 1.28 0.54 BA08GS040 r PHD MIT 45.27 12.55 15.46 0.43 12.36 11.15 1.55 0.51 BA08GS040 r PHD MIT 45.27 12.5 19.97 14.89 0.42 12.66 11.3 1.51 0.53 BA08GS040 r PHD MIT 44.35 1.45 10.27 14.99 <td></td> <td></td> <td></td> <td></td> <td></td> <td></td> <td></td> <td>11.91</td> <td>0.12</td> <td>13.14</td> <td>12.10</td> <td></td> <td></td> <td>97.75</td>								11.91	0.12	13.14	12.10			97.75
$\begin{array}{c c c c c c c c c c c c c c c c c c c $											11.07	1.37	0.34	97.98
$\begin{array}{cccccccccccccccccccccccccccccccccccc$														97.79
$\begin{array}{c c c c c c c c c c c c c c c c c c c $														97.17
BA08GS040 c PHD MIT 44.59 11.8 12.2 15.44 0.43 12.34 11.15 12.35 0.54 BA08GS040 r PHD MIT 44.22 1.67 10.25 15.44 0.43 12.36 11.35 1.55 0.51 BA08GS040 c PHD MIT 45.27 12.5 9.97 14.89 0.42 12.96 11.13 1.51 0.53 BA08GS040 r PHD MIT 45.10 12.9 9.94 15.00 0.41 12.62 11.21 1.60 0.51 BA08GS040 r PHD MIT 44.40 150 10.29 15.30 0.43 12.46 11.17 1.54 0.59 BA08GS040 r PHD MIT 44.40 150 10.29 15.30 0.45 12.86 11.35 1.44 0.58 BA08GS040 r PHD MIT 45.24 1.65 9.26 14.09														96.90
BA08GS040 r PHD MIT 44.22 1.67 10.25 15.46 0.43 12.36 11.35 1.55 0.61 BA08GS040 c PHD MIT 45.08 1.25 10.37 14.87 0.46 12.96 11.13 1.51 0.54 BA08GS040 c PHD MIT 45.10 1.29 9.97 14.89 0.42 12.96 11.13 1.51 0.53 BA08GS040 c PHD MIT 44.45 1.45 10.27 14.99 0.43 12.64 11.17 1.54 0.59 BA08GS040 r PHD MIT 44.45 1.42 10.90 15.40 0.38 12.25 11.13 1.56 0.55 BA08GS040 r PHD MIT 44.92 1.42 1.00 0.40 13.07 11.48 1.51 0.50 BA08GS040 r PHD MIT 44.52 1.42 0.30 1.3.62 11.15 <td></td> <td>97.45 97.40</td>														97.45 97.40
BA08GS040 c PHD MIT 45.08 1.25 10.37 14.87 0.46 12.89 11.16 1.54 0.49 BA08GS040 r PHD MIT 45.27 1.25 9.97 14.89 0.42 12.96 11.13 1.51 0.54 BA08GS040 r PHD MIT 44.55 1.27 14.99 0.43 12.64 11.17 1.54 0.59 BA08GS040 r PHD MIT 43.57 1.28 11.15 1.90 0.41 12.15 11.21 1.60 0.61 BA08GS040 r PHD MIT 44.52 1.42 10.90 15.44 0.38 12.86 11.35 1.44 0.55 BA08GS040 r PHD MIT 45.24 1.65 9.56 1.40 0.40 13.07 1.148 1.51 0.50 BA08GS040 r PHD MIT 44.76 1.66 10.26 15.33 0.44	BA08GS040	r	PHD	MIT										97.90
BA08GS040 c PHD MIT 41.00 11.00 0.11 12.00 11.10 11.10 11.10 0.53 BA08GS040 r PHD MIT 44.45 1.45 10.27 14.99 0.43 12.64 11.17 1.54 0.59 BA08GS040 c PHD MIT 43.57 1.28 11.15 15.19 0.43 12.64 11.17 1.54 0.59 BA08GS040 c PHD MIT 44.52 1.42 10.90 15.44 0.38 12.55 11.13 1.66 0.55 BA08GS040 c PHD MIT 45.24 1.65 9.56 14.09 0.40 13.07 11.48 1.51 0.50 BA08GS040 r PHD MIT 45.24 1.36 9.24 14.29 0.39 13.62 11.35 1.57 0.47 BA08GS040 r PHD MIT 44.76 1.66 10.26 15.56 0.47 <td></td> <td>с</td> <td></td> <td>MIT</td> <td>45.08</td> <td>1.25</td> <td>10.37</td> <td>14.87</td> <td>0.46</td> <td></td> <td></td> <td></td> <td></td> <td>98.11</td>		с		MIT	45.08	1.25	10.37	14.87	0.46					98.11
BA08GS040 r PHD MIT 44.45 1.4.5 1.4.9 0.4.1 1.4.2.1 1.5.3 0.53 BA08GS040 c PHD MIT 43.57 1.28 11.15 15.19 0.41 12.15 11.21 1.60 0.61 BA08GS040 r PHD MIT 44.45 1.42 10.90 15.30 0.45 12.86 11.15 1.44 0.58 BA08GS040 r PHD MIT 44.52 1.42 10.90 15.44 0.38 12.55 11.13 1.66 0.55 BA08GS040 r PHD MIT 45.24 1.65 9.56 14.09 0.40 13.07 11.48 1.57 0.47 BA08GS040 c PHD MIT 44.76 1.66 10.26 15.56 0.47 12.74 11.22 1.51 0.64 BA08GS040 r PHD MIT 40.33 2.30 14.71 12.54 11.27 12.								14.89	0.42	12.96	11.13			97.94
BA08GS040 c PHD MIT 43.57 1.28 11.15 15.19 0.41 12.15 11.21 1.60 0.59 BA08GS040 r PHD MIT 44.40 1.50 10.29 15.30 0.45 12.86 11.35 1.44 0.58 BA08GS040 c PHD MIT 44.52 1.42 10.90 15.44 0.38 12.55 11.13 1.66 0.55 BA08GS040 c PHD MIT 45.24 1.65 9.56 14.09 0.40 13.07 11.48 1.51 0.60 BA08GS040 r PHD MIT 46.24 1.36 9.24 14.29 0.39 13.62 11.36 1.57 0.47 BA08GS040 r PHD MIT 44.01 1.62 10.54 15.33 0.44 12.24 11.21 1.51 0.64 BA08GS040 r HMG MIT 40.33 2.30 14.71 10.79 <td></td> <td></td> <td></td> <td></td> <td></td> <td></td> <td></td> <td></td> <td></td> <td>12.62</td> <td>11.22</td> <td>1.53</td> <td>0.53</td> <td>97.65</td>										12.62	11.22	1.53	0.53	97.65
BA08GS040 r PHD MIT 44.40 1.50 10.19 15.30 0.45 12.16 11.24 1.00 0.58 BA08GS040 c PHD MIT 44.52 1.42 10.90 15.44 0.38 12.55 11.13 1.66 0.55 BA08GS040 r PHD MIT 45.24 1.65 9.56 14.09 0.40 13.07 11.48 1.51 0.50 BA08GS040 r PHD MIT 45.24 1.36 9.24 14.29 0.39 13.62 11.35 1.66 0.55 BA08GS040 c PHD MIT 44.06 1.62 10.56 0.47 12.74 11.28 1.53 0.64 BA08GS040 r PHD MIT 44.01 1.62 10.54 15.33 0.44 12.54 11.22 1.51 0.64 BA08GS044 r HMG MIT 40.33 2.30 14.71 10.79 0.10													0.59	97.52
BA08GS040 c PHD MIT 44.52 1.42 10.50 15.35 0.135 11.55 0.50 BA08GS040 c PHD MIT 45.24 1.65 9.56 14.09 0.40 13.07 11.48 1.57 0.62 BA08GS040 c PHD MIT 46.24 1.36 9.24 14.29 0.39 13.62 11.36 1.57 0.62 BA08GS040 c PHD MIT 44.76 1.66 10.26 15.56 0.47 12.24 11.22 1.51 0.64 BA08GS040 r PHD MIT 41.03 2.35 14.04 11.34 0.12 14.18 12.26 0.58 BA08GS044 r HMG MIT 40.72 2.53														97.17
BA08GS040 r PHD MIT 45.24 1.65 9.56 14.07 0.30 11.30 11.48 1.51 0.50 BA08GS040 c PHD MIT 43.95 1.27 11.16 16.25 0.48 12.04 11.15 1.59 0.62 BA08GS040 r PHD MIT 46.24 1.36 9.24 14.29 0.39 13.62 11.36 1.57 0.47 BA08GS040 r PHD MIT 44.76 1.66 10.26 15.56 0.47 12.74 11.28 1.53 0.64 BA08GS040 r PHD MIT 44.01 1.62 10.54 15.33 0.44 12.54 11.27 2.26 0.46 BA08GS044 r HMG MIT 40.32 2.30 14.71 10.79 0.10 14.05 12.17 2.22 0.73 BA08GS004 r HMG MIT 40.72 2.53 14.06 11.42 <td></td> <td>98.17</td>														98.17
BA08GS040 c PHD MIT 43.95 1.27 11.16 1.60 1.180 11.40 11.46 1.15 1.59 0.62 BA08GS040 r PHD MIT 46.24 1.36 9.24 14.29 0.39 13.62 11.36 1.57 0.47 BA08GS040 c PHD MIT 44.76 1.66 10.26 15.56 0.47 12.74 11.28 1.53 0.64 BA08GS040 c PHD MIT 44.01 1.62 10.54 15.33 0.44 12.54 11.22 1.51 0.64 BA08GS044 c HMG MIT 40.33 2.30 14.71 10.79 0.10 14.05 12.17 2.22 0.73 BA08GS004 r HMG MIT 40.57 2.65 14.06 11.42 0.18 14.06 11.90 2.36 0.66 BA08GS004 r HMG MIT 40.70 2.29 14.15 <td></td> <td>98.54</td>														98.54
$ \begin{array}{cccccccccccccccccccccccccccccccccccc$														97.51 98.51
$ \begin{array}{cccccccccccccccccccccccccccccccccccc$		r												98.51
$ \begin{array}{cccccccccccccccccccccccccccccccccccc$						1.66	10.26							98.90
BA08GS004 r HMG MIT 40.33 2.30 14.71 10.75 11.42 11.31 2.17 2.20 0.40 BA08GS004 c HMG MIT 40.33 2.30 14.71 10.79 0.10 14.405 12.17 2.20 0.73 BA08GS004 c HMG MIT 40.72 2.53 14.04 11.34 0.12 14.418 11.83 2.26 0.58 BA08GS004 r HMG MIT 40.57 2.65 14.06 11.42 0.18 14.06 11.90 2.36 0.66 BA08GS004 c HMG MIT 40.70 2.29 14.15 10.53 0.13 14.19 12.08 2.38 0.45 BA08GS004 c HMG MIT 40.16 2.33 14.84 10.85 0.08 14.09 12.21 2.10 0.71 BA08GS004 r HMG MIT 40.31 2.34 14.44 10.88 0.12 14.29 12.00 2.38 0.66 BA08GS004											11.22	1.51		97.85
BA08GS004 c HMG MIT 40.72 2.53 14.04 11.34 0.12 14.18 11.83 2.26 0.58 BA08GS004 r HMG MIT 40.72 2.53 14.06 11.34 0.12 14.18 11.83 2.26 0.58 BA08GS004 c HMG MIT 40.70 2.29 14.15 10.53 0.13 14.19 12.08 2.38 0.45 BA08GS004 c HMG MIT 42.00 3.58 11.56 10.38 0.30 14.41 11.41 2.42 0.56 BA08GS004 c HMG MIT 42.00 3.58 11.56 10.38 0.30 14.41 11.41 2.42 0.56 BA08GS004 c HMG MIT 40.16 2.33 14.84 10.88 0.12 14.29 12.00 2.38 0.66 BA08GS004 c HMG MIT 40.31 2.31 14.44 10.88 0.12 14.29 12.00 2.38 0.66 BA08GS004 c<														97.51
BA08GS004 r HMG MIT 40.57 2.65 14.06 11.33 0.12 14.16 11.80 2.20 0.58 BA08GS004 c HMG MIT 40.57 2.65 14.06 11.42 0.18 14.06 11.90 2.36 0.66 BA08GS004 c HMG MIT 42.00 3.58 11.56 10.38 0.30 14.41 11.41 2.42 0.56 BA08GS004 r HMG MIT 42.00 3.58 11.56 10.38 0.30 14.41 11.41 2.42 0.56 BA08GS004 r HMG MIT 40.16 2.33 14.84 10.85 0.08 14.09 12.21 2.10 0.71 BA08GS004 r HMG MIT 40.31 2.34 14.56 10.66 0.11 14.49 12.16 2.19 0.69 BA08GS004 r HMG MIT 39.68 2.17 15.39 10.88 </td <td></td> <td>97.41</td>														97.41
BA08GS004 c HMG MIT 40.70 2.29 14.15 11.12 0.13 14.19 12.08 2.38 0.45 BA08GS004 r HMG MIT 42.00 3.58 11.56 10.38 0.30 14.19 12.08 2.38 0.45 BA08GS004 r HMG MIT 42.00 3.58 11.56 10.38 0.30 14.41 11.41 2.42 0.56 BA08GS004 c HMG MIT 40.16 2.33 14.84 10.85 0.08 14.09 12.21 2.10 0.71 BA08GS004 r HMG MIT 40.31 2.34 14.56 10.66 0.11 14.49 12.16 2.19 0.69 BA08GS004 r HMG MIT 41.07 3.11 12.71 10.96 0.16 14.29 12.06 2.19 0.69 BA08GS004 r HMG MIT 40.71 2.38 14.70 10.75 </td <td></td> <td>97.60</td>														97.60
BA08GS004 r HMG MIT 42.00 3.58 11.56 10.38 14.41 11.41 2.42 0.56 BA08GS004 c HMG MIT 40.16 2.33 14.84 10.85 0.08 14.41 11.41 2.42 0.56 BA08GS004 r HMG MIT 40.16 2.33 14.84 10.85 0.08 14.99 12.21 2.10 0.71 BA08GS004 r HMG MIT 40.31 2.34 14.44 10.88 0.12 14.29 12.00 2.38 0.66 BA08GS004 r HMG MIT 40.31 2.34 14.56 10.66 0.11 14.49 12.16 2.19 0.69 BA08GS004 r HMG MIT 41.07 3.11 12.71 10.96 0.16 14.26 11.95 2.44 0.61 BA08GS004 r HMG MIT 40.71 2.38 14.70 10.69 0.09 </td <td></td> <td>97.86</td>														97.86
BA08GS004 c HMG MIT 40.16 2.33 14.84 10.85 0.08 14.09 12.21 2.10 0.71 BA08GS004 r HMG MIT 39.99 2.41 14.44 10.85 0.08 14.09 12.21 2.10 0.71 BA08GS004 r HMG MIT 40.31 2.34 14.44 10.88 0.12 14.29 12.00 2.38 0.66 BA08GS004 c HMG MIT 40.31 2.34 14.56 10.66 0.11 14.49 12.16 2.19 0.69 BA08GS004 c HMG MIT 41.07 3.11 12.71 10.96 0.16 14.26 11.95 2.41 0.61 BA08GS004 c HMG MIT 40.71 2.38 14.70 10.69 0.09 14.19 12.24 2.14 0.71 BA08GS011 c HMG MIT 40.27 2.26 14.97 10.75 </td <td></td> <td></td> <td></td> <td></td> <td></td> <td>0.00</td> <td></td> <td></td> <td></td> <td></td> <td></td> <td></td> <td></td> <td>96.90</td>						0.00								96.90
BA08GS004 r HMG MIT 39.99 2.41 14.44 10.88 0.12 14.29 12.00 2.38 0.66 BA08GS004 c HMG MIT 40.31 2.34 14.56 10.66 0.11 14.29 12.16 2.19 0.69 BA08GS004 c HMG MIT 41.07 3.11 12.71 10.96 0.16 14.29 12.16 2.19 0.69 BA08GS004 r HMG MIT 39.68 2.17 15.39 10.88 0.11 13.81 12.35 2.19 0.49 BA08GS004 r HMG MIT 40.71 2.38 14.70 10.69 0.09 14.19 12.24 2.14 0.71 BA08GS011 c HMG MIT 40.27 2.26 14.97 10.75 0.09 14.11 11.84 2.22 0.71 BA08GS029 r HMG MIT 40.92 2.32 14.30 10.71 </td <td></td> <td>96.61 97.38</td>														96.61 97.38
BA08GS004 c HMG MIT 40.31 2.34 14.56 10.66 0.11 14.49 12.16 2.19 0.69 BA08GS004 r HMG MIT 41.07 3.11 12.71 10.96 0.16 14.49 12.16 2.19 0.69 BA08GS004 r HMG MIT 41.07 3.11 12.71 10.96 0.16 14.26 11.95 2.41 0.61 BA08GS004 c HMG MIT 39.68 2.17 15.39 10.88 0.11 13.81 12.35 2.19 0.49 BA08GS001 c HMG MIT 40.27 2.26 14.97 10.75 0.09 14.11 11.84 2.22 0.71 BA08GS011 r HMG MIT 40.41 2.55 15.02 11.02 0.13 13.33 11.90 2.21 0.69 BA08GS029 r HMG MIT 40.92 2.32 14.30 10.71 </td <td>BA08GS004</td> <td></td> <td>97.38 97.16</td>	BA08GS004													97.38 97.16
BA08GS004 r HMG MIT 41.07 3.11 12.71 10.96 0.16 14.26 11.95 2.41 0.61 BA08GS004 c HMG MIT 39.68 2.17 15.39 10.88 0.11 13.81 12.35 2.19 0.49 BA08GS004 r HMG MIT 40.71 2.38 14.70 10.69 0.09 14.19 12.24 2.14 0.71 BA08GS011 c HMG MIT 40.27 2.26 14.97 10.75 0.09 14.11 11.84 2.22 0.71 BA08GS011 r HMG MIT 40.27 2.26 14.97 10.75 0.09 14.11 11.84 2.22 0.71 BA08GS011 r HMG MIT 40.41 2.55 15.02 11.02 0.13 13.33 11.90 2.24 0.69 BA08GS029 r HMG MIT 40.36 2.48 14.85 10.72 </td <td></td> <td>97.52</td>														97.52
BA08GS004 c HMG MIT 39.68 2.17 15.39 10.88 0.11 13.81 12.35 2.19 0.49 BA08GS004 r HMG MIT 40.71 2.38 14.70 10.69 0.09 14.19 12.24 2.14 0.71 BA08GS011 c HMG MIT 40.27 2.26 14.97 10.75 0.09 14.11 11.84 2.22 0.71 BA08GS011 r HMG MIT 40.41 2.55 15.02 11.02 0.13 13.33 11.90 2.21 0.69 BA08GS029 r HMG MIT 40.92 2.32 14.30 10.71 0.10 14.56 12.20 2.24 0.71 BA08GS029 c HMG MIT 40.36 2.48 14.85 10.72 0.07 14.12 11.81 2.30 0.80 BA08GS029 r HMG MIT 40.23 2.33 14.00 11.01 </td <td></td> <td></td> <td></td> <td></td> <td></td> <td></td> <td></td> <td>10.96</td> <td></td> <td></td> <td></td> <td></td> <td></td> <td>97.25</td>								10.96						97.25
BA08GS011 c HMG MIT 40.27 2.26 14.97 10.75 0.09 14.11 11.84 2.22 0.71 BA08GS011 r HMG MIT 40.41 2.55 15.02 11.02 0.13 13.33 11.90 2.21 0.69 BA08GS029 r HMG MIT 40.92 2.32 14.30 10.71 0.10 14.56 12.20 2.24 0.71 BA08GS029 r HMG MIT 40.36 2.48 14.85 10.72 0.07 14.12 11.81 2.30 0.80 BA08GS029 r HMG MIT 40.23 2.33 14.00 11.01 0.16 14.13 12.17 2.22 0.71 BA08GS029 r HMG MIT 40.23 2.33 14.00 11.01 0.16 14.13 12.17 2.22 0.71 BA08GS029 r HMG MIT 40.23 2.33 14.00 11.01 0.16 14.13 12.17 2.22 0.71											12.35			97.07
BA08GS011 r HMG MIT 40.41 2.55 15.02 11.02 0.13 13.33 11.90 2.21 0.69 BA08GS029 r HMG MIT 40.92 2.32 14.30 10.71 0.10 14.56 12.20 2.24 0.71 BA08GS029 c HMG MIT 40.36 2.48 14.85 10.72 0.07 14.12 11.81 2.30 0.80 BA08GS029 r HMG MIT 40.23 2.33 14.00 11.01 0.16 14.13 12.17 2.22 0.71 BA08GS029 r HMG MIT 40.23 2.33 14.00 11.01 0.16 14.13 12.17 2.22 0.71														97.85
BA08GS029 r HMG MIT 40.92 2.32 14.30 10.71 11.56 12.20 2.24 0.71 BA08GS029 c HMG MIT 40.36 2.48 14.85 10.71 0.10 14.56 12.20 2.24 0.71 BA08GS029 c HMG MIT 40.36 2.48 14.85 10.72 0.07 14.12 11.81 2.30 0.80 BA08GS029 r HMG MIT 40.23 2.33 14.00 11.01 0.16 14.13 12.17 2.22 0.71														97.22
BA08GS029 c HMG MIT 40.36 2.48 14.85 10.72 0.07 14.12 11.81 2.30 0.80 BA08GS029 r HMG MIT 40.23 2.33 14.00 11.01 0.16 14.13 12.17 2.22 0.71 BA08GS029 r HMG MIT 40.23 2.33 14.00 11.01 0.16 14.13 12.17 2.22 0.71														97.25
BA08GS029 r HMG MIT 40.23 2.33 14.00 11.01 0.16 14.13 12.17 2.22 0.71														98.05
DA02CE020 . IDAO MET 10.72 2.22 0.71														97.51 06.06
														96.96 96.83
								10.10	0.07	14.50	11./1	2.41	0.43	90.83

Appendix 2.3 continued

Sample #	Spot	Intrusive	Lab	SiO ₂	TiO ₂	Al ₂ O ₃	FeO	MnO	MgO	CaO	Na ₂ O	K ₂ O	Total
P.LOOGGOOD	Location	Phase	Location	_	-				0		1.020	R ₂ O	
BA08GS009 BA08GS009	с	HMG Clot	Tas	39.45	2.85	12.86	13.94	0.22	13.14	11.54	2.02	0.67	96.70
BA08GS009 BA08GS009	с	HMG Clot	Tas	38.96	2.15	15.06	10.78	0.14	14.10	12.38	2.53	0.51	96.61
BA08GS009	с	HMG Clot	Tas	38.85	2.28	15.22	10.95	0.07	14.00	12.44	2.30	0.53	96.65
BA08GS009	с с	HMG Clot	Tas	39.31	2.36	14.48	11.33	0.12	14.01	12.11	2.06	0.75	96.52
BA08GS009	c	HMG Clot	Tas	39.35	2.12	15.25	10.80	0.19	14.17	12.23	2.42	0.46	96.99
BA08GS009	c	HMG Clot	Tas	38.40	2.12	14.89	11.00	0.12	13.65	11.84	2.45	0.48	94.95
BA08GS009	c	HMG Clot HMG Clot	Tas Tas	40.17	2.42	14.55	11.55	0.15	14.08	12.02	2.36	0.72	98.01
BA08GS009	c	HMG Clot	Tas	40.10	2.23	14.77	11.12	0.13	14.04	11.99	2.24	0.67	97.30
BA08GS009	c	HMG Clot	Tas	39.21 39.90	2.38 2.27	14.37	11.12	0.13	14.00	12.04	2.53	0.81	96.59
BA08GS009	c	HMG Clot	Tas	39.90		14,50	10.97	0.14	14.37	11.99	2.46	0.61	97.22
BA08GS009	c	HMG Clot	Tas	39.83	2.13 2.39	15.39	10.83	0.11	14.22	12.24	2.39	0.60	97.26
BA08GS009	c	HMG Clot	Tas	40.10		14.08	11.19	0.15	14.04	11.76	2.48	0.68	96.60
BA08GS009	c	HMG Clot	Tas	39.80	2.18 2.24	12.72	11.74	0.12	13.39	11.67	2.10	0.78	94.81
BA08GS009	c	HMG Clot	Tas	39.80	2.24	15.32 14.58	11.13	0.06	14.19	12.26	2.26	0.53	97.77
BA08GS009	c	HMG Clot	Tas	39.85	2.40	14.58	11.56 11.47	0.10	14.08	11.67	2.42	0.69	97.41
BA08GS009	c	HMG Clot	Tas	38.73	2.19	14.77	10.97	0.12	14.22	11.80	2.43	0.67	97.51
BA08GS009	c	HMG Clot	Tas	39.16	2.23	15.35	10.97	0.12	14.09	12.36	2.22	0.52	96.70
BA08GS009	c	HMG Clot	Tas	39.33	2.23	13.33	11.04	0.12 0.14	14.20	12.60	2.41	0.52	97.62
BA08GS009	c	HMG Clot	Tas	39.33	2.45	14.59	11.39	0.14	13.99	11.96	2.30	0.69	96.62
BA08GS009	c	HMG Clot	Tas	39.09	2.31	14.04	11.00	0.09	13.84	12.04	2.45	0.81	96.88
BA08GS009	c	HMG Clot	Tas	39.97	2.31	14.91	11.00	0.09	$14.16 \\ 14.08$	12.42	2.50	0.81	97.30
BA08GS010	с	HMG Clot	MIT	40.39	2.19	15.12	11.04	0.13	14.08	11.83 12.38	2.10	0.76	96.68
BA08GS010	r	HMG Clot	MIT	40.69	2.68	14.17	11.59	0.11	13.88	12.38	2.38	0.48	98.59
BA08GS010	с	HMG Clot	MIT	40.12	2.00	15.34	11.09	0.02	13.88	12.03	2.30 2.24	0.65	98.13
BA08GS010	r	HMG Clot	MIT	42.67	2.98	11.35	11.65	0.09	13.84	11.23	2.24	0.50 0.52	97.86
BA08GS010	с	HMG Clot	MIT	39.95	2.15	15.29	10.86	0.08	14.10	12.27	2.31	0.32	97.74 97.42
BA08GS010	r	HMG Clot	MIT	40.69	2.41	14.40	11.25	0.16	13.98	11.85	2.23	0.69	97.42
BA08GS010	с	HMG Clot	MIT	39.40	2.24	15.37	10.93	0.09	14.51	12.19	2.28	0.46	97.81 97.47
BA08GS010	r	HMG Clot	MIT	40.57	2.43	14.44	11.29	0.10	13.78	12.19	2.28	0.40	97.73
BA08GS010	с	HMG Clot	MIT	40.26	2,24	15.20	10.81	0.10	14.29	12.37	2.37	0.49	98.13
BA08GS010	r	HMG Clot	MIT	40.50	2.42	14.61	11.20	0.14	14.11	11.68	2.12	0.49	96.13 97.48
BA08GS047	С	HCB	МІТ	41.61	1.20	13.24	8.29	0.05	16.83	11.86	2.12	0.87	96.09
BA08GS047	r	HCB	MIT	42.25	1.65	13.43	10.31	0.10	15.34	11.99	2.01	0.92	97.99
BA08GS047	с	HCB	MIT	43,54	1.31	13.22	8.36	0.07	16.65	11.89	2.01	0.92	98.03
BA08GS047	r	HCB	MIT	42.08	1.45	13.56	10.62	0.16	15.17	11.83	2.12	0.89	97.88
BA08GS047	с	HCB	MIT	41.23	2.26	13.76	11.92	0.16	13.48	11.94	2.04	0.92	97,71
BA08GS047	r	HCB	MIT	45.31	1.53	10.63	11.49	0.28	14.70	11.63	1.40	0.62	97.59
BA08GS047	с	HCB	MIT	43.07	1.24	13.38	8.98	0.09	16.14	11.82	2.03	0.94	97.68
BA08GS047	r	HCB	MIT	43.57	1.56	12.14	10.26	0.12	15.70	11.82	1.69	0.81	97.67
BA08GS047	с	HCB	MIT	41.63	1.85	13.34	12.44	0.18	13.47	11.84	2.07	0.79	97.60
BA08GS047	r	HCB	MIT	42.07	1.75	13.08	12.42	0.18	13.54	11.64	1.99	0.76	97.43
BA08GS047	с	HCB Clot	MIT	41.86	1.61	13.25	12.63	0.27	13.32	12.03	2.14	0.64	97.76
BA08GS047	с	HCB Clot	MIT	41.82	1.58	13.87	13.17	0.20	12.98	12.11	1.76	0.56	98.05
BA08GS047	с	HCB Clot	MIT	40.32	1.74	14.48	11.44	0.10	14.10	12.34	2.07	0.70	97.30
BA08GS047	с	HCB Clot	MIT	40.86	1.55	14.15	12.22	0.17	13.45	12.19	2.21	0.65	97.44
BA08GS047	с	HCB Clot	MIT	41.08	1.62	14.34	13.66	0.24	12.38	12.13	1.88	0.64	97.96
BA08GS047	с	HCB Clot	MIT	41.82	1.73	13.67	12.94	0.24	12.70	12.01	1.73	0.70	97.54
BA08GS047	с	HCB Clot	Tas	41.68	1.55	13.27	11.53	0.22	13.54	12.29	1.17	0.58	95.83
BA08GS047	с	HCB Clot	Tas	40.44	1.66	14.56	11.71	0.15	13.36	12.14	2.23	0.65	96.90
BA08GS047	с	HCB Clot	Tas	40.69	1.52	14.91	12.78	0.20	12.72	12.06	1.84	0.76	97.49
BA08GS047	с	HCB Clot	Tas	40.62	1.50	14.51	11.55	0.15	13.81	12.35	2.32	0.71	97.52
BA08GS047	с	HCB Clot	Tas	39.87	1.41	14.48	11.70	0.16	13.43	12.31	1.92	0.73	96.01
BA08GS047	с	HCB Clot	Tas	40.55	1.49	14.34	11.18	0.20	13.57	12.17	2.11	0.58	96.20
BA08GS047	с	HCB Clot	Tas	40.22	1.65	14.87	11.50	0.15	13.26	12.25	1.97	0.84	96.72
BA08GS047 BA08GS047	с	HCB Clot	Tas	40.90	1.57	14.38	13.63	0.20	12.19	11.98	2.05	0.81	97.72
	С	HCB Clot	Tas	40.47	1.53	14.28	11.93	0.15	13.51	12.27	2.31	0.64	97.08

Appendix 2.4 – Atoms per formula unit calculated on the basis of 23 oxygens for the anhydrous formula of hornblende (Femenias et al., 2006) and total iron as FeO, in accordance with the methodology of Hammarstrom and Zen (1986). (r = phenocryst rim analyses; c = phenocryst core analysis; Al(iv) = tetrahedral aluminum)

Sample #	Spot Location	Intrusive Phase	Lab Location		Ti	Al	Fe+2	Mn	Mg	Ca	Na	K	Total	Al (iv)
BA08GS035	с	Liw-Liw	MIT	6.08	0.20		1.69	0.03	2.79	1.90	0.60	0.09	15.84	1.92
BA08GS035	r	Liw-Liw	MIT	5.99	0.19		1.57	0.03	2.79	1.95	0.63	0.11	15.87	2.0
BA08GS035	c	Liw-Liw	MIT	5.91	0.17		1.43	0.01	3.05	1.95	0.64	0.14	15.97	2.09
3A08GS035 3A08GS035	r	Liw-Liw	MIT	5.93	0.16		1.38	0.01	3.12	1.96	0.58	0.14	15.94	2.07
SAUSGSU55 SAUSGSU55	c r	Liw-Liw	MIT	5.94	0.19		1.43	0.01	3.02	1.94	0.62	0.12	15.92	2.00
BA08GS035	c	Liw-Liw Liw-Liw	MIT MIT	6.17	0.23	2.27	1.64	0.03	2.88	1.87	0.65	0.09	15.83	1.8.
BA08GS035	r	Liw-Liw Liw-Liw	MIT	6.16 5.92	0.13	2.46	1.11	0.01	3.36	1.87	0.61	0.16	15,86	1.84
3A08GS035	c	Liw-Liw	MIT	5.92	0.19 0.18	2.72	1.33	0.02	2.97	1.99	0.61	0.11	15.88	2.08
BA08GS035	r	Liw-Liw	MIT	5.89	0.18	2.76 2.82	1.40 1.51	0.02	3.00	1.88	0.59	0.13	15.88	2.08
3A08GS035	c	Liw-Liw	MIT	6.01	0.18	2.68	1.45	0.02	2.81 2.83	1.93 1.94	0.59	0.12	15.87	2.1
3A08GS035	r	Liw-Liw	MIT	5.94	0.17	2.08	1.43	0.02	2.85	1.94	0.61	0.12	15.85	1.9
BA08GS035	с	Liw-Liw	Tas	5.89	0.18	2.70	1.55	0.01	2.93	1.92	0.62 0.64	0.12 0.11	15.89 15.94	2.00
BA08GS035	r	Liw-Liw	Tas	5.84	0.16	2.83	1.44	0.02	3.03	1.94	0.61	0.11	15.94	2.1. 2.10
BA08GS035	с	Liw-Liw	Tas	5.92	0.18	2.71	1.41	0.01	3.02	1.92	0.63	0.10	15.91	2.08
3A08GS035	r	Liw-Liw	Tas	5.86	0.17	2.81	1.47	0.02	2.94	1.91	0.60	0.12	15.91	2.00
3A08GS035	r	Liw-Liw	Tas	5.84	0.16	2.80	1.43	0.02	2.96	1.99	0.64	0.13	15.99	2.16
3A08GS035	с	Liw-Liw	Tas	7.35	0.02	0.85	1.78	0.14	3.22	1.77	0.04	0.03	15.25	0.65
3A08GS035	С	Liw-Liw	Tas	5.85	0.16	2.75	1.49	0.01	2.97	1.99	0.67	0.11	16.01	2.15
A08GS035	r	Liw-Liw	Tas	5.88	0.17	2.82	1.42	0.02	2.94	1.94	0.59	0.14	15.91	2.12
A08GS035	с	Liw-Liw	Tas	6.63	0.09	1.77	1.42	0.06	3.20	1.97	0.43	0.11	15.67	1.37
A08GS035	Г	Liw-Liw	Tas	5.86	0.17	2.80	1.40	0.01	3.01	1.91	0.68	0.16	16.00	2.14
A08GS035	г	Liw-Liw	Tas	5.95	0.16	2.63	1.33	0.02	3.17	1.90	0.61	0.19	15.97	2.0
A08GS035	c	Liw-Liw	Tas	5.78	0.18	2.96	1.56	0.01	2.71	1.97	0.61	0.14	15.93	2.22
A08GS035	r	Liw-Liw	Tas	5.77	0.19	2.92	1.62	0.02	2.76	1.97	0.56	0.12	15.93	2.2
A08GS035	с	Liw-Liw	Tas	6.03	0.14	2.59	1.27	0.01	3.18	1.92	0,62	0.16	15.92	1.97
A08GS035	r	Liw-Liw	Tas	6.06	0.16	2.55	1.64	0.04	2.82	1.92	0.54	0.09	15.82	1.94
A08GS035	с	Liw-Liw	Tas	5.96	0.15	2.67	1.35	0.02	3.10	1.91	0.63	0.16	15.96	2.04
A08GS035	r	Liw-Liw	Tas	5.91	0.15	2.66	1.32	0.01	3.23	1.90	0.66	0.19	16.03	2.09
A08GS035	с	Liw-Liw	Tas	6.03	0.13	2.60	1.30	0.01	3.22	1.90	0.57	0.14	15.90	1.97
A08GS035	r	Liw-Liw	Tas	5.96	0.15	2.66	1.38	0.01	3.11	1.89	0.59	0.16	15.93	2.04
A08GS035	r	Liw-Liw	Tas	5.93	0.16	2.71	1.34	0.02	3.12	1.93	0.56	0.15	15.92	2.07
A08GS035	c	Liw-Liw	Tas	5.91	0.16	2.76	1.38	0.02	3.05	1.93	0.60	0.13	15.92	2.09
A08GS035	r	Liw-Liw	Tas	5.95	0.16	2.64	1.37	0.01	3.13	1.93	0.63	0.15	15.96	2.05
A08GS056	с	Liw-Liw	MIT	6.08	0.17	2.53	1.34	0.02	3.09	1.93	0.56	0.09	15.81	1.92
A08GS056 A08GS056	r	Liw-Liw	MIT	7.29	0.13	0.87	1.36	0.05	3.61	1.69	0,30	0.05	15.33	0.71
A08GS056	c	Liw-Liw	MIT	5.97	0.15	2.69	1.29	0.01	3.14	1.93	0.61	0.10	15.89	2.03
A08GS050	r	Liw-Liw	MIT	6.65	0.18	1.63	1.39	0.05	3.42	1.72	0.56	0.07	15.68	1.35
A08GS056	c r	Liw-Liw	MIT	5.95	0.17	2.69	1.41	0.01	3.03	1.92	0.62	0.12	15.91	2.05
A08GS056	c	Liw-Liw Liw-Liw	MIT	6.07	0.16	2.53	1.34	0.01	3.12	1.93	0.56	0.13	15.86	1.93
A08GS056	r	Liw-Liw	MIT MIT	6.07	0.17	2.60	1.34	0.01	3.11	1.86	0.52	0.09	15.77	1.93
A08GS056	c	Liw-Liw	MIT	6.06	0.17	2.60	1.30	0.01	3.07	1.93	0.58	0.10	15.82	1.94
A08GS056	r	Liw-Liw	MIT	6.10	0.14	2.53	1.08	0.01	3.41	1.87	0.58	0.13	15.85	1.90
A08GS056	c	Liw-Liw	MIT	6.11	0.17	2.46	1.32	0.02	3.24	1.87	0.56	0.08	15.82	1.89
A08GS056	r	Liw-Liw	MIT	6.08 6.27	0.14	2.51	1.08	0.01	3.43	1.90	0.64	0.14	15.92	1.92
A08GS056	r	Liw-Liw	MIT	6.49	0.12 0.26	2.30	1.37	0.02	3.22	1.87	0.54	0.08	15.77	1.73
A08GS056	c	Liw-Liw	MIT	6.09	0.20	1.80 2.56	1.31 1.06	0.04 0.01	3.37	1.75	0.60	0.07	15.69	1.51
A08GS056	r	Liw-Liw	MIT	6.43	0.10	2.30	1.00	0.01	3.36 3.53	1.89 1.80	0.60	0.12	15.84	1.91
A08GS056	c	Liw-Liw	Tas	6.04	0.15	2.14	1.04	0.02	3.33 3.49	1.80	0.44 0.63	0.10	15.67	1.57
A08GS056	r	Liw-Liw	Tas	5.87	0.15	2.94	1.39	0.01	3.00	1.89	0.65	0.13	15.92	1.96
A08GS056	с	Liw-Liw	Tas	6.01	0.13	2.60	1.14	0.01	3.38	1.97	0.66	0.11 0.14	15.95 15.95	2.13 1.99
A08GS056	r	Liw-Liw	Tas	6.11	0.13	2.49	1.23	0.02	3.32	1.87	0.00	0.14	15.93	1.99
408GS056	с	Liw-Liw	Tas	6.03	0.14	2.66	1.27	0.02	3.13	1.89	0.55	0.09	15.85	1.69
408GS056	r	Liw-Liw	Tas	6.02	0.14	2.53	1.16	0.02	3.34	1.96	0.60	0.10	15.87	1.97
A08GS056	r	Liw-Liw	Tas	5.91	0.16	2.72	1.55	0.02	2.92	1.90	0.58	0.11	15.91	2.09
\08GS056	с	Liw-Liw	Tas	6.04	0.13	2.54	1.04	0.00	3.52	1.87	0.72	0.14	15.99	1.96
108GS056	r	Liw-Liw	Tas	6.02	0.13	2.56	1.04	0.01	3.51	1.91	0.65	0.15	15.97	1.90
\08GS056	с	Liw-Liw	Tas	5.92	0.17	2.76	1.71	0.02	2.66	1.98	0.54	0.10	15.85	2.08
A08GS056	r	Liw-Liw	Tas	5.88	0.17	2.81	1.37	0.01	3.04	1.94	0.54	0.10	15.87	2.12
408GS056	r	Liw-Liw	Tas	6.06	0.15	2.52	1.01	0.01	3.49	1.89	0.63	0.12	15.91	1.94
408GS057	с	Liw-Liw	Tas	5.81	0.19	2.90	1.74	0.03	2.58	1.94	0.60	0.13	15.91	2.19
A08GS057	r	Liw-Liw	Tas	6.07	0.13	2.49	1.33	0.00	3.29	1.94	0.60	0.09	15.90	1.93
408GS057	с	Liw-Liw	Tas	5.88	0.18	2.77	1.76	0.02	2.65	1.92	0.62	0.10	15.90	2.12
A08GS057	r	Liw-Liw	Tas	5.93	0.16	2.66	1.38	0.01	3.14	1.95	0.60	0.10	15.94	2.07
408GS057	с	Liw-Liw	Tas	5.97	0.15	2.66	1.13	0.01	3.30	1.90	0.68	0.17	15.97	2.07
												0.17	13.21	
\08GS057 \08GS057	r	Liw-Liw	Tas	5.93	0.19	2.58	1.33	10.0	3.26	1.94	0.58	0.09	15.92	2.07

Appendix 2.4 continued

ample #	Spot Location	Intrusive Phase	Lab Location	Si	Ti	Al	Fe+2	Mn	Mg	Ca	Na	К	Total	Al (iv)
A08GS057	r	Liw-Liw	Tas	6.06	0.14	2.52	1.09	0.00	3.43	1.93	0.58	0.12	15.88	1.94
A08GS057	c	Liw-Liw	Tas	6.05	0.14	2.56	1.07	0.01	3.45	1.87	0.63	0.13	15.92	
A08GS057	c	Liw-Liw	Tas	6.03	0.13	2.59	1.08	0.01	3.48	1.89	0.58	0.13	15.91	1.97
A08GS057	r	Liw-Liw	Tas	6.08	0.13	2.53	1.05	0.01	3.45	1.87	0.70	0.12	15.94	
A08GS002	с	PHD	MIT	6.71	0.13	1.75	1.87	0.05	2.76	1.77	0.43	0.08	15.55	1.29
A08GS002	r	PHD	MIT	6.82	0.15	1.51	1.71	0.06	3.02	1.78	0.39	0.09	15.52	1.18
A08GS002	с	PHD	MIT	6.72	0.17	1.61	1.87	0.05	2.89	1.74	0.42	0.10	15.57	1.28
A08GS002	r	PHD	MIT	6.65	0.15	1.74	2.00	0.05	2.69	1.80	0.38	0.12	15.58	1.20
A08GS002	с	PHD	MIT	7.48	0.06	0.71	1.30	0.03	3.56	1.87	0.15	0.04	15.20	0.52
A08GS002	r	PHD	MIT	7.29	0.08	0.93	1.46	0.05	3.43	1.80	0.13	0.04		
A08GS002	с	PHD	MIT	7.35	0.13	1.41	1.59	0.05	2.54	1.56	0.22		15.30	0.71
A08GS002	r	PHD	MIT	6.86	0.11	1.45	1.68	0.05	3.13	1.50		0.07	15.01	0.65
A08GS002	с	PHD	MIT	6.82	0.11	1.62	1.77				0.37	0.06	15.52	1.14
A08GS002	r	PHD	MIT	7.00	0.10	1.36		0.06	2.84	1.81	0.40	0.07	15.50	1.18
A08GS002	c	PHD	MIT	6.91	0.10		1.62	0.06	3.17	1.71	0.35	0.05	15.42	1.00
A08GS002	r	PHD	MIT			1.38	1.70	0.06	3.10	1.78	0.34	0.07	15.47	1.09
A08GS005	c	PHD		6.93	0.12	1.42	1.66	0.06	3.07	1.76	0.39	0.06	15.47	1.07
A08GS005			MIT	6.46	0.18	2.07	1.95	0.05	2.58	1.76	0.43	0.12	15.60	1.54
	r	PHD	MIT	6.71	0.14	1.72	1.97	0.06	2.67	1.80	0.31	0.13	15.50	1.29
A08GS005	с	PHD	MIT	7.37	0.06	0.93	1.36	0.04	3.34	1.90	0.14	0.05	15.20	0.63
A08GS005	r	PHD	MIT	6.60	0.18	1.80	1.96	0.06	2.70	1.76	0.40	0.12	15.57	1.40
A08GS005	с	PHD	MIT	6.65	0.13	1.74	1.89	0.06	2.86	1.75	0.43	0.09	15.61	1.35
A08GS005	г	PHD	MIT	6.11	0.26	2.43	1.94	0.04	2.43	1.91	0.50	0.11	15.72	1.89
A08GS005	с	PHD	MIT	6.62	0.18	1.81	1.79	0.05	2.82	1.80	0.36	0.10	15.53	1.38
A08GS005	r	PHD	MIT	6.13	0.23	2.40	1.89	0.05	2.47	1.98	0.47	0.12	15.74	1.87
A08GS005	с	PHD	MIT	6.60	0.15	1.90	1.91	0.05	2.68	1.78	0.38	0.12	15.55	1.40
A08GS005	r	PHD	MIT	6.60	0.15	1.88	2.02	0.05	2.58	1.77	0.39	0.13	15.56	1.40
A08GS005	с	PHD	MIT	6.54	0.14	1.95	1.93	0.05	2.65	1.79	0.45	0.11	15.62	
A08GS005	r	PHD	MIT	6.26	0.24	2.25	1.91	0.05	2.56	1.82	0.43	0.11		1.46
A08GS005	с	PHD	MIT	6.57	0.14	1.92	1.80	0.05	2.80	1.82			15.65	1.74
A08GS005	r	PHD	MIT	6.59	0.15	1.87	1.97	0.06	2.60		0.44	0.11	15.60	1.43
A08GS005	c	PHD	MIT	6.54	0.15	1.98				1.79	0.36	0.12	15.56	1.41
A08GS005	r	PHD	MIT	6.17			1.90	0.05	2.62	1.80	0.44	0.12	15.60	1.46
A08GS005	c	PHD			0.25	2.27	2.08	0.03	2.43	1.90	0.52	0.11	15.76	1.83
408GS005			MIT	6.56	0.19	1.89	1.95	0.05	2.62	1.79	0.38	0.14	15.57	1.44
	r	PHD	MIT	6.30	0.22	2.10	1.28	0.01	3.37	1.80	0.64	0.10	15.81	1.70
408GS005	с	PHD	MIT	6.55	0.14	1.96	1.91	0.06	2.65	1.78	0.44	0.11	15.60	1.45
08GS005	r	PHD	MIT	6.14	0.23	2.40	1.29	0.01	3.12	1.87	0.60	0.11	15,79	1.86
408GS006	с	PHD	MIT	6.47	0.17	2.03	1.85	0.05	2.69	1.79	0.47	0.12	15.64	1.53
A08GS006	r	PHD	MIT	6.66	0.17	1.70	1.84	0.05	2.81	1.81	0.44	0.10	15.58	1.34
408GS006	с	PHD	MIT	6.65	0.15	1.74	1.89	0.05	2.77	1.79	0.46	0.11	15.62	1.35
408GS006	r	PHD	MIT	6.67	0.15	1.80	1.86	0.06	2.73	1.76	0.44	0.11	15.57	1.33
108GS006	с	PHD	MIT	6.52	0.21	1,85	1.93	0.06	2.69	1.79	0.50	0.12	15.66	
A08GS006	r	PHD	MIT	6.49	0.21	1.95	2.00	0.04	2.54	1.82	0.45			1.48
A08GS006	с	PHD	MIT	6.58	0.15	1.98	1.80	0.05	2.70	1.74		0.10	15.60	1.51
08GS006	r	PHD	MIT	6.67	0.15	1.72	1.83				0.47	0.10	15.57	1.42
108GS006	c	PHD	MIT	6.54	0.16	1.90		0.05	2.82	1.79	0.46	0.11	15.60	1.33
408GS006	r	PHD	MIT	6.67			1.93	0.05	2.69	1.80	0.43	0.11	15.62	1.46
108GS006	c	PHD	MIT		0.16	1.69	1.84	0.05	2.84	1.79	0.45	0.10	15.60	1.33
108GS006	r	PHD PHD		6.31	0.26	2.10	1.81	0.05	2.70	1.83	0.53	0.14	15.72	1.69
108GS006			MIT	6.66	0.17	1.67	1.83	0.05	2.92	1.78	0.42	0.10	15.59	1.34
108GS006	c	PHD	MIT	6.55	0.15	1.93	1.91	0.05	2.69	1.77	0.47	0.11	15.62	1.45
	r	PHD	MIT	7.06	0.11	1.31	1.63	0.05	3.14	1.65	0.37	0.05	15.39	0.94
108GS006	с	PHD	MIT	6.54	0.15	1.93	1.96	0.05	2.65	1.79	0.42	0.12	15.61	1.46
08GS006	r	PHD	MIT	6.55	0.17	1.92	2.01	0.05	2.57	1.74	0.53	0.12	15.65	1.45
08GS006	с	PHD	MIT	6.69	0.14	1.76	1.86	0.04	2.77	1.77	0.43	0.09	15.55	1.31
08GS006	r	PHD	MIT	6.83	0.14	1.53	1.83	0.04	2.90	1.77	0.39	0.08	15.51	1.17
08GS006	с	PHD	MIT	6.62	0.14	1.82	1.88	0.05	2.78	1.77	0.46	0.10	15.61	1.38
.08GS006	r	PHD	MIT	6.73	0.15	1.68	1.80	0.05	2.81	1.77	0.40	0.10	15.56	
08GS030	с	PHD	MIT	6.80	0.12	1.68	1.72	0.05	2.97	1.70				1.27
.08GS030	r	PHD	MIT	7.23	0.12	1.03	1.51	0.05			0.31	0.08	15.44	1.20
08GS030	c	PHD	MIT	6.62	0.13	1.87			3.21	1.84	0.15	0.10	15.25	0.77
.08GS030	r	PHD	MIT				1.76	0.05	2.80	1.77	0.37	0.10	15.50	1.38
08GS030	c			6.56	0.15	1.89	1.91	0.04	2.77	1.75	0.46	0.10	15.62	1.44
108GS030		PHD	MIT	6.59	0.15	1.96	1.85	0.06	2.76	1.70	0.34	0.10	15.50	1.41
	r	PHD	MIT	7.22	0.08	1.02	1.67	0.07	3.20	1.86	0.12	0.07	15.29	0.78
08GS030	с	PHD	MIT	6.62	0.13	1.93	1.77	0.04	2.81	1.74	0.38	0.09	15.51	1.38
08GS030	r	PHD	MIT	7.19	0.10	1.09	1.55	0.07	3.25	1.81	0.14	0.06	15.26	0.81
08GS030	r	PHD	MIT	6.46	0.16	2.03	1.98	0.06	2.66	1.78	0.35	0.12	15.60	1.54
.08GS030	r	PHD	MIT	7.21	0.08	1.02	1.58	0.06	3.29	1.87	0.10	0.07	15.28	0.79
08GS030	r	PHD	MIT	6.45	0.15	2.09	1.97	0.05	2.61	1.75	0.42	0.12	15.62	1.55

Appendix 2.4 continued

Sample #	Spot Location	Intrusive Phase	Lab Location	Si	Ti	Al	Fe+2	Mn	Mg	Ca	Na	К	Total	Al (iv)
3A08GS030	r	PHD	MIT	6.65	0.14	1.86	1.85	0.06	2.72	1.76	0.38	0.09	15.51	1.35
3A08GS030	с	PHD	MIT	6.45	0.16	2.14	1.88	0.05	2.68	1.71	0.41	0.10	15.58	1.55
BA08GS030	r	PHD	MIT	6.66	0.13	1.86	1.80	0.05	2.81	1.74	0.39	0.09	15.52	1.34
BA08GS030	с	PHD	Tas	6.62	0.13	1.85	1.80	0.05	2.90	1.76	0.35	0.09	15.55	1.38
A08GS030	r	PHD	Tas	7.03	0.10	1.23	1.71	0.07	3.13	1.86	0.15	0.08	15.37	0.97
A08GS030	с	PHD	Tas	6.55	0.13	2.00	1.83	0.06	2.84	1.65	0.31	0.19	15.56	1.45
A08GS030	г	PHD	Tas	6.46	0.14	2.04	1.96	0.06	2.69	1.77	0.38	0.12	15.63	1.54
A08GS030	с	PHD	Tas	6.51	0.15	2.07	1.75	0.05	2.81	1.77	0.28	0.10	15.50	1.49
A08GS030	r	PHD	Tas	7.23	0.07	0.98	1.61	0.07	3.28	1.86	0.15	0.06	15.31	0.77
A08GS030	с	PHD	Tas	6.42	0.15	2.13	2.00	0.05	2.59	1.78	0.38	0.14	15.63	1.58
A08GS030	r	PHD	Tas	6.47	0.14	2.04	1.98	0.06	2,67	1.78	0.35	0.12	15.60	1.53
A08GS033A	r	PHD	Tas	6.90	0.12	1.38	1.64	0.08	3.16	1.76	0.43	0.07	15.53	1.10
A08GS033A	с	PHD	Tas	6.74	0.15	1.64	1.74	0.06	2.87	1.83	0,39	0.10	15.53	1.26
A08GS033A	r	PHD	Tas	6.74	0.13	1.62	1.76	0.07	2.98	1.77	0.41	0.08	15.56	1.26
A08GS033A	с	PHD	Tas	6.60	0.15	1.75	1.85	0.06	2.96	1.75	0.44	0.10	15.65	1.40
A08GS033A	с	PHD	Tas	6.47	0.18	1.91	1.95	0.07	2.70	1.82	0.50	0.12	15.71	1.53
A08GS033A	r	PHD	Tas	6.81	0.10	1.62	1.87	0.07	2.86	1.76	0.31	0.08	15.48	1.19
A08GS033A A08GS033A	r	PHD	Tas	6.93	0.10	1.39	1.72	0.07	3.10	1.76	0.34	0.06	15.47	1.07
108GS033A	c r	PHD	Tas	6.71	0.15	1.68	1.82	0.06	2.84	1.82	0.36	0.10	15.53	1.29
108GS033A	r	PHD	Tas	6.89	0.11	1.40	1.74	0.07	3.07	1.79	0.35	0.07	15.50	1.11
108GS033B	c r	PHD	Tas	6.56	0.15	1.79	1.94	0.06	2.79	1.82	0.44	0.10	15.66	1.44
408GS033B	r	PHD	Tas	6.87	0.11	1.43	1.73	0.07	3.13	1.74	0.39	0.06	15.53	1.13
408GS033B	c r	PHD	Tas	6.74	0.14	1.57	1.79	0.06	3.00	1.80	0.37	0.07	15.55	1.26
108GS033B	r c	PHD PHD	Tas	6.71	0.18	1.64	1.75	0.06	2.93	1.77	0.40	0.10	15.54	1.29
108GS033B			Tas	5,99	0.17	2.66	1.43	0.02	2.94	1.94	0.63	0.09	15.87	2.01
108GS033B	r	PHD	Tas	6.69	0.12	1.66	1.82	0.07	3.00	1.79	0.38	0.08	15.59	1.31
08GS033B	c r	PHD	Tas	6.67	0.13	1.73	1.80	0.07	2.98	1.73	0.37	0.08	15.56	1.33
.08GS033B		PHD	Tas	6.72	0.12	1.67	1.82	0.07	2.92	1.77	0.39	0.07	15.55	1.28
08GS033B	c	PHD	Tas	6.02	0.18	2.66	1.47	0.02	2.88	1.91	0.61	0.09	15.82	1.98
08GS033B	r	PHD	Tas	6.78	0.11	1.58	1.79	0.07	3.01	1.74	0.39	0.06	15.55	1.22
.08GS033B	с	PHD	Tas	6.75	0.14	1.60	1.78	0.06	2.96	1.81	0.34	0.07	15.52	1.25
.08GS033B	r	PHD	Tas	6.79	0.12	1.53	1.76	0.07	3.05	1.78	0.37	0.09	15.56	1.21
.08GS033B	c	PHD PHD	Tas	6.46	0.20	1.99	1.86	0.05	2.71	1.80	0.45	0.13	15.64	1.54
08GS040	r		Tas	6.68	0.18	1.63	1.83	0.06	2.91	1.81	0.37	0.11	15.56	1.32
08GS040	С	PHD	MIT	6.64	0.13	1.79	1.92	0.05	2.74	1.78	0.44	0.10	15.60	1.36
08GS040	r	PHD	MIT	6.57	0.19	1.79	1.92	0.05	2.74	1.81	0.45	0.12	15.63	1.43
.08GS040	с	PHD	MIT	6.64	0.14	1.80	1.83	0.06	2.83	1.76	0.44	0.09	15.59	1.36
08GS040	r	PHD	MIT	6.68	0.14	1.73	1.84	0.05	2.85	1.76	0.43	0.10	15.58	1.32
08GS040	c	PHD	MIT	6.68	0.14	1.74	1.86	0.05	2.79	1.78	0.44	0.10	15.58	1.32
08GS040	r	PHD	MIT	6.60	0.16	1.80	1.86	0.05	2.80	1.78	0.44	0.11	15.61	1.40
08GS040	c	PHD	MIT	6.51	0.14	1.96	1.90	0.05	2.71	1.80	0.47	0.12	15.65	1.49
08GS040	r	PHD	MIT	6.57	0.17	1.79	1.89	0.06	2.84	1.80	0.41	0.11	15.63	1.43
08GS040	c r	PHD PHD	MIT	6.55	0.16	1.89	1.90	0.05	2.75	1.76	0.47	0.10	15.63	1.45
08GS040	r		MIT	6.69	0.18	1.67	1.74	0.05	2.88	1.82	0.43	0.10	15.56	1.31
08GS040	c r	PHD	MIT	6.51	0.14	1.95	2.01	0.06	2.66	1.77	0.46	0.12	15.66	1.49
08GS040	r c	PHD	MIT	6.76	0.15	1.59	1.75	0.05	2.97	1.78	0.44	0.09	15.57	1.24
08GS040		PHD PHD	MIT	6.58	0.18	1.78	1,91	0.06	2.79	1.78	0.44	0.12	15.63	1.42
08GS040	r		MIT	6.54	0.18	1.84	1.90	0.06	2.78	1.79	0.44	0.12	15.64	1.46
08GS004	c r	HMG HMG	MIT	6.08	0.29	2.35	1.39	0.01	3.16	1.82	0.65	0.09	15.83	1.92
08GS004			MIT	5.95	0.26	2.56	1.33	0.01	3.09	1.92	0.64	0.14	15.90	2.05
08GS004	c r	HMG HMG	MIT	6.00	0.28	2.44	1.40	0.01	3.12	1.87	0.64	0.11	15.87	2.00
08GS004	c	HMG	MIT	5.98	0.29	2.44	1.41	0.02	3.09	1.88	0.67	0.12	15.91	2.02
08GS004	с г		MIT	6.02	0.25	2.47	1.30	0.02	3.13	1.91	0.68	0.08	15.87	1.98
08GS004	i C	HMG HMG	MIT	6.23	0.40	2.02	1.29	0.04	3.18	1.81	0.70	0.11	15.77	1.77
08GS004	-	HMG	MIT	5.93	0.26	2.58	1.34	0.01	3.10	1.93	0.60	0.13	15.89	2.07
98GS004	r	HMG	MIT	5.93	0.27	2.52	1.35	0.02	3.16	1.91	0.68	0.12	15.95	2.07
8GS004)8GS004	c r	HMG	MIT	5.94	0.26	2.53	1.31	0.01	3.18	1.92	0.63	0.13	15.92	2.06
8GS004 8GS004	r	HMG	MIT	6.08	0.35	2.22	1.36	0.02	3.15	1.90	0.69	0.11	15.87	1.92
08GS004 08GS004	C r	HMG	MIT	5.88	0.24	2.69	1.35	0.01	3.05	1.96	0.63	0.09	15.90	2.12
	r	HMG	MIT	5.97	0.26	2.54	1.31	0.01	3.10	1.92	0.61	0.13	15.87	2.03
.08GS011	с	HMG	MIT	5.94	0.25	2.60	1.33	0.01	3.11	1.87	0.64	0.13	15.89	2.06
.08GS011	r	HMG	MIT	5.97	0.28	2.61	1.36	0.02	2.93	1.88	0.63	0.13	15.82	2.03
08GS029	r	HMG	MIT	5.99	0.26	2.47	1.31	0.01	3.18	1.91	0.64	0.13	15.90	2.01
08GS029	c	HMG	MIT	5.94	0.27	2.58	1.32	0.01	3.10	1.86	0.66	0.15	15.90	2.06
108GS029	r	HMG	MIT	5.98	0.26	2.45	1.37	0.02	3.13	1.94	0.64	0.13	15.92	2.02
.08GS029	с	HMG	MIT	6.01	0.27	2.49	1.25	0.01	3.19	1.85	0.71	0.09	15.87	1.99
					0.22	0.00	1 77	0.00	2.06	1.07	0.50	0.10	1000	
08GS009 08GS009	c c	HMG Clot HMG Clot	Tas Tas	5.96 5.82	0.32 0.24	2.29 2.65	1.76 1.35	0.03 0.02	2.96 3.14	1.87	0.59	0.13	15.93	2.04

Appendix 2.4 continued

Sample #	Spot Location	Intrusive Phase	Lab Location	Si	Tì	Al	Fe+2	Mn	Mg	Ca	Na	К	Total	Al (iv)
BA08GS009	с	HMG Clot	Tas	5.80	0.26	2.68	1.37	0.01	3.12	1.99	0.67	0.10	15.99	2.20
BA08GS009	с	HMG Clot	Tas	5.88	0.27	2.55	1.42	0.02	3.13	1.94	0.60		15.94	
BA08GS009	с	HMG Clot	Tas	5.84	0.24	2.67	1.34	0.02	3.14	1.95	0.70	0.09	15.98	
BA08GS009	с	HMG Clot	Tas	5.84	0.24	2.67	1.40	0.02	3.09	1.93	0.72	0.09	15.99	2.16
BA08GS009	с	HMG Clot	Tas	5.92		2.53	1.42	0.02	3.09	1.90	0.67	0.14	15.95	2.08
BA08GS009	с	HMG Clot	Tas	5.93		2.58	1.38	0.02	3.10	1.90	0.64	0.13	15.92	2.07
BA08GS009	с	HMG Clot	Tas	5.87	0.27	2.54	1.39	0.02	3.13	1.93	0.73	0.15	16.03	2.13
BA08GS009	с	HMG Clot	Tas	5.91	0.25	2.53	1.36	0.02	3.18	1.90	0.71	0.12	15.98	2.09
BA08GS009 BA08GS009	c	HMG Clot	Tas	5.83	0.24	2.69	1.34	0.01	3.14	1.94	0.69	0.11	15.99	2.17
BA08GS009	с с	HMG Clot	Tas	5.95	0.27	2.48	1.40	0.02	3.13	1.88	0.72	0.13	15.97	2.05
3A08GS009		HMG Clot	Tas	6.11	0.25	2.28	1.50	0.02	3.04	1.91	0.62	0.15	15.88	1.89
BA08GS009	c	HMG Clot	Tas	5.86	0.25	2.66	1.37	0.01	3.11	1.93	0.64	0.10	15.93	2.14
3A08GS009	c	HMG Clot	Tas	5.90	0.27	2.55	1.43	0.01	3.11	1.85	0.70	0.13	15.96	2.10
3A08GS009	c	HMG Clot	Tas	5.90	0.24	2.58	1.42	0.01	3.14	1.87	0.70	0.13	15.98	2.10
3A08GS009	c c	HMG Clot	Tas	5.78	0.25	2.72	1.37	0.01	3.13	1.98	0.64	0.10	15.98	2.22
3A08GS009	c	HMG Clot HMG Clot	Tas Tas	5.79	0.25	2.68	1.37	0.01	3.13	2.00	0.69	0.10	16.01	2.21
3A08GS009	c	HMG Clot	Tas	5.88	0.28	2.54	1.43	0.02	3.12	1.92	0.67	0.13	15.97	2.12
BA08GS009	c	HMG Clot	Tas	5.87	0.26	2.58	1.40	0.02	3.08	1.93	0.71	0.15	16.01	2.13
3A08GS009	c			5.81	0.26	2.61	1.37	0.01	3.14	1.98	0.72	0.15	16.06	2.19
BA08GS010	c	HMG Clot HMG Clot	Tas MIT	5.96	0.27	2.49	1.41	0.02	3.13	1.89	0.61	0.14	15.91	2.04
BA08GS010	r	HMG Clot	MIT	5.89	0.24	2.60	1.35	0.01	3.15	1.94	0.67	0.09	15.95	2.11
BA08GS010	c	HMG Clot	MIT	5.98	0.30	2.45	1.42	0.01	3.04	1.90	0.66	0.12	15.89	2.02
BA08GS010	r	HMG Clot	MIT	5.90	0.24	2.66	1.36	0.01	3.03	1.96	0.64	0.09	15.90	2.10
A08GS010	c	HMG Clot	MIT	6.28 5.89	0.33	1.97	1.43	0.04	3.19	1.77	0.72	0.10	15.82	1.72
A08GS010	r	HMG Clot	MIT	5.89	0.24	2.66	1.34	0.01	3.10	1.94	0.64	0.09	15.91	2.11
A08GS010	c	HMG Clot	MIT	5.99 5.82	0.27	2.50	1.38	0.02	3.07	1.87	0.68	0.13	15.90	2.01
A08GS010	r	HMG Clot	MIT		0.25	2.67	1.35	0.01	3.19	1.93	0.65	0.09	15.97	2.18
BA08GS010	c	HMG Clot	MIT	5.98 5.90	0.27	2.51	1.39	0.01	3.03	1.92	0.63	0.13	15.88	2.02
3A08GS010	r	HMG Clot	MIT	5.90	0.25 0.27	2.62 2.54	1.32	0.01	3.12	1.94	0.67	0.09	15.93	2.10
3A08GS047	c	HCB	MIT	6.14	0.27		1.38	0.02	3.10	1.84	0.61	0.13	15.86	2.03
3A08GS047	r	нсв	MIT	6.16	0.13	2.30 2.31	1.02	0.01	3.70	1.88	0.61	0.16	15.96	1.86
3A08GS047	c	НСВ	MIT	6.27	0.18	2.31	1.26 1.01	0.01 0.01	3.34	1.87	0.57	0.17	15.87	1.84
3A08GS047	r	НСВ	MIT	6.16	0.14	2.24			3.58	1.84	0.58	0.17	15.84	1.73
A08GS047	c	НСВ	MIT	6.09	0.16	2.34	1.30	0.02	3.31	1.85	0.60	0.17	15.90	1.84
A08GS047	r	НСВ	MIT	6.61	0.23	1.83	1.47	0.02	2.97	1.89	0.59	0.17	15.84	1.91
A08GS047	c	HCB	MIT	6.25	0.17	2.29	1.40 1.09	0.03	3.20	1.82	0.40	0.11	15.57	1.39
3A08GS047	r	HCB	MIT	6.35	0.13	2.08	1.09	0.01 0.01	3.49	1.84	0.57	0.17	15.84	1.75
3A08GS047	c	HCB	MIT	6.16	0.21	2.33	1,54	0.01	3.41 2.97	1.85 1.88	0.48	0.15	15.75	1.65
A08GS047	r	нсв	MIT	6.22	0.19	2.33	1.54	0.02	2.97	1.88	0.59 0.57	0.15	15.84	1.84
A08GS047	c	HCB Clot	MIT	6.19	0.19	2.28	1.54	0.02	2.99	1.84		0.14	15.80	1.78
A08GS047	c	HCB Clot	MIT	6.16	0.18	2.31	1.50	0.03	2.94	1.91	0.61	0.12	15.85	1.81
A08GS047	c	HCB Clot	MIT	5.98	0.19	2.53	1.02	0.03	3.11	1.91	0.50	0.10	15.76	1.84
A08GS047	с	HCB Clot	MIT	6.06	0.17	2.47	1.52	0.01	2.97	1.90	0.60	0.13	15.93	2.02
A08GS047	c	HCB Clot	MIT	6.09	0.18	2.47	1.52	0.02	2.97	1.94	0.63 0.54	0.12	15.91	1.94
A08GS047	c	HCB Clot	MIT	6.19	0.19	2.30	1.60	0.03	2.75	1.95	0.54	0.12 0.13	15.81	1.91
A08GS047	c	HCB Clot	Tas	6.23	0.19	2.39	1.00	0.03	3.02	1.91	0.50	0.13	15.74	1.81
A08GS047	c	HCB Clot	Tas	6.02	0.19	2.55	1.44	0.03	2.96	1.97	0.54	0.11	15.65 15.90	1.77
A08GS047	c	HCB Clot	Tas	6.04	0.17	2.61	1.59	0.02	2.90	1.94	0.64	0.12		1.98
A08GS047	c	HCB Clot	Tas	6.01	0.17	2.53	1.39	0.03	3.05	1.92			15.83	1.96
A08GS047	c	HCB Clot	Tas	6.00	0.16	2.55	1.43	0.02	3.03	1.96	0.66 0.56	0.13	15.96	1.99
A08GS047	c	HCB Clot	Tas	6.06	0.10	2.57	1.47	0.02	3.01	1.98		0.14	15.91	2.00
A08GS047	c	HCB Clot	Tas	6.00	0.17	2.55	1.40	0.03	5.02 2.95	1.95	0.61 0.57	0.11	15.87	1.94
A08GS047	c	HCB Clot	Tas	6.08	0.19	2.51	1.43	0.02	2.95	1.96		0.16	15.88	2.00
A08GS047	c	HCB Clot	Tas	6.02	0.18	2.52	1.49	0.03	3.00	1.91	0.59 0.67	0.15	15.86	1.92

Appendix 2.5 – Major element oxide composition for rim and core spot analyses of plagioclase of the Black Mountain Southeast Intrusive Suite. (r = phenocryst rim analyses; c = phenocryst core analysis; all values in wt%)

BAUMERSLOP C PE-BAIP Tax 53.40 0.00 22.38 0.06 0.01 0.12 0.17 0.11 0.12 0.17 0.03 98 BAUMERSD20 C PE-BMIP Tax 57.277 0.01 22.46 0.13 0.01 0.03 1.23 0.47 0.03 0.264 0.14 0.01 1.03 0.23 0.01 0.03 1.03 0.01 0.03 0.00 0.03	Sample #	Spot Location	Intrusive Phase	Lab Location	SiO ₂	TiO ₂	Al ₂ O ₃	FeO	MnO	MgO	CaO	Na ₂ O	K ₂ O	Total
BARDEGSOR c p=BANP Tax 55.40 0.00 28.38 0.06 0.00 0.11 92.2 4.74 0.35 92 BARDEGSORE c p=BANP Tax 57.07 0.00 25.44 0.15 0.01 0.02 4.75 0.25 0.05 0.01 0.01 1.03 4.75 0.25 0.05 0.01 0.01 8.20 0.05 0.05 0.01 0.01 8.20 0.05 0.05 0.05 0.02 0.01 0.01 1.00 1.00 0.75 0.00 7.75 0.00 0.75 0.00 0.75 0.00 0.75 0.00 0.75 0.00 0.75 0.00 0.75 0.00 0.75 0.00 0.75 0.00 0.75 0.00 0.75 0.00 0.75 0.00 0.75 0.00 0.00 0.75 0.00 0.75 0.00 0.00 0.00 0.00 0.00 0.00 0.00 0.00 0.00 0.00		с	pre-BMP	Tas	51.52	0.03	30.22	0.03	0.05	0.00	12.59	4 36	0.25	99.06
RAMEGRAD c pmBANP Tax 53.81 0.61 20.16 0.13 0.12 0.01 1.53 4.73 0.39 99 MARGENNE c pmBANP Tax 53.97 0.01 0.01 0.01 0.23 4.73 0.23 0.23 0.03 0.01 0.01 0.23 0.23 0.03 0.01 0.01 0.23 0.03 0.00 0.01 0.23 0.03 0.01 <	BA08GS026	с	pre-BMP	Tas	55.40	0.00								98.87
BARGENSING c peBMMP Tax 53.27 0,01 25.49 0.08 0.02 0.01 11.33 6.73 0.03 0.01 0.01 12.33 6.73 0.03 0.01 0.01 12.33 6.73 0.03 0.01 0.01 12.33 6.73 0.03 0.01 0.01 12.33 6.73 0.03 0.01 0.01 12.33 6.73 0.03 0.01 0.01 12.33 6.73 0.01 0.02 0.03 0.01 0.03 0.01 0.03 0.01 0.03 0.01 0.03 0.01 0.03 0.01 0.03 0.01 0.04 0.01 0.04 0.01 0.04 0.01 0.01 0.04 0.01 0.02 0.01 <td>BA08GS026</td> <td>с</td> <td>pre-BMP</td> <td>Tas</td> <td>53.81</td> <td>-0.01</td> <td></td> <td></td> <td></td> <td></td> <td></td> <td></td> <td></td> <td>98.57</td>	BA08GS026	с	pre-BMP	Tas	53.81	-0.01								98.57
BARKESSDS c peBMM This 57.07 0.00 26.34 0.12 0.01 0.23 0.23 0.63 0.02 0.53 0.02 0.53 0.03 0.73 0.63 0.02 0.53 0.03 0.73 0.64 0.73 0.64 0.75 0.64 0.75 0.64 0.75	BA08GS026	с	pre-BMP	Tas										99.29
BANGKOS2NS r ppsBMR Tax 50.52 0.02 0.03 0.20 0.23 0.24 0.03 0.20 0.23 0.20 0.23 0.20 0.20 0.23 0.20 0.23 0.20 0.23 0.20 0.23 0.20 0.23 0.20 0.23 0.20 0.23 0.20 0.23 0.20 0.23 0.20 0.23 0.20 0.23 0.20 0.23 0.20 0.23 0.20 0.23 0.23 0.20 0.23 0.23 0.23 0.20 0.23 0.23 0.23 0.20 0.23	BA08GS026	с	pre-BMP											
BARGESSON c pp=BMP Tax 52.94 0.01 29.00 0.12 0.01	BA08GS026	r												99.06
bANGS039 r pre-BMP Tax 31.34 0.04 0.02 0.02 0.03 1.03 1.04 0.03 2.03 333226 c LLC Tax 64.00 0.03 0.34 0.01 0.02 0.03 1.04 0.01 0.03 3.04 0.05 0.02 0.03 0.03 0.03 0.03 0.03 0.03 0.03 0.03 0.03 0.03 0.03 0.03 0.03 0.03 0.03 0.03 0.03 0.03 0.04 0.03 0.03 0.04 0.03 0.04 0.03 0.04 0.03 0.04 0.03 0.04 0.03 0.04 0.03 0.04 0.03 0.04 0.03 0.04 0.03 0.04 0.03 0.04 0.03 0.04 0.03 0.04 0.03 0.03 0.03 0.03 0.03 0.03 0.03 0.03 0.03 0.03 0.03 0.03 0.03 0.03 0.03 0.03	BA08GS038													98.48
53226 c LLC Tax 47.40 0.05 33.30 0.08 0.02 0.08 1.02 1.19 0.08 0.02 33226 r LLC Tax 8.424 0.01 2.436 0.01 0.08 1.729 0.98 0.02 3.532 0.03 3.527 0.08 1.07 0.00 0.06 1.739 0.98 0.02 3.99 3.02 0.08 1.07 0.00 0.06 1.739 0.98 0.02 0.98 0.01 0.06 1.739 0.98 0.01 0.05 3.737 0.64 0.01 0.06 1.647 1.12 0.07 0.01 0.06 1.647 1.12 0.07 0.01 0.02 0.03 0.09 1.259 1.44 0.07 0.01 0.02 0.02 0.03 0.09 1.02 0.02 0.03 0.05 0.05 0.05 0.05 0.05 0.05 0.05 0.05 0.05 0.05 0.05 0.05														97.36
55226 c LLC Tar 61.20 0.01 0.04 0.02 0.01 6.65 6.59 5.59 5.59 5.														97.98
53226 r LLC Tas 5822 -0.01 26.35 0.03 0.01 0.01 25.35 0.00 0.01 75.35 0.02 0.02 0.02 0.02 0.02 0.02 0.02 0.02 0.02 0.03 0.03 0.06 1.28 0.04 1.18 0.01 0.05 0.01 0.05 0.02 0.05 <th< td=""><td></td><td></td><td></td><td></td><td></td><td></td><td></td><td></td><td></td><td></td><td></td><td></td><td></td><td>100.27</td></th<>														100.27
53226 c LLC Tas 45.42 0.03 15.22 0.06 0.07 0.08 12.29 0.08 0.03 0.07 0.03														99.90
535226 r LLC Tax 65.4 0.01 2.23 0.01 0.001 2.23 0.93 0.03 0.001 0.021 0.03 0.03 0.03 0.03 0.03 0.03 0.05 0.06 0.05 0.05 0.06 0.05 0.05 0.06 0.05 0.05 0.06 0.05 0.05 0.06 0.05 0.05 0.06 0.03 0.05 0.06 0.03 0.05 0.06 0.03 0.05 0.06 0.03 0.05 0.06 0.03 0.05 0.06 0.03 0.05 <th< td=""><td></td><td></td><td></td><td></td><td></td><td></td><td></td><td></td><td></td><td></td><td></td><td></td><td></td><td>100.24</td></th<>														100.24
535226 c LLC Tax 4472 -0.03 5607 0.14 0.01 0.04 2.07 0.02 0.00 535226 c LLC Tax 45312 0.04 2.27 0.05 </td <td></td> <td>0.02</td> <td>99.99</td>													0.02	99.99
53226 r LLC Tue 45.12 O.04 51.25 O.05 O										0.00	2.29	9.98	0.13	100.34
53226 c LLC Tag 49.4 0.00 9.27 6.68 0.05 0.00 0.00 0.00 0.00 0.00 0.00 0.00 0.00 0.00 0.00 0.00 0.00 0.00 0.02 0.00 0.02 0.00 0.02 0.00 0.02 0.00 0.02 0.00 0.02 0.00 0.02 0.00 0.02 0.00 0.02 0.00 0.02 0.00 0.02 0.00 0.02 0.00 0.02 0.00 0.02 0.00 0.02 0.02 0.00 0.02 0.00 0.02 0.01 0.02 0.01 0.00 0.02 0.01 0.02 0.01 0.02 0.01 0.02 0.01 0.02 0.01 0.02 0.01 0.02 0.01 0.02 0.01 0.02 0.01 0.02 0.01 0.02 0.01 0.02 0.01 0.02 0.01 0.02 0.01 0.02 0.02 0.01 0.02 0.0								0.47	0.01	0.04	18.19	1.07	0.02	100.57
53226 r LLC Tag 47,2 0.01 32,4 0.64 0.01 0.67 0.07 0.00 354510 c PHD (Kennon) Tag 53,41 0.01 20,32 0.00 0.31 0.00 0.32 8.88 0.05 0.66 100 354510 c PHD (Kennon) Tag 43,73 0.00 0.31 0.02 0.61 1.5,19 3.54 0.02 2.66 1.5,19 3.54 0.02 0.60 0.02 1.64 4.33 0.00 1.00 3.54 0.02 0.61 0.32 0.61 0.32 0.61 0.02 1.64 0.03 1.64 0.02 1.64 0.03 0.61 0.02 0.61 0.02 0.61 0.02 1.64 0.03 1.64 0.03 0.01 0.02 1.64 0.03 1.64 0.03 1.64 0.03 1.64 0.03 1.64 0.03 1.64 0.03 1.64 0.03 1.64										0.00	25.90	0.05	0.06	95.17
BARGEGORS r LLC Tae 55.4 0.01 25.2 0.17 0.00 0.02 0.83 4.45 0.06 0.00 0.02 0.03 0.54 4.42 0.06 0.00 0.03 0.54 0.02 0.03 0.03 0.54 0.02 0.03 0.03 0.54 0.02 0.01 1.05 0.27 0.02 0.03 0.03 0.03 0.03 0.03 0.03 0.03 0.03 0.01 1.03 0.00 0.01 1.03 0.00 0.01 1.03 0.00 0.01 1.03 0.00 0.00 0.01 1.03 0.01 1.03 0.01 1.00 0.01 1.02 0.01 1.03 0.01 1.03 0.01 1.03 0.01 1.03 0.01 1.03 0.01 1.03 0.01 1.03 0.01 1.03 0.01 1.03 0.01 1.03 0.01 1.03 0.01 1.03 0.01 <th1.03< th=""> 0.01 <th1.03< th=""> 0</th1.03<></th1.03<>								0.68	0.03	0.09	17.95	1.44	0.07	101.37
HAMBGADE r LLC Tas 56.34 0.01 28.52 0.17 0.00 0.03 10.54 42.22 0.05					47.25	0.01	34.24	0.64	-0.01	0.06	16.47	2.12	0.07	100.85
354510 c PHD (Kennon) Tas 53.19 -0.01 30.58 0.22 0.00 0.23 15.19 3.58 0.00 10.51 0.22 0.01 31.55 0.22 0.02 0.01 11.2 0.33 0.11 10.0 354510 c PHD (Kennon) Tas 52.24 0.00 31.86 0.12 0.21 4.33 0.00 10.83 33.86 0.12 0.21 4.33 0.00 10.05 0.01 13.84 0.06 0.01 13.84 0.06 0.00 13.84 0.06 0.00 13.84 0.06 0.00 13.05 3.83 0.12 0.00 13.05 3.84 0.14 98 3.354 0.17 0.01 0.01 10.33 3.02 0.99 0.01 14.1 333 0.02 99 0.04 0.01 12.37 3.54 0.27 0.01 0.01 1.01 1.01 1.01 1.01 1.01 1.01 1.01 1.01 <		r		Tas	56.34	0.01	28.52	0.17	0.00	0.02				100.35
535450 r PHD (Kamon) Tas 48.78 -0.01 30.15 0.27 0.02 0.01 12.69 38.8 0.22 0.92 335410 r PHD (Kennon) Tas 52.24 0.00 30.68 0.36 0.05 0.02 12.10 4.33 0.00 50 354510 r PHD (Kennon) Tas 51.14 0.00 32.43 0.02 -0.04 0.03 13.88 3.44 0.05 10.01 13.88 3.44 0.05 10.01 13.83 0.14 99 354510 r PHD (Kennon) Tas 51.27 0.01 31.21 0.16 0.05 0.01 13.13 3.33 0.12 93 354510 r PHD (Kennon) Tas 51.27 0.02 0.02 0.01 14.13 3.33 0.02 100 354510 r PHD (Kennon) Tas 52.4 0.00 3.24 0.09 0.01 14.04 3.7	354510	с	PHD (Kennon)	Tas	53.19	-0.01	30.58							99.84
254510 c PHD (Kennon) Tas 52,41 0.01 31.05 0.28 0.02 0.21 12.67 4.39 0.11 p.00 354510 c PHD (Kennon) Tas 51.14 0.02 31.88 0.16 0.35 0.02 12.16 4.33 0.05 10.00 354510 c PHD (Kennon) Tas 51.04 0.02 2.31.8 0.02 0.04 10.05 0.01 13.99 3.27 0.1.4 0.9 354510 c PHD (Kennon) Tas 51.04 0.00 32.14 0.16 0.01 1.37 3.35 0.12 10.0 354510 c PHD (Kennon) Tas 51.27 0.01 3.32 0.00 0.01 12.31 3.33 0.02 10.01 354510 c PHD (Kennon) Tas 57.64 0.00 2.26 0.15 0.00 2.36 0.95 0.31 0.00 3.35 0.37 0.90 <t< td=""><td>354510</td><td>r</td><td>PHD (Kennon)</td><td>Tas</td><td>48.78</td><td></td><td></td><td></td><td></td><td></td><td></td><td></td><td></td><td></td></t<>	354510	r	PHD (Kennon)	Tas	48.78									
354510 r PHD (Kennon) Tas 52.74 0.00 10.08 0.05 0.05 0.01 13.43 0.00 10.00 354510 r PHD (Kennon) Tas 51.10 0.00 32.43 0.02 0.04 0.05 0.01 13.88 3.54 0.05 10.00 354510 r PHD (Kennon) Tas 50.12 0.00 32.43 0.12 0.01 13.89 3.54 0.05 0.01 13.84 0.16 0.05 0.01 12.77 3.87 0.11 99 3.54 0.05 0.01 0.01 0.02 0.01 12.77 3.87 0.11 99 3.54 0.01 2.24 0.00 0.01 12.07 3.34 0.22 0.93 0.01 0.01 14.21 3.33 0.02 0.93 0.01 0.01 12.19 3.34 0.22 0.35 0.35 0.35 0.01 12.01 13.34 0.27 0.33 0.37 99 3.54 0.02 2.24 0.00 0.01 12.01 0.33 0.35 0.35<	354510	с												
354510 c PHD (Kemmo) Tas 51.04 0.02 31.98 0.17 0.03 0.01 1.13.03 1.3.0 0.02 0.03 0.04 0.03 0.04 0.05 0.01 0.05 0.01 0.05 0.01 0.05 0.01 0.05 0.01 0.05 0.01 0.05 0.01 0.01 0.05 0.01 0.01 0.01 0.01 0.01 0.03 0.01 0.01 0.03 0.01 0.01 0.01 0.03 0.02 0.01 0.01 0.03 0.01 0.01 0.03 0.03 0.01 0.01 0.01 0.03 0.03 0.03 0.01 0.01 0.01 0.01 0.01 0.01 0.01 0.01														100.90
354510 r PHD (Kenneo) Tas \$1,00 0.02 0.02 0.02 0.03 1.538 3.54 0.04 100 354510 r PHD (Kenneo) Tas \$1,04 0.00 31,84 0.01 0.01 12,277 3,87 0.14 99 354510 r PHD (Kenneo) Tas \$1,61 0.04 0.23 0.01 0.00 0.03 13,66 3,83 0.12 100 354510 r PHD (Kenneo) Tas 52,17 -0.01 31,34 0.29 0.04 0.01 12,29 3,55 0.02 100 354510 r PHD (Kenneo) Tas 52,10 -0.01 33,42 0.09 0.04 0.01 14,43 3,43 0.02 3,44 0.09 2,33 0,43 0.01 4,53 0.34 0.07 3,44 0.07 3,45 0.44 0.01 14,53 3,45 0.44 0.07 3,45 0.44 0.03														100.37
354510 c PHD (Kaneo) Tas 50.12 0.00 1.00 0.00 1.5.86 0.5.37 0.01 1.08 354510 c PHD (Kanno) Tas 51.41 0.00 1.34 0.01 1.05 0.01 1.05 3.53 0.01 1.05 3.53 0.02 0.01 0.05 0.01 1.05 3.53 0.02 0.01 0.05 0.05 0.05 0.05 0.01 1.35 0.05 0.05 0.01 1.35 0.05 0.02 0.00 0.01 1.31 3.33 0.02 0.05 0.01 1.33 0.02 0.05 0.01 1.33 0.02 0.01 3.34 0.09 0.00 0.01 1.33 0.02 0.03 3.44 0.07 0.03 3.44 0.07 0.01 3.35 0.01 2.29 0.01 0.01 1.33 3.63 0.03 3.63 0.03 3.63 0.03 3.63 0.03 3.63 0.03 0.03 <td></td> <td>100.51</td>														100.51
354510 r PHD (Kennon) Tas 51.04 0.04 0.16 0.03 11.2 2.17 0.14 99 354510 r PHD (Kennon) Tas 53.64 0.04 29.31 0.17 0.01 10.06 43.53 0.12 100 354510 r PHD (Kennon) Tas 57.7 -0.01 31.70 0.03 0.00 -0.01 13.66 38.3 0.12 100 354510 r PHD (Kennon) Tas 57.10 0.02 0.04 0.01 12.79 3.95 0.02 10.8 354510 r PHD (Kennon) Tas 57.10 0.02 0.04 0.01 14.63 2.85 0.03 0.01 14.63 2.85 0.03 0.01 14.63 2.85 0.03 0.01 14.63 0.03 9.03 3.66 0.05 7.71 0.33 0.90 3.66 0.02 7.74 0.11 0.02 0.04 0.35 0.35														100.88
535410 c PHD (Kennon) Tas 53.61 -0.04 29.31 0.17 -0.00 10.00 <t< td=""><td></td><td></td><td></td><td></td><td></td><td></td><td></td><td></td><td></td><td></td><td></td><td></td><td></td><td>99.81</td></t<>														99.81
354510 r PHD (Kennon) Tax 51 27 -0.01 -3170 0.02 0.01 1.00 <th1.00< th=""></th1.00<>								0.16	-0.05	0.01	12.77	3.87	0.11	99.75
3-3510 r PHD (Kennon) Tas 49.70 -0.03 17.0 0.03 10.03 13.60 3.83 0.02 10.0 35410 r PHD (Kennon) Tas 57.10 -0.01 31.34 0.29 0.04 0.01 12.33 43.40 0.07 0.93 35410 r PHD (Kennon) Tas 57.40 0.00 33.62 0.08 0.04 0.01 14.36 2.84 0.07 0.03 32.62 0.08 0.01 14.31 32.43 0.07 0.93 35410 c PHD Tas 57.64 0.00 33.62 0.01 1.03 4.01 1.23 4.34 0.37 0.99 AMAGKO10 c PHD Tas 56.77 -0.02 2.774 0.19 -0.04 0.00 9.94 5.35 0.32 9.99 AMAGKO19 c PHD Tas 56.37 -0.02 2.017 0.02 0.01 7.64 7.						-0.04	29.31	0.17	0.01	0.00	10.69	4.95	0.14	98.84
54510 c PHD (Kennon) Tas 52.0 0.03 32.44 0.09 0.00 -0.01 14.31 3.33 0.02 99.02 354510 c PHD (Kennon) Tas 51.87 0.02 30.92 0.04 0.01 12.79 3.35 0.07 99.00 0.01 12.79 3.34 3.04 0.01 12.79 3.34 3.04 0.01 12.79 3.05 0.23 0.35 0.05 0.37 0.99 3.36 0.01 4.03 1.00 1.43 3.36 0.05 0.37 0.99 3.36 0.03 2.36 0.06 0.26 0.99 RAMSGN19 c PHD Tas 56.76 -0.02 2.74 0.19 -0.04 0.00 9.01 3.36 8.82 0.99 9.04 2.80 0.01 0.01 3.36 8.82 0.99 9.04 2.80 0.01 0.01 1.76 7.0 0.27 9.99 8.04 0.01 0.01				Tas	51.27	-0.01	31.70	0.30	0.01	0.03	13.06	3.83	0.12	100.29
354510 r PHD (Kennon) Tas 52.10 0.01 31.34 0.29 0.04 0.01 12.79 3.95 0.22 100 354510 r PHD (Kennon) Tas 49.07 0.01 33.62 0.99 0.04 0.01 14.63 2.84 0.37 190 354510 r PHD Tas 63.66 -0.01 2.749 0.11 -0.01 0.02 3.36 9.05 0.33 0.00 9.04 6.33 0.00 8.53 0.53 0.03 9.05 0.33 0.00 9.04 0.00 9.04 6.33 0.03 9.02 9.04 0.00 9.04 5.33 0.03 9.02 0.04 0.00 9.04 5.03 0.02 7.74 0.02 2.74 0.01 0.01 3.36 8.35 0.08 9.02 0.04 0.00 0.01 3.36 8.35 0.08 9.02 0.00 0.21 8.04 0.02 0.01 1.01		c		Tas	49.70	-0.03	32.44	0.09	0.00	-0.01	14.31			99.85
354510 c PHD (Kennon) Tas 5187 0.02 30.22 0.18 0.04 0.01 12.33 4.34 0.07 0.97 <td></td> <td>r</td> <td>PHD (Kennon)</td> <td>Tas</td> <td>52.10</td> <td>-0.01</td> <td>31.34</td> <td>0.29</td> <td>0.04</td> <td>0.01</td> <td></td> <td></td> <td></td> <td>100.72</td>		r	PHD (Kennon)	Tas	52.10	-0.01	31.34	0.29	0.04	0.01				100.72
5354510 r PHD (Kennon) Tas 49.07 0.01 33.62 0.09 0.001 41.63 2.88 0.36 100 BAM6KS019 r PHD Tas 63.64 0.01 22.90 0.11 -0.01 0.02 3.36 9.05 0.33 190 BAM6KS019 r PHD Tas 56.77 -0.02 27.44 0.19 -0.04 0.00 8.42 6.06 0.26 9.9 BAM6KS019 r PHD Tas 57.74 -0.02 27.47 0.12 0.00 0.01 3.36 8.33 0.98 9.9 BAM6KS019 r PHD Tas 55.3 -0.02 27.87 0.16 0.00 0.01 7.64 7.07 0.27 9.9 BAM6KS019 r PHD Tas 54.92 0.04 22.5 0.10 0.01 1.01 5.26 0.27 9.9 BAM6KS019 r PHD Tas <td< td=""><td>354510</td><td>с</td><td>PHD (Kennon)</td><td>Tas</td><td>51.87</td><td>0.02</td><td>30.92</td><td></td><td></td><td></td><td></td><td></td><td></td><td></td></td<>	354510	с	PHD (Kennon)	Tas	51.87	0.02	30.92							
BARGS019 c PHD Tas 57.64 0.00 27.65 0.15 -0.01 0.01 8.27 6.34 0.03 100 BARGS019 c PHD Tas 56.66 -0.02 27.74 0.11 -0.01 0.02 3.66 0.06 0.26 0.06 0.26 0.06 0.26 0.06 0.26 0.06 0.26 0.06 0.26 0.00 0.71 6.33 0.08 0.88 0.06 0.26 0.00 0.71 6.33 0.08 0.27 0.02 0.00 0.71 6.33 0.08 0.77 0.02 0.87 9.59 0.32 0.99 0.80 0.01 7.64 7.07 0.27 9.99 0.00 2.31 0.02 0.101 7.64 7.07 0.27 9.99 0.80 0.02 2.69 9.99 0.80 0.02 2.69 9.99 0.80 0.22 3.68 0.02 3.68 0.02 3.68 0.02 0.61 <	354510	r	PHD (Kennon)	Tas	49.07	0.01								
BARGS019 r PHD Tas 63.60 -0.01 22.90 0.11 -0.01 -0.02 3.3.6 0.3.7 B0. BARGS019 r PHD Tas 56.66 -0.02 27.89 0.19 -0.04 0.00 9.94 5.87 0.3.7 99. BARGS019 r PHD Tas 57.74 -0.02 27.10 0.02 0.00 0.01 3.5.6 5.3 0.6.7 99. BARGS019 r PHD Tas 56.3 -0.02 27.87 0.21 -0.02 8.74 7.67 5.95 0.32 99. BARGS019 r PHD Tas 58.12 0.00 26.21 0.02 3.66 5.95 0.32 99. BARGS019 r PHD Tas 54.92 0.00 22.35 0.18 0.00 10.21 5.05 0.35 99. BARGS025 r PHD Tas 53.68 0.02 28.40	BA08GS019	с												
BA08GS019 c PHD Tas 56.66 -0.02 27.89 -0.14 -0.04 -0.04 5.35 PL33 0.31 99 BA08GS019 c PHD Tas 57.74 -0.02 27.74 0.19 -0.04 0.00 8.82 6.06 0.26 99 BA08GS019 c PHD Tas 53.34 -0.02 27.87 0.01 0.01 3.36 8.33 0.88 99 BA08GS019 c PHD Tas 56.53 -0.02 27.87 0.01 0.011 7.44 7.07 0.27 99 BA08GS019 c PHD Tas 54.92 0.04 2.23 0.02 1.01 1.017 5.26 0.25 99 99 BA08GS025 c PHD Tas 54.92 0.04 2.23 0.02 1.01 1.01 4.83 0.15 10.01 BA08GS025 c PHD Tas 53.08 0.02 <td></td>														
BAOBESCO19 r PHD Tas 56.77 0.02 2.7.97 0.11 0.01 0.01 9.01 3.8.7 0.13 9.91 BADESCO19 r PHD Tas 57.74 -0.02 27.710 0.22 0.00 0.00 7.71 6.33 0.47 99. BADESCO19 r PHD Tas 56.53 -0.02 27.87 0.21 -0.02 0.02 8.79 5.95 0.32 99. BADESCO19 r PHD Tas 54.92 0.04 2.905 0.11 -0.02 0.01 1.017 5.26 0.25 99. BADESCO25 r PHD Tas 52.08 0.02 3.32 0.25 0.01 0.00 1.017 5.26 0.25 9.01 BADESCO25 r PHD Tas 52.08 0.02 3.32 0.27 0.01 0.01 8.63 0.24 0.03 9.9 BADESCO25 r <td< td=""><td></td><td></td><td></td><td></td><td></td><td></td><td></td><td></td><td></td><td></td><td></td><td></td><td></td><td>99.35</td></td<>														99.35
BA08GS019 c PHD Tas 67.74 6.02 21.10 0.22 0.00 0.03 8.22 0.00 0.02 7.71 6.33 0.04 9.02 9.00 0.00 0.01 3.36 8.73 0.98 9.98 9.98 9.95 0.32 0.01 0.01 3.36 8.53 0.98 9.99 9.90 0.02 2.78 7.9 5.95 0.32 9.99 9.90 0.02 2.78 7.9 9.95 0.32 9.95 0.32 9.95 0.32 9.95 0.32 9.95 0.32 9.98 0.11 0.02 0.02 0.36 0.02 0.36 0.01 7.66 0.35 8.66 0.27 0.01 0.01 8.63 0.59 9.92 0.01 0.01 8.65 5.66 0.40 0.00 0.02 3.65 8.66 0.27 0.01 0.01 0.01 8.65 0.06 9.92 0.06 0.01 0.01 2.03 0.01 <th< td=""><td></td><td></td><td></td><td></td><td></td><td></td><td></td><td></td><td></td><td></td><td></td><td></td><td></td><td>99.90</td></th<>														99.90
BADREGNUP r PHD Tas F133 0.03 22.00 0.16 0.00 0.07 1.11 0.03 0.04 0.09 1.11 0.03 0.04 0.09 1.11 0.03 0.01 0.00 0.01 3.36 8.33 0.08 99. BADRGS01P r PHD Tas 56.12 0.00 2.25 -0.00 0.01 7.64 7.07 0.27 99. BADRGS01P r PHD Tas 54.92 0.04 2.905 0.11 -0.02 0.01 1.74 7.07 0.27 99. BADRGS01P r PHD Tas 57.11 -0.01 2.803 0.17 -0.01 0.00 1.04 4.87 0.04 0.02 3.65 5.86 0.24 100 BADRGS025 r PHD Tas 55.38 0.02 2.744 0.14 0.01 0.13 5.72 0.24 100 BADRGS025 r PHD </td <td></td> <td>99.78</td>														99.78
BA08G8019 c PHD Tas 56,53 -0.02 212,97 0.01 2.01 6.03 2.03 6.03 2.03 6.03 2.03 6.03 2.03 6.03 2.03 6.03 2.03 6.03 2.03 6.03 2.03 6.03 2.03 6.03 2.03 6.03 2.03 6.03 2.03 6.03 2.03 6.01 7.64 7.07 0.27 99. BA08G8019 c PHD Tas 65.99 0.00 2.325 0.01 0.01 1.01 7.526 0.25 9.01 0.00 10.21 5.05 0.16 90. BA08G8025 c PHD Tas 55.13 0.01 2.72 0.01 0.01 1.64 4.87 0.18 90. BA08G8025 c PHD Tas 55.63 0.00 2.76.2 0.34 0.01 0.01 8.62 0.24 100. BA08G8025 c PHD Tas 55														99.64
BAMBGS019 r PHD Tas 58.12 0.00 26.37 0.02 0.012 0.012 5.93 0.032 999 BAMBGS019 r PHD Tas 54.92 0.04 29.05 0.11 -0.02 0.01 10.17 5.26 0.25 999 BAMBGS025 c PHD Tas 52.08 0.02 31.32 0.25 0.02 10.21 1.34 3.98 0.15 10.0 BAMBGS025 r PHD Tas 57.11 -0.01 28.66 0.27 -0.01 0.86 5.86 0.24 10.6 BAMBGS025 r PHD Tas 55.69 0.00 27.62 0.34 0.04 0.02 8.62 5.86 0.22 9.80 BAMBGS025 r PHD Tas 55.03 0.03 28.82 0.32 0.01 0.01 7.82 7.18 0.22 9.80 BAMBGS025 r PHD Tas <td< td=""><td></td><td></td><td></td><td></td><td></td><td></td><td></td><td></td><td></td><td></td><td>3.36</td><td>8.53</td><td>0.98</td><td>99.28</td></td<>											3.36	8.53	0.98	99.28
BANGSO19 c PHD Tas 54.92 0.004 29.05 0.11 0.02 0.01 0.101 0.00 0.21 99.0 BANGSO19 r PHD Tas 62.99 0.00 23.25 0.11 0.02 12.49 3.88 0.59 99.0 BANGSO25 r PHD Tas 54.72 -0.01 28.46 0.02 13.2 0.25 0.00 10.17 5.26 0.44 99.0 BANGSO25 r PHD Tas 57.11 -0.01 28.43 0.17 -0.01 8.06 5.58 0.24 99.0 BANGSO25 r PHD Tas 55.03 0.00 27.4 0.16 0.01 0.11 7.82 7.18 0.22 92.9 BANGSO25 r PHD Tas 55.03 0.03 28.2 0.01 0.01 9.7 5.63 0.19 9.9 BANGSO25 r PHD Tas 55.61 <td></td> <td></td> <td></td> <td></td> <td></td> <td></td> <td></td> <td>0.21</td> <td>-0.02</td> <td>0.02</td> <td>8.79</td> <td>5.95</td> <td>0.32</td> <td>99.64</td>								0.21	-0.02	0.02	8.79	5.95	0.32	99.64
BAOBGNO19 r PHD Tas 62.95 0.00 23.25 0.11 0.01 10.11 5.26 0.23 99. BAOBGNO25 c PHD Tas 52.08 0.02 31.32 0.02 12.49 3.98 0.15 100. BAOBGNO25 r PHD Tas 57.11 -0.01 28.03 0.01 1.0.01 8.65 5.86 0.24 100.0 BAOBGNO25 r PHD Tas 57.90 0.00 27.62 0.34 0.04 0.02 5.05 0.30 99. BAOBGNO25 r PHD Tas 55.03 0.03 28.22 0.01 -0.01 1.0.13 5.72 0.24 100.0 BAOBGNO25 r PHD Tas 55.01 -0.01 28.70 0.20 0.01 0.01 8.63 5.94 0.30 99. BAOBGNO25 r PHD Tas 55.01 -0.01 28.70 0.22						0.00	26.31	0.25	-0.03	0.01	7.64	7.07	0.27	99.64
BAOBGNOUP r PHD Tas 62.99 0.00 23.25 0.18 0.00 0.02 13.69 8.63 0.59 99. BAOBGNO25 r PHD Tas 52.08 0.02 31.32 0.25 0.02 10.24 3.98 0.15 100.00 BAOBGNO25 r PHD Tas 53.68 0.02 31.32 0.27 -0.01 0.00 10.21 5.05 0.16 99. BAOBGNO25 r PHD Tas 53.68 0.00 29.84 0.16 0.01 0.01 4.87 0.30 99. BAOBGNO25 r PHD Tas 55.03 0.01 2.66 0.10 0.01 1.3 5.72 0.24 100. BAOBGNO25 r PHD Tas 55.61 -0.01 2.87 0.01 0.01 8.73 0.33 0.99. BAOBGNO25 r PHD Tas 55.64 0.01 2.744 0.19 <t< td=""><td></td><td></td><td></td><td></td><td></td><td>0.04</td><td>29.05</td><td>0.11</td><td>-0.02</td><td>0.01</td><td>10.17</td><td>5.26</td><td>0.25</td><td>99.80</td></t<>						0.04	29.05	0.11	-0.02	0.01	10.17	5.26	0.25	99.80
BA08GS025 c PHD Tas 52.08 0.02 31.32 0.02 0.02 12.49 3.98 0.15 100. BA08GS025 c PHD Tas 57.11 -0.01 28.66 0.27 -0.01 0.00 10.21 5.05 0.01 99.9 BA08GS025 c PHD Tas 53.68 0.00 29.84 0.16 0.02 0.01 11.04 4.87 0.18 99.9 BA08GS025 c PHD Tas 56.59 0.00 27.62 0.34 0.04 0.01 0.01 7.82 7.18 0.29 100.0 BA08GS025 c PHD Tas 56.62 -0.02 27.44 0.19 -0.04 0.02 8.39 6.16 0.22 98.9 BA08GS025 c PHD Tas 56.62 -0.02 27.44 0.19 -0.04 0.02 8.39 6.16 0.22 98.9 BA08GS025 c PHD Tas 57.53 0.01 27.20 0.19 0.03 0.01 18.99		r		Tas	62.99	0.00	23.25	0.18	0.00	0.02				99.35
BA08GS025 r PHD Tas 54,72 -0.01 28.86 0.27 -0.01 0.00 10.21 5.05 0.16 992 BA08GS025 c PHD Tas 53.68 0.00 28.03 0.17 -0.01 0.01 11.04 4.87 0.18 992 BA08GS025 c PHD Tas 55.65 0.00 27.62 0.34 0.04 0.02 8.62 5.94 0.30 992 BA08GS025 r PHD Tas 55.03 0.03 28.82 0.01 -0.01 10.13 5.72 0.24 100.0 BA08GS025 r PHD Tas 55.01 -0.01 28.57 0.22 0.01 0.01 9.79 5.63 0.19 992 BA08GS030 c PHD Tas 55.54 0.01 27.74 0.01 0.01 9.79 5.63 0.19 992 BA08GS030 c PHD Tas 55.44 0.01 27.96 0.14 -0.03 0.01 8.77 6.47 0.		c	PHD	Tas	52.08	0.02	31.32	0.25	0.02					100.34
BA08GS025 c PHD Tas 57.11 -0.01 28.03 0.17 -0.01 -0.01 8.65 5.86 0.24 1000 BA08GS025 r PHD Tas 53.68 0.00 29.84 0.16 0.02 0.01 11.04 4.87 0.18 99. BA08GS025 r PHD Tas 55.26 -0.01 26.68 0.16 0.01 0.17 7.18 0.29 100. BA08GS025 c PHD Tas 55.62 -0.01 26.68 0.16 0.01 0.01 7.82 7.18 0.29 100. BA08GS025 r PHD Tas 55.62 -0.02 27.44 0.19 -0.04 0.02 8.34 5.95 0.33 99. BA08GS025 r PHD Tas 55.64 0.01 27.20 0.19 0.03 0.02 8.34 5.95 0.33 99. BA08GS030 r PHD <td< td=""><td>BA08GS025</td><td>r</td><td>PHD</td><td>Tas</td><td>54.72</td><td>-0.01</td><td>28,86</td><td>0.27</td><td></td><td></td><td></td><td></td><td></td><td></td></td<>	BA08GS025	r	PHD	Tas	54.72	-0.01	28,86	0.27						
BAOBGS025 r PHD Tas 53.68 0.00 29.84 0.16 0.02 0.01 11.04 4.87 0.18 99 BAOBGS025 c PHD Tas 56.59 0.00 27.62 0.34 0.04 0.02 8.62 5.94 0.30 99 BAOBGS025 r PHD Tas 55.03 0.03 28.82 0.32 0.01 -0.01 10.13 5.72 0.24 100 BAOBGS025 r PHD Tas 55.01 -0.01 28.57 0.28 0.01 0.01 9.79 5.63 0.19 99 BAOBGS025 r PHD Tas 57.53 0.01 27.20 0.19 0.03 0.02 8.34 5.95 0.33 99 BAOBGS030 c PHD Tas 53.68 0.02 29.97 0.32 0.01 0.01 8.77 0.42 10.0 BAOBGS030 r PHD Tas	BA08GS025	с	PHD	Tas	57.11	-0.01								
BA08GS025 c PHD Tas 56.59 0.00 27.62 0.34 0.04 0.03 1.104 4.30 0.16 92. BA08GS025 r PHD Tas 58.26 0.01 27.62 0.34 0.04 0.01 7.82 7.18 0.29 000. BA08GS025 c PHD Tas 55.01 0.01 27.62 0.01 0.01 0.01 8.62 5.72 0.24 100. BA08GS025 c PHD Tas 55.51 0.01 27.20 0.19 0.03 0.02 8.34 5.95 0.35 99.9 BA08GS030 c PHD Tas 54.29 -0.01 30.14 0.17 -0.05 0.00 10.87 5.47 0.14 0.17 0.03 0.00 8.77 0.22 10.01 BA08GS030 r PHD Tas 55.41 0.01 27.96 0.14 -0.03 0.01 8.77 0.22 <	BA08GS025	r	PHD											
BA08GS025 r PHD Tas 58.26 -0.01 26.68 0.01 0.01 0.01 7.82 5.94 0.03 99.9 BA08GS025 c PHD Tas 55.03 0.03 28.82 0.32 0.01 -0.01 10.13 5.72 0.24 100 BA08GS025 r PHD Tas 55.61 -0.01 28.57 0.28 0.01 0.01 9.79 5.63 0.19 99.9 BA08GS025 r PHD Tas 57.53 0.01 27.74 0.01 0.01 0.02 8.34 5.95 0.35 99.9 BA08GS030 c PHD Tas 53.68 0.02 29.97 0.32 0.01 0.01 11.00 4.89 0.04 99.9 BA08GS030 r PHD Tas 55.54 0.03 28.93 0.25 0.01 0.01 8.77 6.02 0.22 0.90 BA08GS030 c <td< td=""><td>BA08GS025</td><td></td><td></td><td></td><td></td><td></td><td></td><td></td><td></td><td></td><td></td><td></td><td></td><td></td></td<>	BA08GS025													
BA08GS025 c PHD Tas 55.03 0.03 28.82 0.03 0.01 1.7.2 1.7.18 0.29 100.0 BA08GS025 r PHD Tas 56.62 -0.02 27.44 0.19 -0.04 0.02 8.39 6.16 0.22 98.8 BA08GS025 c PHD Tas 55.01 -0.01 28.57 0.28 0.01 0.01 9.79 5.63 0.19 99. BA08GS030 c PHD Tas 54.29 -0.01 3.014 0.17 -0.05 0.00 10.87 54.47 0.14 101 BA08GS030 r PHD Tas 55.54 0.03 28.93 0.01 8.77 6.02 0.22 100.0 BA08GS030 c PHD Tas 55.41 0.01 28.39 0.25 -0.01 0.02 9.71 5.18 0.14 99.9 BA08GS030 c PHD Tas 57.40	BA08GS025													
BA08GS025 r PHD Tas 56.62 0.002 27.44 0.12 0.011 10.13 5.72 0.24 10.01 BA08GS025 c PHD Tas 55.01 0.01 27.84 0.19 0.02 8.39 6.16 0.22 98.8 BA08GS025 r PHD Tas 57.53 0.01 27.04 0.19 0.03 0.02 8.34 595 0.35 99.9 BA08GS030 c PHD Tas 54.29 0.01 30.14 0.17 -0.05 0.00 10.87 5.47 0.14 101.15 BA08GS030 r PHD Tas 55.64 0.03 28.93 0.25 -0.01 0.01 8.7 6.02 0.22 0.09 BA08GS030 r PHD Tas 57.89 -0.01 27.19 0.04 0.00 9.01 6.22 0.39 0.11 BA08GS030 c PHD Tas 57.78														100.41
$ \begin{array}{c ccccccccccccccccccccccccccccccccccc$														100.30
$ \begin{array}{c ccccccccccccccccccccccccccccccccccc$														98.97
$ \begin{array}{c ccccccccccccccccccccccccccccccccccc$											9.79	5.63	0.19	99.47
$ \begin{array}{c ccccccccccccccccccccccccccccccccccc$											8.34	5.95	0.35	99.62
$ \begin{array}{c ccccccccccccccccccccccccccccccccccc$										0.00	10.87	5.47	0.14	101.01
$ \begin{array}{c ccccccccccccccccccccccccccccccccccc$								0.32	0.01	0.01	11.00	4.89	0.04	99.93
BAOBGS030 r PHD Tas 55.54 0.03 28.93 0.25 -0.01 0.02 9.71 5.18 0.14 992 BAOBGS030 c PHD Tas 55.41 0.01 28.39 0.18 -0.03 0.00 9.36 5.56 0.10 983 BAOBGS030 c PHD Tas 57.89 -0.01 27.19 0.08 0.00 9.01 8.24 6.93 0.11 100 BAOBGS030 c PHD Tas 57.00 0.01 28.37 0.19 0.04 0.00 9.01 6.22 0.39 101.1 BAOBGS030 c PHD Tas 56.29 0.00 28.81 0.29 -0.05 0.01 9.74 5.74 0.20 100.1 BAOBGS033A c PHD Tas 56.55 0.02 28.09 0.27 0.04 0.01 9.23 6.60 0.29 100.0 BAOBGS033A r <						-0.01	27.96	0.14	-0.03	0.01	8.77	6.02	0.22	100.00
BA08GS030 c PHD Tas 55.41 0.01 28.39 0.18 -0.03 0.00 9.36 5.56 0.10 98.38 BA08GS030 r PHD Tas 57.89 -0.01 27.19 0.08 0.00 0.01 8.24 6.93 0.11 100.4 BA08GS030 c PHD Tas 57.00 0.01 28.37 0.12 0.06 0.01 8.68 6.47 0.16 99.39 BA08GS033A c PHD Tas 56.70 0.05 27.58 0.12 0.06 0.01 8.68 6.47 0.16 99.39 BA08GS033A c PHD Tas 55.76 0.03 28.92 0.20 0.03 0.01 9.99 5.69 0.20 100.0 BA08GS033A c PHD Tas 54.24 0.01 30.09 0.24 0.00 10.77 5.23 0.15 100.0 BA08GS033A c PHD		r		Tas	55.54	0.03	28.93	0.25	-0.01	0.02	9.71	5.18		99.78
BA08GS030 r PHD Tas 57.89 -0.01 27.19 0.08 0.00 0.01 8.24 6.93 0.11 100.4 BA08GS030 c PHD Tas 57.00 0.01 28.37 0.19 0.04 0.00 9.01 6.22 0.39 101.7 BA08GS030 c PHD Tas 56.70 0.05 27.58 0.12 0.06 0.01 8.68 6.47 0.16 99.9 BA08GS033A c PHD Tas 56.29 0.00 28.81 0.29 -0.05 0.01 9.76 5.74 0.20 101.0 BA08GS033A c PHD Tas 56.55 0.02 28.09 0.20 0.03 0.01 9.23 5.60 0.29 100.0 BA08GS033A c PHD Tas 56.55 0.02 28.09 0.20 0.00 10.70 5.23 0.15 100.0 BA08GS033A r PHD		с	PHD	Tas	55.41	0.01	28.39	0.18	-0.03	0.00				98.98
BA08GS030 c PHD Tas 57.00 0.01 28.37 0.19 0.04 0.00 9.01 6.22 0.31 101.1 BA08GS030 c PHD Tas 56.70 0.05 27.58 0.12 0.06 0.01 8.68 6.47 0.16 99.39 BA08GS033A c PHD Tas 56.29 0.00 28.81 0.29 -0.05 0.01 9.76 5.74 0.20 101.1 BA08GS033A r PHD Tas 55.76 0.02 28.92 0.20 0.03 0.01 9.99 5.69 0.20 100.3 BA08GS033A c PHD Tas 54.24 0.01 30.09 0.22 0.00 0.00 10.70 5.23 0.15 100.0 BA08GS033A r PHD Tas 59.01 0.00 25.44 0.22 0.00 0.02 10.47 4.96 0.17 100.0 BA08GS033A r	BA08GS030	r	PHD	Tas	57.89	-0.01								
$ \begin{array}{c ccccccccccccccccccccccccccccccccccc$	BA08GS030	с	PHD	Tas	57.00									
$ \begin{array}{c ccccccccccccccccccccccccccccccccccc$	3A08GS030	с	PHD											
$ \begin{array}{c ccccccccccccccccccccccccccccccccccc$														
$ \begin{array}{c ccccccccccccccccccccccccccccccccccc$														101.05
$ \begin{array}{c ccccccccccccccccccccccccccccccccccc$														100.83
$\begin{array}{c ccccccccccccccccccccccccccccccccccc$											9.23	5.60	0.29	100.10
$ \begin{array}{c ccccccccccccccccccccccccccccccccccc$									0.00	0.00	10.70	5.23	0.15	100.66
$ \begin{array}{c ccccccccccccccccccccccccccccccccccc$							29.54	0.22	0.00	0.02	10.47	4.96	0.17	100.17
$ \begin{array}{cccccccccccccccccccccccccccccccccccc$					56.06	0.01	28.08	0.26	0.00	0.01	9.79	5.73		100.11
$ \begin{array}{cccccccccccccccccccccccccccccccccccc$					59.01	0.00	25.94							100.05
$ \begin{array}{cccccccccccccccccccccccccccccccccccc$		с	PHD	Tas	56.27	-0.02								
$ \begin{array}{cccccccccccccccccccccccccccccccccccc$	3A08GS033A	r	PHD											
$ \begin{array}{c ccccccccccccccccccccccccccccccccccc$	3A08GS033B													
$ \begin{array}{c ccccccccccccccccccccccccccccccccccc$														100.62
AAO8GS033B r PHD Tas 56.01 0.00 28.96 0.22 -0.01 0.00 9.70 5.44 0.22 100.1 AAO8GS033B c PHD Tas 58.13 -0.01 27.18 0.24 0.00 0.01 8.44 0.65 0.28 100.1 AAO8GS033B r PHD Tas 58.13 -0.01 27.18 0.24 0.00 0.01 8.44 6.65 0.28 100.5 AAO8GS033B r PHD Tas 54.48 0.02 29.66 0.26 0.05 0.02 10.66 4.90 0.22 100.6 AAO8GS033B c PHD Tas 52.40 0.02 31.17 0.34 0.01 0.00 12.29 3.96 0.21 100.3 AAO8GS033B r PHD Tas 52.40 0.02 31.17 0.34 0.01 0.00 12.29 3.96 0.21 100.3														100.05
A08GS033B c PHD Tas 58.13 -0.01 27.18 0.24 0.00 0.01 8.44 6.65 0.28 100.5 A08GS033B r PHD Tas 58.13 -0.01 27.18 0.24 0.00 0.01 8.44 6.65 0.28 100.5 A08GS033B r PHD Tas 54.88 0.02 29.66 0.26 0.05 0.02 10.66 4.90 0.22 100.6 A08GS033B r PHD Tas 52.40 0.02 31.17 0.34 0.01 0.00 12.29 3.96 0.21 100.3 A08GS033B r PHD Tas 52.40 0.02 31.17 0.34 0.01 0.00 12.29 3.96 0.21 100.3														101.34
AA08GS033B r PHD Tas 54.88 0.02 29.66 0.26 0.05 0.02 10.06 4.90 0.22 100.0 AA08GS033B c PHD Tas 54.88 0.02 29.66 0.26 0.05 0.02 10.66 4.90 0.22 100.6 AA08GS033B c PHD Tas 52.40 0.02 31.17 0.34 0.01 0.00 12.29 3.96 0.21 100.3 AA08GS033B r PHD Tas 52.40 0.02 31.17 0.34 0.01 0.00 12.29 3.96 0.21 100.3												5.44	0.25	100.57
AA08GS033B r PHD Tas 54.88 0.02 29.66 0.26 0.05 0.02 10.66 4.90 0.22 100.6 3A08GS033B c PHD Tas 52.40 0.02 31.17 0.34 0.01 0.00 12.29 3.96 0.21 100.3											8.44	6.65	0.28	100.92
AAORGS033B c PHD Tas 52,40 0.02 31.17 0.34 0.01 0.00 12.29 3.96 0.21 100.3								0.26	0.05	0.02	10.66	4.90		100.67
						0.02	31.17	0.34	0.01	0.00				100,39
0.01 0.01 0.00 -0.01 0.01 0.01 0.0	3A08GS033B	r	PHD	Tas	57.54	0.04	27.44	0.18	0.03	-0.01	8.31	6.47	0.24	100.25

Appendix 2.5 continued

Sample #	Spot Location	Intrusive Phase	Lab Location	SiO ₂	TiO ₂	AI ₂ O ₃	FeO	MnO	MgO	CaO	Na ₂ O	K ₂ O	Total
BA08GS033B	с	PHD	Tas	55.76	0.01	28.43	0.27	-0.02	0.00	9.57	5.64	0.28	99.94
BA08GS033B	r	PHD	Tas	55.29	0.01	29.07	0.20	-0.01	0.00	10.06	5.37	0.23	100.21
BA08GS036	с	PHD	Tas	57.55	-0.02	27.42	0.15	0.02	0.01	8,34	6.38	0.25	100.21
BA08GS036	r	PHD	Tas	53.42	0.00	30.14	0.12	0.01	0.00	11.25	4.75	0.19	99.86
BA08GS036	с	PHD	Tas	57.55	-0.02	26.90	0.15	-0.02	0.02	7.88	6.44	0.28	99.18
BA08GS047	c	HCB	Tas	43.42	-0.02	35.60	0.60	0.03	0.05	18.46	0.91	-0.01	99.04
BA08GS047	r	HCB	Tas	54.08	0.03	28.98	0.33	0.05	0.04	9.06	4.52	1.36	99.04
BA08GS047	с	HCB	Tas	43.43	0.00	36.20	0.51	0.01	0.00	19.04	0.66	0.02	98.44
BA08GS047	r	HCB	Tas	43,43	-0.02	36.20	0.53	0.02	0.02	19.36	0.63	0.02	100.20
BA08GS047	с	HCB	Tas	45.91	0.02	34.49	0.54	0.00	0.00	17.16	1.64	0.05	99.80
BA08GS047	r	HCB	Tas	44,92	0.02	35.76	0.52	0.01	0.02	18.58	0.69	0.03	100.56
354019	с	Andesite dike	Tas	56.90	0.03	27.72	0.15	0.00	0.01	8.47	6.33	0.03	99.84
354019	r	Andesite dike	Tas	50.65	0.00	23.47	0.13	0.00	0.05	5.68	5.98	0.23	
354019	с	Andesite dike	Tas	54.22	-0.04	25.12	0.18	0.01	0.00	6,94	6,48	0.21	86.18 93.17
354019	r	Andesite dike	Tas	56.64	-0.02	26.63	0.07	-0.01	0.01	8.30	6.44	0.23	98.29
354019	с	Andesite dike	Tas	55.36	-0.01	28.22	0.17	0.00	0.01	9.35	5.77	0.23	
354019	r	Andesite dike	Tas	55.64	0.01	27.19	0.14	0.01	0.01	8.71	6.28	0.20	99.06
354019	с	Andesite dike	Tas	44.15	0.03	24.21	0.09	-0.01	0.02	6.82	4.51	0.27	98.25
354019	r	Andesite dike	Tas	56.32	0.00	27.58	0.15	-0.03	0.02	9.09	5.82		79.96
354019	с	Andesite dike	Tas	66.36	-0.01	19.92	0.02	0.01	0.02	0.23		0.22	99.17
354019	r	Andesite dike	Tas	59.73	0.00	22.87	0.30	-0.01	0.02	0.23	10.31 7.76	0.03 2.24	96.89 93.71

values for P765 data are reported in wf%; the re- senter values for P765 data are calcuted in wf%; the re-	22222222222222222222222222222222222222
, or elements n tre reported in	2008 BP 197 2008
detection limit values, or elements not measured for values for $P765$ data are reported in wt%; the remainstance $\frac{1}{2000 \text{ MeV}}$ where $\frac{1}{2000 \text{ MeV}}$ and 1	
data, a 1 cat Auaryzeu OI 2000 II 1 for that particular analysis run. A maining elements are reported in	A Ca 11 11 24 12 24 260 12 24 260 12 24 260 12 24 260 12 24 260 13 24 260 14 26 260 15 160000 26 15 16000 26 15 16000 26 15 16000 26 16 260 260 17 15 16000 18 16000 26 19 260 260 11 16000 26 11 16000 26 13 16000 26 14 26 18000 15 16000 26 16000 26 18000 16000 26 18000 16000 26 18000 17
particula particula ements	- -
yzcu o ar analy: 3 are rep	Mai Fe Fe 11, 105000 13, 11, 11, 11, 12, 12, 12, 11, 12, 12, 12
All val ppm.	Qa Qa Qa Ab Ab<
is data genera ues for the ne (rep = replace	Y Zr 213 200 213 200 213 200 214 200 215
a generated during AMIRA P/65. I or the newly collected data are repoi = replacement epidote; skarn assoc.	5 5
AMIKA P. ed data are ite; skarn a	La Co PA 1 20 73 133 230 2 23 133 230 133 230 2 23 133 230 133 230 2 23 133 133 230 133 230 2 23 133 230
. P765. Blank spaces are reported in ppm. m assoc. = skarn asso	N Sn Diag Diag <thdiag< th=""> Diag <thdiag< <="" td=""></thdiag<></thdiag<>
	Gd Jy Ka Jy Ka Jy Ka 1100 0.31
Blank spaces represent either below orted in ppm. Calcium and aluminum . = skarn associated epidote)	La Pa La La Pa La La <thla< th=""> La La La<!--</td--></thla<>
bel	H H

0
~
vo.
Ŷ,
N.
-
9
a
nd
nd
pu
end
buə
pend
pend
puəde
puədd
hpend
Append
Append

		Sample #	Year Analyzed Yea	Year Collected Epi Type	Na	Mg	AI K	0	ii	A	fe Fe	CB	Zn Ga	As Sr	Y	Zr Mo	Sn	Sb B	a La	ő	七	PN	Sm E	Eu Gd	â	Er Yb	I I	Pb Bi	ę	þ
		8A08GS036	2008	2008 rep	62	1171 13	5354	7 166000			3650 7825		E.	14.02 626.92	12.65	101	- F	14.52 2	06 67	33 112.26	33.66	05.72	V 27 L	17 5 C	0.0	0 00 0	0			
		8GS036	2008	2008 rep 2008 mp		856 13	11963	156000			0473 8814			17.91 1037.54	122	0.77		6.94	59	88 4.14	0.31	611 611	0.17 0	51 0.11	6 E O	0.08 0.0	0.00	670 0.17	000	3.40
		8GS036	2008	2006 rep		623 1340	1499 4980	12 166000 5 166000			2897 9155			23.45 725.13	0.28	6 5 5		8.60	50 6.	55 7.16	64.0	133	0.13	20		10 000	20.0	8.99 0.04 8.99 0.03	0.00	0.07
		8GS036 8CS036	2008	2008 rep		201	3260	29 166000			121 8839			9.20 590.00	(4) (4) (4)	0.30		2.16	ମ ମୁଖ୍ୟ ମୁଖ୍ୟ	54 31.95 78 676	3.57	14.12	2.85 2	06 2.4	02.1	0.63 0.3	0.0	2.51 0.14		1.35
		SCS038	2008	2008 rep		264 13 7404 13	7105	13 166000			5341 8230			6.37 875.72	2.70	0.73		2.92	1.00	56 13.68	138	4.75	90 90 90	20 0'E	94	0.22 0.1	0.03	2.08 0.09	e	075
		8GS038	2008	2008 rep		2106 12	8670	4 160000			4534 4539 6645 10174	61		16.55 1158.89	13.24	11.88		1 26 1	85 113.	99 207.85	21.56	78.93	13.28 5.	03 12.61	11.42	6.65 5.1	0.63	2.87 0.48	98.0	14.78
		8GS038 8CS043	2008	2008 rep		239	4714	16000			045 9621	2		22.79 1231.69	14.59	187		- 0 00 00	69 69	48 120.21 30 90.48	8.50	36.14	5.98	27 6.62 28	51.1	4.98 3.6	840	3.48 0.71	94.0	19.85
		3GS043	2008	2008 vein		71 71 217 72	0806	12 163000			241 10675	9 L 2		31.04 604,43	154.06	0.04	3.06	9.63 3	12 141.	81 248.22	28.81	120.82	25.19 6.	75 25.45	21.18	10.74 12.7	1.95	6.62 1.82	00	3,11
		3GS043	2008	2008 vein		220 11	6191	6 163000			808 12444	1,48		13.85 595.70	46.55	0.07 0.14	3,60	4 0 45 4 0 4	6 6 6 2 6	20 15.68	85 i 1 28	6.50	[] [] []	75 1.06	26.0	0.50 0.5	20.0	0.32 0.41	0.0	1.97
		CCO043	8002	2008 Vein		285	5060	19 163000			160 10638	3.92		28.40 681.46	147.99	1.04 0.05	3.21	9.18 4	26 124.	34 220.32	25.48	106.53	5 6 1 8 1 8	1975 - 30 197	00.00	5.11 25.01 10.88 11 3	190	96.0 06.7	000	2.56
		IGS043	2008	2008 vein		12	348	2000001 122000			900 1002 002 002 002 002 002 002 002 002	017/		22.49 685.33	84.27	1.21 0.11	4.59	0.05 3	.01 76.	50 136.00	15.80	67.17	16.75 5.	06 16.47	12.46	6.11 6.8	9	5.90 3.13	90	7.73
		GS043	2008	2008 vein		225 12	2762	163000			154 10993			33.85 1202.02	LYE	0.07 0.10	0,0	71 60	285 OC	0/28	66.7	35.43	8.76 3.	42 8.85	7.51	4.08 4.0	0.68	6.52 0.87	0.16	3.24
		GS043	2008	2008 vein		127 11	8448	163000			224 12078			20.90 872.98	3.37	0.46 0.22	5.08	0.85	410 81 81	1000	18.0	6977	0.78 0.0	75 0.56	558	0.46 0.5	10.0	2.02 0.42	0.07	1.65
		CS043	8002	niov 3002		11 S 97 S	4795	8 163000			129 12408	16.0		23.81 865.44	8.85	2.65 0.23	0.84	6.61 3	- 66 - 66	11.26	96	5,49	1.28	38 1.53	40 N	40 040 040	20'0	8.45 0.27 0.86 0.64	10.0	2.09
		3S043	2008	2008 vein		21 072	9007	100000			581 115431 020 10006			28.22 1066.51	60.9	0.41 0.20	2.47	8.17 6.	24 2.	78 5.87	12.0	2.79	0.71 0.	81 0.85	0.67	0.54 0.5	0.15	4.11 0.61	50.0	2.89
		S043	2008	2008 vein		255 12	0531	12 163000			813 111334	2.73		57.07C CL21	2011	000	8	9.28	2 2 6 2	33 2.90	0.29	191	0.25 0.	99 0.34	0.28	0.15 0.1-	0.03	8.26 0.63		143
		S043	2008	2008 vein		268 11	6823	8 163000			557 90678			26.09 987.69	403.81	38.69 0.15	141	96'8	56 153.5	8 298.53	38.34	172.82	12 08 1	100 222 71 40 15	48.43	24.28 40.6	0.22	5.52 0.34	629	8
		S043	2008	niny 2002		21 1 202	151	8 163000			560 110740	0.51		23.68 708.81	89.72	0.44 0.31	2.64	0.15 4	47 108.5	9 175.43	19.16	77.92	14.64 5.	11 15.07	12.82	6.83 7.1	61.0	181 187	0.03	282
		S043	2008	2008 vela		100	7763	000001 8			10111 000 70702	1.67		21.82 442.80	0.83	0.04 0.05	3.00	8.51 5.	:: 무	1 2.58	0.31	0.96	0.30 0,	44 0.17	0.18	0.10 0.10	10.0	1.88 0.55	100	0.37
		S043	2008	2008 vein		282 12	1807	8 163000			10/011 20/	22.0		1125 622.00	20.02	0.06 0.13	320	8.93 9.4	54 14 14	1 69.98	6.31	22.34	3.11 3.4	01 3.16	2.33	2.02 2.4	0.43	0.90 1.20		3.54
		S043	2008	2008 vein		280 12	1272	8 163000			153 113474	034		15.20 362.55	1950	1.68	127	1 6 7 6 7 6 7 6	*02 ×0	1 165.32		101.06	24.23 12.	36 31.76	31.76	20.59 21.80	3.60	3.44 0.62	0.23	2.35
		2043	8007.	2008 vein		226 226	216	73 163000			133 98391		5.42 62.38	37.37 696.68	47.10	0.08	3.13	1.86	34 45.5	1077 1	8.36	12	135 C	12 0.20	88	1.0 CLU	10.0	1.95 0.27	88	0.15
		S043	2008	2008 vein		71 12	2023	5 163000			247 111720	20.0	5.13 42.66	18.23 387.29	11,40	0.45 0.04	0.41	5.84 3.	41 6.2	3 9,68	0.95	4.09	1.17 0.	121	12	1.12	19	548 0.51	0.00	10
		S047	2008	2008 rep		192	5983	12 167000			377 117483	97-0	2.14 20.00 2.63 52 53 57	22.80 905.61	63.02	0.21	0.59	6.98 6.98	90 285 285	1 57.19	7.79	35.93	8.00 11.8	18.6 28	7.83	4.65 3.9	0.67	11.0 06.	0.02	0.53
		S947	2008	2008 rep		269 131	3975 12	27 167000			331 101586	1.31	6.85 77.17	14.31 1175.36	46.71	8 8	4 F	4 6	20 C	1.15	0.15	0.73	0.19 0.4	63 0.36	0.42	0.46 0.38	0.05	120 0.15		4.64
		Sod7	2008	2008 rep 2006		192	7736 3	111 167000			763 109572	4.40	5.37 50.35	3.95 892.86	9.07	06.0		4 H 2 H	12	8 343	940	2.00	- C - C - C - C - C - C - C - C - C - C	0.52 0.52 0.52	84 F	118 126	0.15	5.39 1.45	0.03	4.01
		S047	2008	2006 rep 2008 ren		21 I I I	00/0	9 16/000			379 113174		2.48 34.57	864.78	5.88	0.32		0.13 3.	74 2.4	9 4.28	0.52	2.55	0.85 11.5	84 127	125	0.62 0.56	0.02	153 0.14		141
		S047	2008	2008 rep		121	376 2	123 167000			760711 704	1.47	4.14 12.55 662 67 686	3.13 880.73	045	60.0		88	21 0.6	001	0.07	0.54	3	5	0.10	90.0 0.09		47 0.32		0.15
		S047	2008	2008 rep		183 122	533	36 167000			180 114005	1.16	2.53 44.29	560.68	15.27	117		36	31 56	2.09	89	1 59	0.49	07 0.67	51.15	1.20 0.64	800	33 0.40		1,43
		S047	2008	2008 rep		26077 130	7740 60 Max 13	173 167000			546 105040		7.83 51.64	4.69 986.15	15.65	1.33		135 31/	03 3.1	8 5.76	0.77	3.76	1.13 1.5	1691	2.28	2.04 1.55	28	20 20	0.07	<u>8</u> 2
		S047	2008	2008 rep		185 129	ci c	00 10/100 88 167000			500 LZZ549	1.01	43.04 55.03	34.73 3098.23	22.92	27.11		10.	40 22	9 8.45	1.58	9.88	3.53 1.2	30 4.12	4.61	2.45 2.11	33	129	60.0	0.0
		S047	2008	2008 rep		205 131	316 10	72 167000			197741	2.26	6.95 35.86	3.03 721.62	10.86	0.47		1.58 8.0	20 20 20 20 20 20 20 20 20 20 20 20 20 2	16.61	221	10.94	323 4.4	4.18	5.06	2.63 1.49	81	40 0.64		8.06
		A2602	2008	2008 rep		431 126	1326 8. 21.0	64 163000			314 96291	0.30	3.52 24.55	2.81 30136	039	0.41		11	65	5 14.14	220	2.03	201 701	40 500 96 000	88	0.04	80.0	-69 0.59 A 0.79	00.0	2.43
		S052A	2008	2008 rep		21 E 1 E	74/	000591 /			193 114343	5	254 30.44	2.67 797.11	40.0	0.19 0.05		040 23	33 42	3 5.13	0.41	1.08	0.06 0.4	10.04	2	1.77	ş	81 0.32	0.03	117:0
		8052A	2008	2008 rep		282 126	164	31 163000			152011 210	14.0	1.58 43.23	2.61 1)44.13 1.61 453.21	10.83	10.0 11.0		50 88 0 1 1 1	55 55 55 55	9 7.48	0.88	421	1.10 3.1	1.45	1.37	1.06 0.82	111	31 2.72		1.16
		052A	2008	2008 rep		236 126	614	28 163000			14 110013		2.12 26.50	1.79 394.09	0.05	100		12 17 10	175 AU	065 5	0.33	12.0	0.10 0.3	2 22	0.05	0.02		75 0.05	10.0	
		¥750	8002	dau souc		314 127	037	8 163000			10067		2.58 43.39	1.05 949.78	1.55	0.14		12	105	079	0.62	1.73	100 000	0.16	0.16	0.13 0.17	10	73 0.23	100	5
		052A	2008	2008 rpp		021 000	5/1 5/18	E 163000			46 108420		4.39 38.83	10.74 392.39	0.28	0.02		J9 35	2.4	7 3.18	0.30	0.59	0.06 0.4	6	600	0.04	3	59 0.41	100	120
		052A	2008	2008 rep		128 121	195	163000			55 115512		1.73 45 17	1016 071	0.78	21.0 02.0		50 OT:	97 3.9 0	87.4	0.36	560	0.17 0.4	60.0	0.16	0.10 0.06	10%	55 0.24	0.02	0.07
		4254	2008	2008 rep		276 120	887	1 163000			30 112112		3.37 37.56	2.53 218.56	0.06	0.04	0.37	50	210	1 4.42	0.34	1080	0.02 0.3	607 0	830	50.0		33 0.05	000	0.05
		052A	2002	don 8000		244 117	836	4 163090			70 116523		3.16 50.58	0.74 296.66	0.17	0.12	0.53	0.0	10	2.83	520	150	0.08 0.5	e st	200	0.03	101	2010 AN	00.0	906
		052A	2002	2008 rep		/71 991	8.6	10 162000			e9 102687		0.99 41.97	512.28	4.79	0.52	1.09	9.0	87 5.3.	5 8.15	0.76	3.07	0.62 0.7	6 0.84	0.84	0.45 0.41	18	47 0.09		0.86
		052A	2008	2008 rep		126 123	565	3 163000			27 112423		2.04 40.81	293.96	0.83	0070 6570			19 19 19 19	2 6.05	48	51	0.10 0.5	0.08		0.04 0.05	6	57 0.06	0.04	0.07
		0524	8007	dar song		332 121	32	3 163000			96 109034		1.84 23.85	1.80 218.89	0.47	0.16			7 5.00	634	0.48	154	0.14 0.4	2000 22	110	0.00 0.00	5	01.0 21	0.01	80'D
		052A	2008	2008 rep	586	101 107	2 5 5 5 5	163000			20 114001		0.99 70.55	1351.61	0.54				19 2.4	2.80	0.19	0.63	1.0	0	90	0.06 0.15	5	29 0.95	5	150
		152A	2008	2008 rep	31	377 121	18	163000			51 107932		1210 010	131 1385 04	\$. 5 5	1.92			99 IO.5.	8 17.15	1.78	70.7	1.55 1.0	1 139	121	0.48 0.36	8	82 0.24	0.43	0.56
		052A	2008	2008 rep	308	324 121	193	73 163000			23 118319		2.71 33.87	1.24 993.36	9.58	61/0			80 DG 80	124	600	9159	0.17 0.7 1.41 1.7	3 0.08	0.07	0.03	aç	47 0.44	0.03	100
		052A	2008	2008 nm		201 201	830	2 163000 1 162000			41 97834		1.96 31.17	7.12 1477.80	0.08	0.12			0 5.85	6.96	0.52	1.22	0.5	6	ţ	1010	5	91 0.52	0.00	000
Mont Mont <th< th=""><th>000 0000 000<th>052A</th><th>2008</th><th>2008 rep</th><th></th><th>229 121</th><th>598 198</th><th>163000</th><th></th><th></th><th>101011 00</th><th></th><th>3.28 24.89</th><th>4.81 725.58</th><th>0.05</th><th></th><th></th><th></th><th>0 40</th><th>5.02</th><th>0.34</th><th>1.00</th><th>0.11 0.44</th><th>0</th><th>0.03</th><th></th><th>8</th><th>73 0.59</th><th>0.01</th><th></th></th></th<>	000 0000 000 <th>052A</th> <th>2008</th> <th>2008 rep</th> <th></th> <th>229 121</th> <th>598 198</th> <th>163000</th> <th></th> <th></th> <th>101011 00</th> <th></th> <th>3.28 24.89</th> <th>4.81 725.58</th> <th>0.05</th> <th></th> <th></th> <th></th> <th>0 40</th> <th>5.02</th> <th>0.34</th> <th>1.00</th> <th>0.11 0.44</th> <th>0</th> <th>0.03</th> <th></th> <th>8</th> <th>73 0.59</th> <th>0.01</th> <th></th>	052A	2008	2008 rep		229 121	598 198	163000			101011 00		3.28 24.89	4.81 725.58	0.05				0 40	5.02	0.34	1.00	0.11 0.44	0	0.03		8	73 0.59	0.01	
0000 0000 000 </th <th>0000 00000 0000 00000 00000 <</th> <th>052A</th> <th>2008</th> <th>2008 rep</th> <th></th> <th>1611 891</th> <th>\$73</th> <th>2 163000</th> <th></th> <th></th> <th>28 112505</th> <th></th> <th>0.79 27.16</th> <th>3.86 1305.09</th> <th>0.46</th> <th>0.05</th> <th></th> <th></th> <th>10.10 0 20.10</th> <th>5.14.76 A 77</th> <th>1.47</th> <th>5.54</th> <th>134 19</th> <th>7 1.64</th> <th>500</th> <th>0.95 0.71</th> <th>9</th> <th>45 0.49</th> <th>10.0</th> <th>115</th>	0000 00000 0000 00000 00000 <	052A	2008	2008 rep		1611 891	\$73	2 163000			28 112505		0.79 27.16	3.86 1305.09	0.46	0.05			10.10 0 20.10	5.14.76 A 77	1.47	5.54	134 19	7 1.64	500	0.95 0.71	9	45 0.49	10.0	115
000 0000 000 <th>0000 0000 000<!--</th--><th>923A</th><th>2008</th><th>day SU02</th><th>54</th><th>339 120</th><th>121</th><th>163000</th><th></th><th></th><th>00 113754</th><th></th><th>2.28 55.05</th><th>13.51 691.84</th><th>15.0</th><th>0.28 0.09</th><th></th><th></th><th>7 4.40</th><th>5.83</th><th>170</th><th>15</th><th>0.20 0.6</th><th>2 0 1 2</th><th>600</th><th>0.05 0.06</th><th>6</th><th>100 021</th><th>0.03</th><th>200</th></th>	0000 0000 000 </th <th>923A</th> <th>2008</th> <th>day SU02</th> <th>54</th> <th>339 120</th> <th>121</th> <th>163000</th> <th></th> <th></th> <th>00 113754</th> <th></th> <th>2.28 55.05</th> <th>13.51 691.84</th> <th>15.0</th> <th>0.28 0.09</th> <th></th> <th></th> <th>7 4.40</th> <th>5.83</th> <th>170</th> <th>15</th> <th>0.20 0.6</th> <th>2 0 1 2</th> <th>600</th> <th>0.05 0.06</th> <th>6</th> <th>100 021</th> <th>0.03</th> <th>200</th>	923A	2008	day SU02	54	339 120	121	163000			00 113754		2.28 55.05	13.51 691.84	15.0	0.28 0.09			7 4.40	5.83	170	15	0.20 0.6	2 0 1 2	600	0.05 0.06	6	100 021	0.03	200
	000 0000 000 <th>IS2A</th> <th>2008</th> <th>2008 rep</th> <th>22</th> <th>211 10 225 104</th> <th>1 226</th> <th>1000001</th> <th></th> <th></th> <th>02 123346</th> <th></th> <th>133 4434</th> <th>1.38 609.82</th> <th>0.24</th> <th>0.04</th> <th></th> <th></th> <th>0 3.30</th> <th>4.03</th> <th>0.29</th> <th>0.85</th> <th>9.4</th> <th>0 0.04</th> <th>0.04</th> <th></th> <th>8</th> <th>16'0 19</th> <th>2</th> <th>0.02</th>	IS2A	2008	2008 rep	22	211 10 225 104	1 226	1000001			02 123346		133 4434	1.38 609.82	0.24	0.04			0 3.30	4.03	0.29	0.85	9.4	0 0.04	0.04		8	16'0 19	2	0.02
0000 00000 1 10000 100 00000 0000 0000	0000 0000 0 00000 0000 0000 0	S2A	2008	2008 rep		164 114	. 4	163000			15 124549		130 28.95	SE 650 CO19671 CO19	10.05	0.33 0.08			326 1	18.56	230	686	2.38 1.70	0 2.47	2.59	1.52 1.13	91	61 I.41	0.06	2.64
0000 00000 0000 <t< th=""><th>0000 00000 0 0 00000 0000 0000 000</th><th>62.4</th><th>2008</th><th>2008 rep</th><th>5</th><th>191 161</th><th>392</th><th>1 163000</th><th></th><th></th><th>39 128943</th><th></th><th>2.61 48.82</th><th>6.48 752.64</th><th>1.53</th><th>60.0</th><th></th><th></th><th>1 282</th><th>13 18</th><th>15</th><th>0.80</th><th>0.07 0.70 0.70</th><th>010</th><th>0.02</th><th>81.0 81.0</th><th>88</th><th>58 0.13</th><th>0.0</th><th>202</th></t<>	0000 00000 0 0 00000 0000 0000 000	62.4	2008	2008 rep	5	191 161	392	1 163000			39 128943		2.61 48.82	6.48 752.64	1.53	60.0			1 282	13 18	15	0.80	0.07 0.70 0.70	010	0.02	81.0 81.0	88	58 0.13	0.0	202
	0000 00000 0000 <t< th=""><th>152A</th><th>2008</th><th>2008 rep</th><th>70</th><th>1311 201</th><th>2 2</th><th>000001 0</th><th></th><th></th><th>18 116845</th><th></th><th>2.66 54.70</th><th>1.68 272.27</th><th>64 1</th><th>0.05 0.06</th><th></th><th></th><th>7 5.84</th><th>7.92</th><th>0.68</th><th>2.62</th><th>0.51 0.51</th><th>1 0.27</th><th>0.29</th><th>0.13 0.09</th><th>8</th><th>62 0.14</th><th></th><th>100</th></t<>	152A	2008	2008 rep	70	1311 201	2 2	000001 0			18 116845		2.66 54.70	1.68 272.27	64 1	0.05 0.06			7 5.84	7.92	0.68	2.62	0.51 0.51	1 0.27	0.29	0.13 0.09	8	62 0.14		100
		152.A	2008	2008 rep		143 119	2	4 163000			91 119062		1.56 50.82	0.63 219.00	007	0.10 0.08			122	10.32	0.94	3.64	0.52 0.64	4 0.61	0.40	0.23 0.14		71 0.10		970
	0000 0000 <th< th=""><th>V2SI</th><th>2008</th><th>2008 rep</th><th>39</th><th>376 1141</th><th>64</th><th>4 163000</th><th></th><th></th><th>47 139751</th><th></th><th>3.19 31.20</th><th>2,46 830.02</th><th>6.38</th><th>15.57</th><th></th><th></th><th>652</th><th>12.13</th><th>141</th><th>6.62</th><th>2.35 1.16</th><th>6 2.20</th><th>5</th><th>0.05 0.05</th><th>8</th><th>76 0.07</th><th>0.0</th><th>070</th></th<>	V2SI	2008	2008 rep	39	376 1141	64	4 163000			47 139751		3.19 31.20	2,46 830.02	6.38	15.57			652	12.13	141	6.62	2.35 1.16	6 2.20	5	0.05 0.05	8	76 0.07	0.0	070
$ \begin{array}{cccccccccccccccccccccccccccccccccccc$		052A	2008	2006 rep		1071 008	202	2 163000			79 121194	-	2.42 31.81	4.05 847.46	0.18	1			7 3.64	439	0.37	1.15	0.3	2 0.07		000	2	60	3	18
$ \begin{array}{cccccccccccccccccccccccccccccccccccc$		052A	2008	2008 rep		513 1294	64	7 163000			71 11/25/11	77.1	107 7433	42/1721 /24	22:62	1.67			0 15.55	28.28	3,41	15.33	3.97 3.87	5.56	5,63	2.80 1.63	61	26 1.15		51
$ \begin{array}{cccccccccccccccccccccccccccccccccccc$	$ \begin{array}{cccccccccccccccccccccccccccccccccccc$	BS2A	2008	2008 rep		209 1202	1 96	4 163000			92 116930		2.30 62.98	2.50 529.38	14.60	0.24			4 1 1 1 1 1 1 1 1 1 1 1 1 1 1 1 1 1 1 1	144	86 D	25	0.04 0.50 0.05 2.02		0.05	1.1.1.0	88	212	0.06	1
$ \begin{array}{cccccccccccccccccccccccccccccccccccc$	$ \begin{array}{cccccccccccccccccccccccccccccccccccc$	¥760	8007	day 2000		220 1205	3 2 2	3 163000			58 114885		1.90 28.32	284,84	0.11				2 2.99	3.77	630	12.0	0.09	5 0.05	0.02	0.03 1.00	8 E	500 800 800	0.02	202
$ \begin{array}{cccccccccccccccccccccccccccccccccccc$	$ \begin{array}{cccccccccccccccccccccccccccccccccccc$	052A	2008	2008 rpp		245 1212	8 G	0 163000			7 114596		1.39 46.70	1.29 759.17	0.37	0.36			5 4.71	5.69	0.49	1.19	0.14 0.42	2 0.10	0.05	0.04 0.06		0.38	90.0	020
$ \begin{array}{cccccccccccccccccccccccccccccccccccc$	$ \begin{array}{cccccccccccccccccccccccccccccccccccc$	052B	2008	2008 rep		253 1205	1.60	164000			122445	15.0	21.12 21.02	1 00 670.05	0.69	2.47 0.03			4	2.03	61.0	55	0.10 0.22	90.0	0.12	0.08	8	\$3 0.07	0.07	10
$ \begin{array}{cccccccccccccccccccccccccccccccccccc$	$ \begin{array}{cccccccccccccccccccccccccccccccccccc$	052B	2008	2008 rep		218 1205	29	6 164000			121089	1	2.09 34.10	1.24 214.97	070	1.35 0.05			9 K 9 K 9 K	69 S	0.20	18.0	0.07 0.36	200	10.0	0.02 0.01		71 0.16	0.04	502
$ \begin{array}{cccccccccccccccccccccccccccccccccccc$	$ \begin{array}{cccccccccccccccccccccccccccccccccccc$	97G	8002	2008 rep		451 1310		164000			616111 90		1.76 32.21	3.35 1310.98	0.13	0.02 0.23			5 2.67	3.92	0.35	1.22	0.17 0.36	2000	10.0	50'0 70'0		58 0.08 77 0.56	6.0	69.9
$ \begin{array}{cccccccccccccccccccccccccccccccccccc$	$ \begin{array}{cccccccccccccccccccccccccccccccccccc$	52B	2002	dar onur		50C1 177		0 164000			12 103580		6.71 29.34	8.29 1121.52	0.71	0.08 0.10			2 5.06	6.28	0,49	971	0.12 0.56		0.10	0.06	ö	35 0.45	10.0	8
$ \begin{array}{cccccccccccccccccccccccccccccccccccc$	$ \begin{array}{cccccccccccccccccccccccccccccccccccc$	62B	2008	2008 np		329 1256	35	3 164000			C/650F C		2429 22/38	6.01 1010.39 6.62 006.01	3.05	1.87			7 4.16	4 4	0.93	3.76	0.34	1 0.79	5,0	0.26 0.24	8	5 0.23	0.41	80
$ \begin{array}{cccccccccccccccccccccccccccccccccccc$	$ \begin{array}{cccccccccccccccccccccccccccccccccccc$	152B	2008	2008 rep		798 1417	26 364	1 164000			18781 6	0.70	5.05 31.84	8.42 969.85	201	2.66 0.04			1960	1 1 1 1 1 1	51 I	2 27 6	5110 S010	60.0	10.0	0.03	5 5		10.0	102
$ \begin{array}{cccccccccccccccccccccccccccccccccccc$	$ \begin{array}{cccccccccccccccccccccccccccccccccccc$	828	2002	2008 rep		182 1353	ផង	4 164000			8 96996		2.30 37,86	10.30 1519.78		0.14						2			3	10°0 000	5	1001 100	cr.n	ŧ
208 209 99 13079 14400 101 82 101 112 124 036 03 124 036 03 134 143 144 101 101 03 333 101 101 03 333 101 101 03 334 134 144 134 144 134 144 134 144 134 145 134 144 134 144 136 144 145 134 144 145 134 144 145 134 144 136 144 145 134 145 136 144 145 134 144 136 144 145 134 144 136 144 145 134 144 136 143 145 136 143 143 134 144 130 143 136 143 136 143 143 143 143 143 143 143 143 143	$ \begin{array}{c ccccccccccccccccccccccccccccccccccc$	62B	2008	2008 rep		539 1264	- 12 - 12 - 12	5 164000			G 115355		3.17 50.36	1.67 1247.77	2.85	8.23 0.09			9 7.63	10.79	96.0	3.06 (1.16	0.47	0.44	0.30 0.59	2	20.055	0.58	2
0.08 0.06 1 55 25 <th2< th=""><th>$\begin{array}{c ccccccccccccccccccccccccccccccccccc$</th><th>52B</th><th>2008</th><th>2008 rep</th><th></th><th>591 1307</th><th>16</th><th>164000</th><th></th><th></th><th>0 123703</th><th></th><th>1.86 69.60</th><th>1621 1449.02</th><th>196</th><th>870</th><th></th><th></th><th>017 0</th><th>720 24</th><th>0.26</th><th>0.90</th><th>132</th><th>0.15</th><th>0.17</th><th>0.11 0.12</th><th>8:</th><th>18 0.24</th><th>0.54</th><th>3</th></th2<>	$\begin{array}{c ccccccccccccccccccccccccccccccccccc$	52B	2008	2008 rep		591 1307	16	164000			0 123703		1.86 69.60	1621 1449.02	196	870			017 0	720 24	0.26	0.90	132	0.15	0.17	0.11 0.12	8:	18 0.24	0.54	3
All All <th>$\begin{array}{cccccccccccccccccccccccccccccccccccc$</th> <th>62B</th> <th>2008</th> <th>2008 rep</th> <th></th> <th>386 1240</th> <th>6</th> <th>164000</th> <th></th> <th></th> <th>6 121459</th> <th></th> <th>3.10 60.41</th> <th>15.85 972.37</th> <th>0.44</th> <th>1</th> <th></th> <th></th> <th>225</th> <th>271</th> <th>120</th> <th>090 1970</th> <th>101 101</th> <th>18</th> <th>0.05</th> <th>50 500</th> <th>7 Z</th> <th>997</th> <th></th> <th>6</th>	$ \begin{array}{cccccccccccccccccccccccccccccccccccc$	62B	2008	2008 rep		386 1240	6	164000			6 121459		3.10 60.41	15.85 972.37	0.44	1			225	271	120	090 1970	101 101	18	0.05	50 500	7 Z	997		6
0:06 0:06 0:06 0:07 0:06 <th< th=""><th>D00 D000 <thd< th=""><th>52B</th><th>2006</th><th>dar soor</th><th></th><th>154 1206</th><th>8 F</th><th>5 164000</th><th></th><th></th><th>3 117710</th><th></th><th>1.66 28.90</th><th>0.86 535.97</th><th>0.96</th><th>0.22</th><th></th><th></th><th>7 4.02</th><th>4.91</th><th>0.38</th><th>104</th><th>0.42</th><th>1170</th><th>0.12</th><th>0.10 0.11</th><th>58</th><th>100</th><th>0.03</th><th>38</th></thd<></th></th<>	D00 D000 D000 <thd< th=""><th>52B</th><th>2006</th><th>dar soor</th><th></th><th>154 1206</th><th>8 F</th><th>5 164000</th><th></th><th></th><th>3 117710</th><th></th><th>1.66 28.90</th><th>0.86 535.97</th><th>0.96</th><th>0.22</th><th></th><th></th><th>7 4.02</th><th>4.91</th><th>0.38</th><th>104</th><th>0.42</th><th>1170</th><th>0.12</th><th>0.10 0.11</th><th>58</th><th>100</th><th>0.03</th><th>38</th></thd<>	52B	2006	dar soor		154 1206	8 F	5 164000			3 117710		1.66 28.90	0.86 535.97	0.96	0.22			7 4.02	4.91	0.38	104	0.42	1170	0.12	0.10 0.11	58	100	0.03	38
D08 D08 <thd08< th=""> <thd08< th=""> <thd08< th=""></thd08<></thd08<></thd08<>	2008 2008 2015 751 151 251 251 751 151 251<	52B	2008	2008 rep		0701 767	د بر م بر	5 Joe000			6 115466		2.31 25.00	2.79 803.83	0.37	0.25 0.04			3.82	4.47	0.33	0.92 0	0.09 0.43	0.12	0.06	100	ł	0.18	100	38
2008 2008 999 544 755 218 (24000 95 154 151 (2400 95 155 150 1529 039 454.0 11 18 369 154 75 156 165 67 153 153 150 155 05 155 153 153 153 155 150 155 151 155 150 155 151 155	D08 D08 <thd08< th=""> <thd08< th=""> <thd08< th=""></thd08<></thd08<></thd08<>	62B	2008	2008 rep		1321 222	- 102 - 102	164600			119584		2.75 56.77	1.89 1144.84	Į.	1			3 2.03	2.79	0.25	0.70 0	0.09 0.79	0.15	0.24	0.21 0.21	0.03 28.3	8 0.36	0.02	8
2008 2008 rg 97 124 1248 15 164000 15 22 2558 0593 059 452 219 12444 012 050 017 011 054 018 016 012 021 024 658 029 023 220 052 019 124 124 124 124 124 125 017 010 127 010 1	2008 2008 rpm 97 124 124-08 15 154000 15 22 2555 108255 059 200 452 21 124 14 10 21 24 10 21 11 11 11 11 11 11 11 11 11 11 11 11	152B	2008	2008 rep		1012 1214	38	164000			10201 0		また 907	230 123394	27.88	0.00			1 37.25	6136	6.37	28.48 6	6.68 5.43	6.10	5.29	3.29 3.50	0.60 23.5	5 0.67	2.81	20
2008 2008 rp 730 119 12440 34 164000 19 2 1662 10447 11 156 354 1144 45144 112 005 075 115 155 115 157 117 111 249 023 020 020 712 074 074 074 074 074 074 074 074 074 074	2008 2008 rp 730 119 134405 34 164000 19 2 1862 16541 156 30.54 114 451.44 012 006 072 015 552 557 466 0.57 107 011 0.49 0.03 0.02 0.06 579 0.14 0.02	62B	2008	2008 rep		124 1254	88	5 164000			8 108336		200 43.62	01014 020	100	1010 04/0			1.7	12.0	6.10	0.77	111 0.48	0.18	0.16	0.12 0.21	0.04 6.8	8 0.09	0.32	26
		628	2008	2008 rep		119 1284	05 25	4 164000			2 104947		1.56 30.94	1.14 451.44	012	500			140	166	35	20.00	CT10 CT10	1970	0.05	0.07	29.0	9 0.35		3

Appendix 2.6 continued

=	01.0	124	1216	335	195	88 H	80 ST 8	19 6	93 R	0.48 0.07 0.48	67 1	48 X	83	ខេត្តទ	(198)	444	223	22.23	328	98:23	- 5	8 4 5 9	ដូច្រភ	<u>.</u>	- 10 W V	20-1	م بر بر	50 G F		- + 0	0 - 0 -	000-	
Ē	0 1070	0.02 0		0.07					0.03 0.03 0.02 0.02		0	9999	33					8.70 38.5 3.04 0.5 0.24 0.0					2.31 0.5								0.02 0.06 0.02 0.07 0.10 0.12 0.10 0.07		
z	0.28 0.05 0.14	0.21 0.18 0.09	0.34	0.33	0.13	0.01	0.60 3.71 0.18	0.08	0.05	0.39 0.11 0.04	10.0	0.08	0.04	80'0	0.10	8 6 6 7 6 7 6 7 6 7 6 7 6 7 7 7 7 7 7 7	125	12221	0.87			0.02									6.516.8		151
đ	32.91 3.58 6.42	21.29 39.96 11.65	16.74							28.17 35.56 5.59			10.45 2.65 0.20	2.88	13.02	39.85 39.85 28.85 28.85	81.53 67.80	46.27 59.47 25.18	55.82 31.84 31.84	27.79 27.79 10.44	16.71	18.19 28.43 27.90	26.95 39.82 44.63	12.51 31.48 15.11	18.15	1828	18.92 60.81 84.36	 24 22 81 23 63 72	17.56	74.37 45.98 46.98	20.79 20.79	77.65 01.88 01.56 01.56 01.56	151 0
Eu o	0.03	02 20 0.05 18 0.03	~	039 8 88 8	10.048	49 0.07 10.08	03 0.00 55 0.13 17 0.02	0 0 0 0 0 0 0 0 0 0 0 0 0 0 0 0 0 0 0 0	000 1000 1200 1200	2 0.03 8 0.01 9 0.01	20 00 10 0000 10 00 10 00000000	8 0.08 4 0.08						0.04			\$ 0.14 0.09	0.059	0.15	0.36	1268	150	0.35	0.9 22,0 24,0 27,0	0.47 0.19 0.14 1	0.114	0.08	0.13 10 0.13 10	0.01 11.0
Ab Vb										0.10 0.22 0.03 0.08 0.21 0.19				0.15 1.0																0.53 0.39 0.86	0.0 0.0 0.10 0.10 0.10	081 073 0.80 0.80	0.60 0.41 5.91
2	0.03									0 0 0 0 10 0 0 0 0 0 0			0 0 0 0	2973 - 00	- 00 - 15 -		29.44 1 1 1 1 1 1 1 1 1 1 1 1 1 1 1 1 1 1	884; 8999	488: 61133	1928 192			24 0.10 24 0.10							জলবা		x0 ir- rr, oc	
8	0.03	0.13								000			0.15 0	198	121	0.4	958)	8 C O S 8 C O S	0 20 0 7 7 8 7) # 8 6			0.99 L							227	12 C C C C C C C C C C C C C C C C C C C	1233	60 90 90
Ea	0.43 0.28 0.34	0.27										980 581 500	920	200				•)												ន ្តនា	5555	25 2 9 9	ននា
Sm										0.08				0.14																	12222 12222 12222		
PN	0.86 0.97 0.91	0.47 1.39 1.10	3.52	112	13.67 2.74 1.80	153	<u>8</u> 28	0.86 2.94	0.90	819 819	0.85	3.17																			86 199 199 199		
2	0.34 0.35 0.37	0.16 0.47 0.43	1.01	1.80	3.63 0.79	0.87	0.41 1.82 0.43	888	550	488 888	0.28	670	0.06	0.37	0.05			-													040		
J	453 494 437	2 6 8 5 2 6 7 5	9.80	5.49	36.62 8.09 7.19	9.03	6.14 16.73 5.72	3.62 10.01	592	5.50 3.49	424 424 618	8.00 6.16 0.15	0.11 0.39	2.61 1.04 4.68	0.44 3.42 24.80																5.12 5.12 7.39 6.62 7.39 6.62 7.39 6.62 7.39 6.62 7.39 7.39 7.39 7.39 7.39 7.39 7.39 7.39		
La	3.52 4.19 3.34	1.86 4.14 4.28	625 3.45	077 077	26.10 5.50 5.40	629	10.04 4.15	3.15 6.66 3.51	3.08	404 533	3.83 3.83 4.98	5.62 3.18 0.06	0.07 0.23 0.52																		2 6 7 6 9 2 6 8 9 9 2 6 8 9 9		
Ba																	ż														10.01.01 20.01.01 20.01.01 20.01.01 20.010		
- ß	0.33	537 .	1.93	0.82	0.21 0.22 0.23 2	0.50 1	2.15	0.02 0.02 0.02 0.02 0.02 0.02 0.02 0.02	92.0	1997 - 19	1.03	2.97 1 5.57 (039																		12028 20088 20088		
R.	0.61 0.35 0.45																														2012 2012 2013 2013 2013 2013 2013 2013		
Mo		\$	2 0.11	. *3		0.12	100	1 0.12	** 10 -		0.10	10.0				0.22			0,44					0.24	0.24	0.22	510	Ĩ	00.0	8888	8888	8888	888
Zr	1 2 2											0.14 0.052		0.85	211																3.58 6		
Y	3 0.17 7 0.05	328	8.95	20.5	191	111	339	6.10	400	1935	19.9	9999			4 6 8 4 6 8						5.73 3.06 9.69	3.61	821 7.43 7.007	21.89 3.37 15.68	13.81 20.45 74.62	19.88 32.74 25.78	30.16 25.88 16.09	12.18	30.17 9.53 5.74	4.13 4.13 10.31	3.20	20.18 7.82 8.01	5.38 5.38 69.80
s	835.9 269.5 197.9	265.2 265.2	299.2 299.2 299.2	751.59	366.76 366.76 1000.43	933.52 1095.25	915.65	1066.44 1118.56 863.77	684.83 254.13 24.13	225.47	746.01	824.92 934.41 288.92	453.74 148.00 678.66	270.82 305.68 565.50	597.86 593.98 1829.69	1100.27 1558.60 1965.00	1417.70 987.12 987.12	1108.30 861.60 1208.85	1199.69 897.48 2184.11	433.45 486.14 567.28	482.93 295.12 402.76	423.77 360.77 664.13	455.13 429.75 305.76 402.65	1287.67 284.61 374.18	461.02 542.11 660.72	679.23 679.23 443.08	435.96 710.27 038.57	455.98	357.74 223.01 376.74	221.05 221.05 183.73 183.73	829.09 829.09 269.44 269.44	075.18 782.46 728.44	791.58
As	0.73	11.64	394	6.90	8 E E	11.91	16.87	3.59 7.10 5.81	2.27	999	5.11	3.59 2.44 2.44				30.97 43.38 110.70		27.47 19.99 37.76	12.73 21.28 151.28	50.97 9.23 25.82	2012 21 4 04 21 04	10.88 54.87 30.80	28.56 60.46 21.09 19.62	38.46 4.29 23.40	7.29 9.07 36.12	47.72 30.81 24.29	62.98 62.98 106.87	18.48	13.23 20.46 103.91	45.99 45.99 30.70	164.44 164.53 180.78	97.16 2 97.16 2	129.68 2
3	5 30.39 41.07 53.20										39.13	56.70 18.66 18.66	29.18 55.17 56.76	66.87 11.49 11.49	72.49 56.08 49.87	41.15 53.19 42.05	52.73 75.99 127.15	84.42 65.71 65.60	107.64 56.23 58.16	32.29 34.20 34.20	28.70 28.70	37.42 31.95 34.36	31.97 29.01 32.862	47.45 32.82 30.59	42.43 37.76 40.87	43 23 26 26 26 26	8 6 6 8 8 6 7 8 8 7 8	60.45	58 83 49 27	11.14 57.74 57.75 74.72 74.72	57.61 53.81 72.64	56.55 67.53 77.537	60.79
u2	8851	19.51	2 4 5 2 4 5 7 5	44	x 0 0 0 6 4 0 6 4	8 6 6 6 6 6	355	- 258 2.45 2.66 2.66 2.65 2.65 2.65 2.65 2.65 2.6	3.95	12.02	181		5 23 4 06	3.16			6.95 7.32 23.03	7.08 9.17 7.68	4.31 6.26 11.08	15.45 4.97 5.50	797 621 922	10.60 9.14	9.58 13.34 14.20 6.80	12.13 7.67 57.43	14.61 22.59 29.76	44.20 15.46 51.18	30.02 6.45 16.85	15.16	17.98 17.98 23.62	11.96 11.96 11.96 11.96	14.79 5	18.74 10.13 10.67	8.25
õ			5		0.0			4				3.94				3.66 24.83	1.21		120		0.64									882	0.63 16.12 0.00	0000	800
Fe	11976	87036	107068	10201	117830192	102233 96306 96306	113403	111581	117422 109457 93503	94259	93170	95281 95281 112489	100393	116695 110006 114558	111404 112993 93317	103330 127172 85216	105861 96770 108872	110901 122463 106909	100091 115876 105530	114121 127591 127195	117102 119610 117812	121314 119700 116939	12938 112933 108312 129388	88989 120373 117477	113668 109031 113699	94467 86674 94486	111.273 103993 100208 101.652	112339	10265	v ø ö ö	01 11 6	80 0 0 0	0.0
Mn	2054 1001 1172	1715	2135	3826 3275	1965 2961	3265 2837 1308	1685	5746 2315	2721 1470 3098	1213	1962	1813 1709 919	852 1773	1228	1447	1597 2818 2482	1780 1542 4399	1851 883 1371	1121 957 1388	1476 1045 2521	2301 894 1817	1468 3409 3409	1481 1709 1524 972	5380 1755 2310	1199 2724 3382	4117 2650 1807	1650 3962 4631 8157	1829	1734	1233 1816 2162	1505 1840 1624 2632	2220 2399 2255	2439
>	00 v t	3 S S S	€ KI 23	91 81	នួងគ	ស ន ទ	48:	7 ⁸⁸ 13	11 9 1	2558	24	55 75 7 5 57 7 5	8 F F	8 8 7)	330 1208	271 969 826	1223 607 847	738 213 434	1771 98 937	339 153 153	330	59 59 59 59 59 59	321 295	352 111 231	227 238 537	751 622 699	459 1106 867	510	28.8	265 F 58	987 910 349	371 475 360	372
ц	67 66 81 91																																
ę	4000 4000 4000	3000	0000	0000	2000	000	0000	2000	0000	000	000	8888	888										65000 65000 65000										
Ŭ	0 2 2 2	35 16 5 16	117 16 16	5 15 19 19 1	e	5 19 19 19 19 19	222	222 2	с н 2993	8 162 162	163	23 53 53 53 53 53 53 53 53	5 - 4 9 29 29 2	5.95 5.887 5.887	5 96 4 19 19 19	8 8 8 8 8 8	6 4 4 3 8 165 165 165	14 165 85 165 95 165	87 165 6 165	59 59 59 59 59 59 59 59 59 59		102102	2 C S 2 2 2 2 2 2 2 2 2 2 2 2 2 2 2 2 2 2 2	5 1620 1620	0000	5 1620 5 1620	~ 4 6 9 9 9 9 9 9 9 9 9	8 1620 6 1620	1029				
×	4 2 8 2	848	858	258	182	888	St 11 3	282	825	81:0	80	10 17	19=-	- 90 F	0 112	0 r n .	61 2000	0 m			4 2			- • N	4 [] 원 5		-	888	ţo				
IY	5 122447 6 117224 9 121569 3 117819	5 1359 5 1238	8 1233	1200	1206	1276	1202	12070	1961	13250	13015	11921	12297	12373	13854	12198 14319 13143	12095 12213 12392	11269 11240	11124	115080	118090	117202 117202 117651	121650	124476 121345 120821	122337	115/45	125426	119868	123434				
Mg	887.4										2.61	314	1555										1413 929 485										
Na		121	34 2294	37 843	12	300 33	77	8 8 161	6 8 5	38		2678 6 6	128	158 296	1106	685 695 685	285	314 247	89 43	92 II 2 3	129	14 55 55	2929 10	507 12 30	8811	282	8 1 8 1 8 1 8	116 116	2				
Year Collected Epi Type	8 8 8 8 8	ទួក្ខទ	ነያዋ	8 8 F	- B A	6 A P	6.6.6	+ A B-	886	556	9 0.	p. p. e. e	i p. o. (1 9. O. 1		6. R. C.	6. c. e	6.6.0	B. B. C	0.0.0	20-	6 C -		• •				_			-		
ected 1	2008 7 2008 7 2008 7 2008 7	2008 n 2008 n 2008 n	2008 n 2008 n	2008 1	2008 1	2008 1 1 2008	2008 n 2008 n 2008 n	2008 n 2008 n	2008 re 2008 re 2008 re	2008 re 2008 re 2008 re	2008 re 2008 re 2008 re	2008 rc 2008 rc 2008 rc 2008 rc 2008 rc	2008 re 2008 re	2008 re 2008 re 2008 re	2008 re 2006 re	2006 rs 2006	2006 m 2006 m 2006 m	2006 rej 2006 rej 2006 rej	2006 rej 2006 rej 2006 rej	2006 rej 2006 rej 2006 rej	2006 ref 2006 ref	2006 rep 2006 rep 2006 rep 2006 rep	2006 rep 2006 rep 2006 rep	2006 rep 2006 rep 2006 rep	2006 rep 2006 rep 2006 rep	2006 rep 2006 rep	2006 Tep 2006 Tep 2006 Tep 2006 Tep	2006 rep 2006 rep 2006 rep	2006 rep	2006 rep 2006 rep 2006 rep	2006 rep 2006 rep 2006 rep 2006 vein	2006 veir 2006 veir 2006 veir 2006 veir	006 veir 006 veir
'ear Coll																																	
	2008 2008 2008 2008	2008 2008	2008	5008 5008	2008	2008	2008 2008	2008	2008	2008 2008 2008	2008	2008 2008 2008	2008 2008 2008	2008 2008	2008	2008	2008	2008 2008	2008 2008	2008 2008	2008	2008	2008 2008 2008	5008 5008	2008	8000 8000	8008	2008 2008	2008	2006 2006	2006 2006 2006	900 000 000 000 000	006 006
Year Analyzed																									,								
ſ	<u>អ្</u> លាត្ត					• ••			• •• ··		_																						
Sample #	BA08GS052B BA08GS052B BA08GS052B BA08GS052B BA08GS052B	08GS054 08GS054 08GS054	08GS05	08CS054	08GS05-	08CS054	08CS054 08CS054 08CS054	08GS054	08GS054 08GS054	08CS054 08CS054 08CS054	08GS054 08GS054 08GS054	08CS056 18CS056 18CS056	08GS056 08GS056 08GS056	08GS056 08GS056 08GS055	08GS057 226	526	វត្តន	និតិតិត	888	56 S S S	88	និនិនន	8881	1551	; 6 5 5 5		566	555	522	888	353226 353226 353226 353226	5555	55
S.	a a a a	1 8 8 1 8 8	18 B	222	58 8 8	84 BA	8 8 8 8 8 8 8 8 8 8 8 8 8 8 8 8 8 8 8	A B B A	BAB	88 88 89 89	A B B B	A A A A	BA BA	BA BA	R S	8 S S S		8 8 8 I		355 355 355	3551	928 1928 928 1928 928 1928	58 19 19 19 19 19 19 19 19 19 19 19 19 19	255 444 444	814 18 14 18	418 8	418 4418 4418	2 2 2 2 2 4 4 4	8144 3532 3532	3532 3532 3532	2835 2835 2835	3532 3532 35322	3532. 3532.

Appendix 2.6 continued

D	0 0.12 0 0.12
ų.	8 0.03 6 6 0.03 6 6 0.03 6 0.03 0.03 6 0.03 0.03 6 0.03 0.03 6 0.03 0.03 6 0.03 0.03 6 0.03 0.03 6 0.03 0.03 6 0.03 0.03 6 0.03 0.03 6 0.03 0.03 6 0.03 0.03 7 0.04 0.04 8 0.04 0.04 9 0.05 0.04 9 0.05 0.04 9 0.05 0.04 9 0.04 0.04 9 0.05 0.04 9 0.05 0.04 9 0.05 0.04 9 0.05 0.04 9 0.05 0.04 0
a la	
Lu Pl	
Yb 1	0.00 0.00 <td< th=""></td<>
E.	
â	1.48 1.25 1.25 1.25 1.25 1.25 1.25 1.25 1.25
ß	1,122 3,542 3,068 1,20071
5	9. 2.2.3 (1995) 9. 2.2.3 (1995)
Sm	1 1.33 2 2.32,34 3 2.32,34 3 3.34,44 3
PN	(1994) (1994)
±	3.4.2.2.2.2.2.2.2.2.2.2.2.2.2.2.2.2.2.2.
చ	 10.33 10.34 10.35
La la	 5.1.1
Ba	1212 1212
ß	44.48 44
Sa	0.043 0.043 0.043 0.043 0.043 0.043 0.043 0.043 0.043 0.043 0.043 0.043 0.043 0.043 0.043 0.043 0.043 0.043 0.043 0.043 0.043 0.043 0.044 0.043 0.044 0.044 0.044 0.044 0.044 0.044 0.044 0.044 0.044 0.044 0.044 0.044 0.044 0.044 0.044 0.044 0.044 0.044 0.044 0.044 0.044 0.044 0.044 0.044 0.044 0.044 0.044 0.044 0.044 0.044 0.044 0.044 0.044 0.044 0.044 0.044 0.044 0.044 0.044
Zr Mo	17.32 0.00 17.32 0.00 17.32 0.00 17.32 0.00 17.32 0.00 17.32 0.00 18.32 0.00 19.32 0.00 19.32 0.00 19.32 0.00 19.32 0.00 19.33 0.00 19.33 0.00 19.33 0.00 19.33 0.00 19.33 0.00 19.35 0.00 19.35 0.00 19.35 0.00 19.35 0.00 19.35 0.00 19.35 0.00 19.35 0.00 19.35 0.00 19.35 0.00 19.35 0.00 19.35 0.00 19.35 0.00 19.35 0.00 19.35 0.00 19.35 0.00 19.35 0.00 </th
2	
Sr	
a As	A A
Zn Ga	8103 314 8104 314 8104 314 8104 314 8104 314 8104 314 8104 314
Ca	0.00 10.30 10.30 10.30 0.00 10.30 10.30 10.30 0.00 5.53 0.00 5.53 0.00 5.53 0.00 5.53 0.00 5.53 0.00 5.53 0.00 5.53 0.00 5.53 0.00 5.53 0.00 5.53 0.01 5.53 0.00 5.53 0.01 5.53 0.00 5.53 0.01 5.53 0.00 5.53 0.01 5.53 5.54 5.54 0.01 5.54 5.54 5.54 0.01 5.54 5.54 5.54 0.01 5.54 5.54 5.54 0.01 5.54 5.54 5.54 0.01 5.54 5.54 5.54 0.01 5.54 5.54 5.54 0.01 5.54 5.55 5.55 0.01 5.54 5.55 5.55 <
Fe	
Ma	1 2000 1 2001 1 2001 1 2001 1 2001 1 2001 1 2001 1 2001 1 2001 1 2001 1 2001 2 2001
A	
F	335 1166 791
J	202528 2005 2005
K	
N	
Mg	
Na	
be.	
Epi Ty	3006 vent 2006 vent <td< th=""></td<>
ollected	2000 2000 2000 2000 2000 2000 2000 200
Year Analyzed Year Collected Epi Type	
natyzed	2006 2006 2006 2006 2006 2006 2006 2006
Year A	
Sample #	3.850.7 3.8
1	

| 1h
0.09
0.42 | 86 1.11 2.92
88 0.00 1.02
88 0.00 1.02
38 0.00 1.02
38 0.53 2.98
38 0.53 2.98

 |

 |
 | | |
 | |

 |
 | 0.05 | 80.0 | 0.04 | 0.02
0.83
0.83
0.83
0.83
0.83
0.83
0.83
0.83
 | 90001 | 000000000000000000000000000000000000000 | 0.021 0.41
 | 0.13 0.13 0.05 0.05 0.05 0.05 | 80.0 | 0.00
0.00
0.00
0.00
0.00
0.00
0.00 |
--
--

--
--
--|--|--
--
--|--
--

--
--|---|--|---
--	--	---

Pb Bi 1.76 0.0 0.94 0.0	102 00 102 00 152 18 153 18 18 102 00 102 00 100 00 100 1	

 | 527 60
150 0.7
366 649
70 64

 |
 | | |
 | | 5.85 0.45
5.85 0.47
5.85 0.47
5.85 0.45
0.81
 |

 | | | |
 | | | 23.87 0.00
17.42 0.03
15.07 0.03
15.32 0.04
15.32 0.04
26.40 0.05
 | | 17.42 0.03
15.07 0.03
15.32 0.04
35.62 0.08 | 32.92 0.09
37.79 0.00
37.07 0.00
23.47 0.05 |
| Yb
0.20
1.03 | 855588

 | 0,00,000

 | 0.53 0.14
0.39 0.00
0.36 0.00
0.18 0.00
 | 0.24 0.06
0.63 0.11
0.73 0.12
0.40 0.03 | 1.55 0.20
0.48 0.09
0.40 0.05
1.67 0.22 | 1.21 0.20
4.56 0.68
1.81 0.25
5.05 0.73
 | 2.41 0.26
5.60 0.86
2.53 0.41
2.55 0.35 | 588 087
588 087
530 058
530 058
531 058
532 058
532 058
532 058
532 058
533 055
533 055
535
535
535
535
535
535
535
535
535
 | 59995

 | 0.03 | 0.03 | 0.62 | 88488
 | 67425 | 966668 | 126887
 | 10000 | 0.65 0.09
0.32 0.06
0.41 0.04 | 8899 |
| | 0.03
0.23
14
15
15
15
15
15
15
15
15
15
15
15
15
15

 |

 |
 | | |
 | |

 |
 | | | |
 | | |
 | | | 1.96
1.28
2.03
0.92 |
| |

 |

 |
 | | |
 | | 8.04
8.04
8.04
8.04
8.04
8.04
8.04
8.04

 | 13.29
8.42
8.78
8.78
 | 248
248
250
280
280
280
280
280
280
280
280
280
28 | 275885
275885 | 450
635
635
635 | 0.83
0.83
1.68
1.68
1.68
1.68
1.68
1.68
1.68
1.68
 | 181
181
181
181 | 5.9
1.9
2.5
2.5
2.5
2.5
2.5
2.5
2.5
2.5
2.5
2.5 | 2.31
0.89
5.96
5.96
5.96
 | 28.9 4 5 5 5 5 5 5 5 5 5 5 5 5 5 5 5 5 5 5 | 1.94
0.83
0.99
7.99 | 3.96
2.31
2.53
1.15 |
| | 0.70
0.70
20.04
6.09

 |

 |
 | | |
 | |

 |
 | | | |
 | | |
 | | | 4.46
2.03
1.90 |
| Sm Eu
0.55 0.52
1.18 0.32 | 0.88 0.23
0.56 0.14
0.53 0.44
17.19 4.14
4.77 1.53

 | 1.84 0.40
0.58 0.16
0.56 0.19
2.84 0.76
0.19
0.00
0.19

 | 0.00 0.53
0.00 1.05
0.31 0.25
0.39 0.30
 | 0.00 1.40 0.57 1.31 0.79 0.41 0.33 0.26 1.31 1.85 1.25 1.25 1.25 1.25 1.25 1.25 1.25 1.2 | 0.77 0.92
1.39 0.86
0.52 0.35
1.04 1.05 | 0.92 0.62
7.33 3.84
1.74 2.99
5.96 5.99
 | 14.88 1.83
17.36 5.25
4.56 2.95
2.81 3.21
581 3.21 | 1031 798
331 322
936 682
737 440

 | 535 223
536 223
537 233
538 233
539 233
54
54
54
55
55
55
55
55
55
55
55
55
55
 | 596 223
596 223
0.69 0.49
0.45 0.13
0.45 0.13 | 0.25 0.13 0.25 0.49 0.49 0.49 0.49 0.49 0.49 0.49 0.49 | 2.63 1.29
0.73 0.27
0.48 0.94 | 1.10 1.00
0.73 0.75
0.73 0.75
0.75 0.75 0.75
0.75 0.75 0.75
0.75 0.75 0.75 0.75
0.75 0.75 0.75 0.75 0.75 0.75 0.75 0.75
 | 9.27 6.77
9.27 6.77
9.45 7.35
0.75 5.22
0.75 5.22 | 834
135 237
366 338
366 338
368 238
368 238
368 338
368 238 | 3.41 2.09
3.20 2.70
1.34 1.19
1.80 1.70
7.85 3.43
7.85 3.43
 | 135 235
386 295
369 251
341 209 | 3.20 2.70
1.34 1.19
1.80 1.70
8.54 0.78 | 4.50 0.49
3.17 0.31
1.36 1.22
1.42 0.50 |
| Nd
3.25
2.12 | 2.36
1.77
35.55
9.30

 | 3.35
2.30
5.96
5.96

 | 1.86
6.32
1.97
 | 3.77
1.90
1.90 | 535
837
457 | 5.33
27.88
7.87
22.37
 | 95.44
88.96
10.42 | 35.29
35.17
35.17
35.17

 | 71.80
77.74
13.15
13.15
 | 182 | 101180 | 5 28
5 28
5 28
5 28
5 28
5 28
5 28
5 28 | 6 2 2 2 2 2 2 2 2 2 2 2 2 2 2 2 2 2 2 2
 | 2.62 1.02 | 323
536
327
327 | 4.30
5.97
6.71
8.75
0.18
 | 833
932
932
932
932
932
932
932
932
932
9 | 5.97
6.71
8.75
7.12 | 2.78
7.00
5.72 |
| | 0.039

 | 0 28
0 28
0 28
0 28
0 28

 | 30.00
 | 942997 | |
 | | 12 20 2 2 2 2 2 2 2 2 2 2 2 2 2 2 2 2 2

 |
 | | | |
 | | |
 | | | |
| |

 |

 |
 | | |
 | | 52.78
55.37
56.37
56.37
56.37

 |
 | | | |
 | | |
 | | | |
| |

 |

 |
 | | |
 | |

 |
 | | | |
 | | |
 | | | |
| |

 |

 |
 | | |
 | | 22.93

 |
 | | | |
 | | |
 | | | |
| |

 |

 |
 | | |
 | | 21232

 |
 | | | |
 | | |
 | | | |
| |

 |

 |
 | | |
 | | 899553

 |
 | | | |
 | | |
 | | | |
| Me
0.00 | 000000000000000000000000000000000000000

 | 888888

 | 000000000000000000000000000000000000000
 | 899999 | 0000 | 8888
 | 88888 | 25 0.00 7.02
25 0.00 8.39
26 0.00 5.47
26 0.00 5.35
26 0.00 5.35
26 0.00 5.05
26 0.00 5.05
27 0.00 5.05
26 0.00 5.05
27 0.00 5.05
20 0.
 | 0000

 | 8888 | 8 | 8 8 | 888888
 | 88888 | 88888 | 8888 |
 | 8 | 8888 |
| | 7.89 27
1.98 17
2.75 1.
2.75 1.
2.295 1.7
2.295 1.7

 |

 |
 | | |
 | |
15.07
15.07
15.07
15.07
15.05
15.05
15.05
15.05
15.05
15.05
15.05
15.05
15.05
15.05
15.05
15.05
15.05
15.05
15.05
15.05
15.05
15.05
15.05
15.05
15.05
15.05
15.05
15.05
15.05
15.05
15.05
15.05
15.05
15.05
15.05
15.05
15.05
15.05
15.05
15.05
15.05
15.05
15.05
15.05
15.05
15.05
15.05
15.05
15.05
15.05
15.05
15.05
15.05
15.05
15.05
15.05
15.05
15.05
15.05
15.05
15.05
15.05
15.05
15.05
15.05
15.05
15.05
15.05
15.05
15.05
15.05
15.05
15.05
15.05
15.05
15.05
15.05
15.05
15.05
15.05
15.05
15.05
15.05
15.05
15.05
15.05
15.05
15.05
15.05
15.05
15.05
15.05
15.05
15.05
15.05
15.05
15.05
15.05
15.05
15.05
15.05
15.05
15.05
15.05
15.05
15.05
15.05
15.05
15.05
15.05
15.05
15.05
15.05
15.05
15.05
15.05
15.05
15.05
15.05
15.05
15.05
15.05
15.05
15.05
15.05
15.05
15.05
15.05
15.05
15.05
15.05
15.05
15.05
15.05
15.05
15.05
15.05
15.05
15.05
15.05
15.05
15.05
15.05
15.05
15.05
15.05
15.05
15.05
15.05
15.05
15.05
15.05
15.05
15.05
15.05
15.05
15.05
15.05
15.05
15.05
15.05
15.05
15.05
15.05
15.05
15.05
15.05
15.05
15.05
15.05
15.05
15.05
15.05
15.05
15.05
15.05
15.05
15.05
15.05
15.05
15.05
15.05
15.05
15.05
15.05
15.05
15.05
15.05
15.05
15.05
15.05
15.05
15.05
15.05
15.05
15.05
15.05
15.05
15.05
15.05
15.05
15.05
15.05
15.05
15.05
15.05
15.05
15.05
15.05
15.05
15.05
15.05
15.05
15.05
15.05
15.05
15.05
15.05
15.05
15.05
15.05
15.05
15.05
15.05
15.05
15.05
15.05
15.05
15.05
15.05
15.05
15.05
15.05
15.05
15.05
15.05
15.05
15.05
15.05
15.05
15.05
15.05
15.05
15.05
15.05
15.05
15.05
15.05
15.05
15.05
15.05
15.05
15.05
15.05
15.05
15.05
15.05
15.05
15.05
15.05
15.05
15.05
15.05
15.05
15.05
15.05
15.05
15.05
15.05
15.05
15.05
15.05
15.05
15.05
15.05
15.05
15.05
15.05
15.05
15.05
15.05
15.05
15.05
15.05
15.05
15.05
15.05
15.05
15.05
15.05
15.05
15.05
15.05
15.05
15.05
15.05
15.05
15.05
15.05
15.05
15.05
15.05
15.05
15.05
15.05
15.05
15.05
15.05
15.05
15.05
15.05
15.05
15.05
15.05
15.05
15.05
15.05
15.05
15.05
15.05
15.05
15.05
15.05
15.05
15.05
15.05
15.05
15.05
15.05
15.05
15.05
15.05
15.05
15.05
15.05
15.05
15.05
15.05
15.05
15.05
15.05
 |
 | | | |
 | | |
 | | | |
 |
| |

 |

 |
 | | |
 | | 5 70.40
5 48.89
63.24
8 43.53
8 43.53
8 43.53

 |
 | | | |
 | | |
 | | | 55
6 6 8 9
7 6 9 8 |
| 8 5 |

 |

 | 5 2 5 5 7 7 5
 | 6 3 2 2 4 2 | 28863 | 3823
 | 86798 | 129321

 |
 | | | |
 | | | 263533
 | 846.22
793.63
834.99
622.51
852.26 | | |
| Cu Zn Ga As
0.00 7.82 28.70 2.10
0.00 461.38 20.18 16.82 | 0.00 6.69 10.31 7.26
0.00 8.98 21.23 12.76
0.00 18.57 18.20 18.34
0.00 30.69 43.77 25.79
0.00 10.17 18.02 14.18

 | 0.00 9.52 10.57 70.00
0.00 34.00 16.85 11.143
0.00 77.76 16.23 23.30
0.00 10.01 39.61 29.06

 | 0.00 0.00 73.53 0.00
0.00 14.12 31.11 23.61
0.00 6.18 45.58 10.80
1569.02 20.97 41.64 48.51
1569.02 20.97 41.64 48.51
1569.00 20.07 100 00
1200 1200 100 00
 | 0.00 16.15 82.45
0.00 3.58 32.45
0.00 9.86 48.95
0.00 0.00 82.94 | 0.00 5.13 54.63 8.55
3.40 2.72 73.66 8.05
0.00 8.67 63.58 15.04
0.00 3.10 8532 6.89 | 5.77
5.77
7.13
 | 8.77 34.13 15.21
8.13 58.02 16.40
7.70 49.99 7.19
9.54 59.04 6.52
17.74 63.41 7.74 | 0.00 12.05 64.53 7.74 1413.16
0.00 656 658 9 451 1376.25
0.00 01238 6665 739 1363.54
0.00 8.41 62.28 928 1638.91
0.00 8.41 62.28 928 1638.91
0.00 25.46 7.44 2020.68

 | 50.21 21.74 83.67
10.20 32.36 7.67
5.87 29.96 12.33
5.249 24.33 113.69
5.21.74 83.67
10.20 21.74 83.67
 | 2996 1233
41.59 1933
40.01 14.11
43.00 10.52 | 656 41.59 19.33
5.68 40.01 14.11
9.62 43.00 10.52
6.56 47.77 8.69
8.42 41.28 21.60 | 8.55 71.56 32.15
8.42 41.28 21.60
8.55 71.56 32.15
11.50 31.68 41.83 | 28.97 79.74
28.97 79.74
45.77 33.39
32.85 34.40
34.87 13.84
 | 17.08 31.72 51.69
11.42 36.88 17.14
16.68 40.19 25.17
12.88 32.08 41.10
15.28 52.89 16.89 | 15.83 64.43 23.13
21.18 46.90 24.45
18.77 36.73 12.16
27.21 45.33 25.45
21.40 35.97 14.30 | 2120 40.68 11.59
31.60 31.61 11.05
14.48 32.19 15.90
17.78 32.52 16.00
15.28 52.52 16.89
15.83 64.43 23.13
 | 21.18 46.90 24.45
18.77 36.73 12.16
21.21 35.73 12.16
21.40 35.97 14.30
21.40 35 91 14.30
21.20 40.68 11.59 | 31.60 31.61 11.05
14.48 32.19 15.90
17.78 32.52 16.00
13.27 45.09 42.04 | 23.73
23.73
13.60 |
| Cu Zn Ga As
0.00 7.82 28.70 2.10
0.00 461.38 20.18 16.82 | 6.69 10.31 7.26
8.98 21.23 12.76
18.57 18.20 18.34
30.69 43.77 25.79
10.17 18.02 14.18
10.17 18.02 14.18

 | 0.00 9.52 10.57 70.00
0.00 34.00 16.85 11.143
0.00 77.76 16.23 23.30
0.00 10.01 39.61 29.06

 | 0.00 0.00 73.53 0.00
0.00 14.12 31.11 23.61
0.00 6.18 45.58 10.80
1569.02 20.97 41.64 48.51
1569.02 20.97 41.64 48.51
1569.00 20.07 100 00
1200 1200 100 00
 | 0.00 16.15 82.45 13.06
0.00 358 39.49 9.30
0.00 9.86 48.95 20.87
0.00 0.00 82.94 10.14 | 0.00 5.13 54.63 8.55
3.40 2.72 73.66 8.05
0.00 8.67 63.58 15.04
0.00 3.10 8532 6.89 | 2./0 085.96 10.21
3.97 44.35 10.11
5.77 61.99 9.34
7.13 65.60 5.25
 | 8.77 34.13 15.21
8.13 58.02 16.40
7.70 49.99 7.19
9.54 59.04 6.52
17.74 63.41 7.74 | 12.05 64.53 7.74
6.63 65.89 4.51
11.28 66.65 7.89
8.41 65.228 9.28
6.36 51.64
7.44
23 24 9.35 119.69

 | 0.00 50.21 21.74 83.67
0.00 10.20 32.36 7.67
0.00 5.87 2996 12.33
22.49 24.33 113.69
22.49 24.33 113.69
22.49 24.33 113.69
22.49 24.33 113.69
 | 5.87 29.96 12.33
6.56 41.59 19.35
5.68 40.01 14.11
9.56 43.00 16.51
6.56 4777 8.69 | 656 41.59 1933
5.68 40.01 14.11
9.62 43.00 10.52
9.65 43.00 10.52
6.56 41.27 36.9 | 0.00 8.55 71.56 32.15
8.42 41.28 21.60
8.55 71.56 32.15
0.00 11.50 32.16
9.00 11.50 32.16
9.15 32.15
9.15 32.15 32.15
9.15 32.15 32.15
9.15 32.15
10.15 32. | 21.40
21.40
21.40
15.71
15.71
15.71
15.71
15.71
15.71
15.73
15.73
15.74
15.75
15.74
15.75
15.74
15.75
15.75
15.75
15.75
15.75
15.75
15.75
15.75
15.75
15.75
15.75
15.75
15.75
15.75
15.75
15.75
15.75
15.75
15.75
15.75
15.75
15.75
15.75
15.75
15.75
15.75
15.75
15.75
15.75
15.75
15.75
15.75
15.75
15.75
15.75
15.75
15.75
15.75
15.75
15.75
15.75
15.75
15.75
15.75
15.75
15.75
15.75
15.75
15.75
15.75
15.75
15.75
15.75
15.75
15.75
15.75
15.75
15.75
15.75
15.75
15.75
15.75
15.75
15.75
15.75
15.75
15.75
15.75
15.75
15.75
15.75
15.75
15.75
15.75
15.75
15.75
15.75
15.75
15.75
15.75
15.75
15.75
15.75
15.75
15.75
15.75
15.75
15.75
15.75
15.75
15.75
15.75
15.75
15.75
15.75
15.75
15.75
15.75
15.75
15.75
15.75
15.75
15.75
15.75
15.75
15.75
15.75
15.75
15.75
15.75
15.75
15.75
15.75
15.75
15.75
15.75
15.75
15.75
15.75
15.75
15.75
15.75
15.75
15.75
15.75
15.75
15.75
15.75
15.75
15.75
15.75
15.75
15.75
15.75
15.75
15.75
15.75
15.75
15.75
15.75
15.75
15.75
15.75
15.75
15.75
15.75
15.75
15.75
15.75
15.75
15.75
15.75
15.75
15.75
15.75
15.75
15.75
15.75
15.75
15.75
15.75
15.75
15.75
15.75
15.75
15.75
15.75
15.75
15.75
15.75
15.75
15.75
15.75
15.75
15.75
15.75
15.75
15.75
15.75
15.75
15.75
15.75
15.75
15.75
15.75
15.75
15.75
15.75
15.75
15.75
15.75
15.75
15.75
15.75
15.75
15.75
15.75
15.75
15.75
15.75
15.75
15.75
15.75
15.75
15.75
15.75
15.75
15.75
15.75
15.75
15.75
15.75
15.75
15.75
15.75
15.75
15.75
15.75
15.75
15.75
15.75
15.75
15.75
15.75
15.75
15.75
15.75
15.75
15.75
15.75
15.75
15.75
15.75
15.75
15.75
15.75
15.75
15.75
15.75
15.75
15.75
15.75
15.75
15.75
15.75
15.75
15.75
15.75
15.75
15.75
15.75
15.75
15.75
15.75
15.75
15.75
15.75
15.75
15.75
15.75
15.75
15.75
15.75
15.75
15.75
15.75
15.75
15.75
15.75
15.75
15.75
15.75
15.75
15.75
15.75
15.75
15.75
15.75
15.75
15.75
15.75
15.75
15.75
15.75
15.75
15.75
15.75
15.75
15.75
15.75
15.75
15.75
15.75
15.75
15.75
15.75
15.75
15.75
15.75
15.75
15.75
15.75
15.75
15.75
15.75
15.75
15.75
15.75
15.75
15.75
15.75
15.75
15.75
15.75
15.75
15.75
15.75
15.75
15.75
15.75
15.75
15.75
15.75
15.75
15.75
 | 17.08 31.72 51.69
11.42 36.88 17.14
16.68 40.19 25.17
12.88 32.08 41.10
15.28 52.89 16.89 | 0.00 15.83 64.43 23.13
0.00 21.18 46.90 24.45
0.00 18.77 36.73 12.16
0.00 27.21 45.33 25.45
0.00 21.40 35.97 14.30 | 2120 40.68 11.59
31.60 31.61 11.05
14.48 32.19 15.90
17.78 32.52 16.00
15.28 52.52 16.89
15.83 64.43 23.13 | 21.18 46.90
18.77 36.73
21.40 35.97
21.20 40.68
 | 31.60 31.61 11.05
14.48 32.19 15.90
17.78 32.52 16.00
0.00 15.27 45.09 42.04 | 0.00 20.67
0.00 20.67
0.00 23.73 |
| Fe Cu Zn Ga As
11 0.00 7.82 28.70 2.10
10 0.00 46138 20.18 16.82 | 3 0.00 669 1031 7.26
12 0.00 8.95 1031 7.26
9 0.00 8.857 18.00 8.34
9 0.00 30.69 43.77 25.79
13 0.00 10.17 8.02 14.18
13 0.00 10.17 8.02 14.18
13 0.00 10.17 8.02 14.18

 | 10 0.00 16.00 16.00 11.43
12 0.00 9.52 21.91 11.43
13 0.00 34.00 16.83 16.39
10 0.00 77.76 16.23 23.30
8 0.00 10.01 39.61 29.06

 | 11 0.00 0.00 73.53 0.00
9 0.00 14.12 31.11 23.61
11 0.00 6.18 45.38 10.80
9 1569.02 20.97 41.64 48.51
0 0.00 13.06 100 00 00 00 00 00 00 00 00 00 00 00 00
 | 10 0.00 1615 8245 13.06
10 0.00 358 39.49 9.30
10 0.00 9.86 48.95 20.87
11 0.00 0.00 82.94 10.14 | 10 0.00 5.13 54.63 8.55
11 3.40 2.72 73.66 8.05
10 0.00 8.67 63.58 15.04
10 0.00 3.10 8532 6.89 | 11 0.00 2.70 85.56 10.21
12 0.00 5.77 61.99 9.34
11 0.00 5.77 61.99 9.34
12 0.00 7.13 65.60 5.25
 | 11 0.00 8.77 34.13 15.21
12 0.00 8.13 58.02 16.40
11 0.00 7.70 49.99 7.19
12 0.00 9.34 59.04 6.52
11 0.00 17.34 54.1 754 | 12 0.00 12.05 64.53 7.74
11 0.00 6565 658 4.53
11 0.00 1138 66.65 7.89
12 0.00 8.41 62.28 9.28
12 0.00 8.41 62.28 9.28
17 0.00 5.246 51.64 7.44

 | 6 0.00 50.21 21.74 83.67
9 0.00 10.22.26 7.67
7 0.00 5.87 29.96 12.33
7 0.00 5.87 29.96 12.33
7 22.49 24.33 113.69
6 50.21 21.74 83.67
6 50.21 21.74 83.67
 | 7 5587 29966 1233
10 0.00 6.56 41.59 1933
13 0.00 5.58 40.01 14.11
13 0.00 9.58 40.01 14.11
13 0.00 9.55 43.00 10.52
13 0.00 9.55 43.00 10.52 | 10 655 4159 1933
13 558 40.01 14.11
13 95.2 43.00 10.52
13 65.6 47.77 8.69
11 0.00 84.2 41.32 21.60 | 9 0.00 8.55 71.56 32.15
11 8.42 41.28 21.60
8.55 71.56 32.15
11 0.00 11.50 31.68 41.83
11 0.00 11.50 31.68 41.83 | 10 0.00 1255 3459 2275
11 0.00 1251 46 259 7974
10 0.00 1571 4577 7974
10 0.00 1571 4577 3339
10 0.00 1253 2265 3440
11 0.90 1128 3450 138
 | 11 0.00 17.08 31.72 51.69 10 0.61 11.42 36.88 17.14 10 3.94 16.68 32.03 37.11 11 3.79 15.88 32.08 47.10 11 3.79 12.88 32.08 47.10 11 0.00 12.28 32.08 41.00 | 12 0.00 15.83 64.43 23.13
12 0.00 21.18 66.90 24.45
12 0.00 18.77 56.79 12.16
11 0.00 21.21 45.33 25.42
11 0.00 21.40 35.97 14.30 | 11 0.00 2120 068 1159
11 0.00 31.60 31.61 11.05
11 0.00 14.8 32.19 1590
11 0.00 1778 32.25 16.00
11 0.00 1778 32.29 16.89
12 15.38 56.43 23.15
 | 12 21.18 46.90
12 18.77 36.73
11 27.21 45.33
11 21.40 35.97
11 21.40 40.68 | 11 31.60 31.61 11.05
11 14.48 32.19 15.90
11 17.78 32.52 16.00
10 0.00 13.27 45.99 42.04 | 9 3.29 14.76
10 0.00 20.67
11 0.00 23.73
11 0.00 13.60 |
| Mn Fe Cu Zn Ga As 722 11 0.00 782 28.70 210 13399 10 0.00 461.38 20.18 16.82 | 9570 3 000 6.69 10.31 7.26 4226 12 0.00 8.98 21.23 12.76 3807 9 0.00 8.58 21.23 12.76 4151 9 0.00 36.6 43.77 25.79 4155 13 0.00 30.69 43.77 25.79 2805 13 0.00 13.66 43.77 25.79 2805 13 0.00 13.66 44.77 25.79

 | 2790 11 0.000 3420 11.037 4000 2170 11 0.00 34.00 16.85 16.39 2173 9 0.00 34.00 16.85 16.39 2723 19 10.00 74.00 16.85 16.39 2720 10 0.00 77.70 16.82 23.30 2820 10 0.00 77.71 23.30 1685 8 0.00 10.01 39.61 29.64

 | 5179 11 0.00 0.00 73.55 0.00
1116 19 0.00 14.12 31.11 23.61
1116 11 0.00 14.12 31.41 23.61
1063 0 15.69 02 30.97 41.64 45.51
1064 0 0.00 0.00 20.97 0.97 45.51
1064 0 0.00 0.00 0.00 0.00 0.00 0.00 0.00
 | 659 10 0.00 15.5 82.45 13.06 922 10 0.00 3.58 39.49 9.30 2140 10 0.00 3.58 39.49 9.30 2140 10 0.00 82.94 9.30 3155 11 0.00 93.64 9.30 | 851 10 0.00 5.13 54.63 8.55
2227 11 3.42 27 73.56 8.05
2228 10 0.00 8.67 63.81 55.04
2268 10 0.00 3.10 85.22 6.89 | 1696 12 0.00 2.70 8598 1021
1696 12 0.00 3.97 44-35 10.11
2212 11 0.00 5.77 61.99 9.34
1447 12 0.00 7.13 65.60 5.25
 | 2853 11 0.00 8.77 34.13 15.21
2026 12 0.00 8.13 78.21 16.40
2355 11 0.00 7.70 49.99 7.19
2101 12 0.00 9.34 59.04 652
2144 11 0.00 1734 644 7.32 | 1350 12 0.00 12.05 64.53 7.74 1591 11 0.00 64.55 55.9 4.51 254.5 11 0.00 11.86 66.55 55.9 4.51 172 12 0.00 11.86 66.55 7.84 7.84 172 12 0.00 8.41 62.38 9.28 7.84 1722 12 0.00 8.41 66.26 7.44 7.44 4556 7 0.00 25.45 9.24 7.44 7.44

 | 2777 6 0.00 50.21 21.34 85.67 3450 9 0.00 53.01 23.66 7.67 4677 7 0.00 5.87 29.66 1.3.3 4556 7 0.00 5.87 29.66 1.3.3 4577 7 0.00 5.87 29.45 13.63 4356 7 0.00 5.73 21.3.49 34.13.63 4357 6 5.03 21.3.4 35.64 35.67 4357 6 5.03 21.3.4 35.67 35.73 4367 6 5.03 21.74 35.67 36.75 4367 9 9.07 9.66 9.07 9.67
 | 4677 7 5.87 2956 12.33
3919 10 0.00 6.56 41.59 19.35
1056 13 0.00 5.68 40.01 14.11
1622 13 0.00 5.68 40.01 14.11
14.11 13 0.00 6.64 27.71 8.42 | 3919 10 6.55 41.59 19.33 1056 13 5.68 40.01 14.11 1622 13 5.68 40.01 14.11 1622 13 5.66 47.77 8.69 1401 13 0.00 6.56 47.77 8.69 1420 11 0.00 8.42 47.28 21.60 | 4459 9 0.00 8.55 71.56 32.15 4130 11 8.45 12.8 21.66 32.15 4130 11 8.45 71.36 32.15 31.68 1209 11 0.00 11.53 31.68 41.83 1209 11 0.00 11.53 31.68 41.83 | 2434 10 0.00 12.05 34.29 22.75
1905 11 0.000 12.05 34.29 72.75
2249 10 0.000 12.40 28.97 73.75
2249 10 0.000 15.71 42.77 33.39
1596 10 0.000 12.52 32.83 34.40
1506 11 0.99 11.38 34.87 13.84
 | 1488 11 0.00 17.08 31.72 51.69 1741 10 0.61 11.42 36.88 17.14 1879 10 3.54 16.68 40.19 25.17 1879 10 3.54 16.68 40.19 25.17 1252 11 3.79 12.88 20.88 4110 3331 11 0.00 15.28 25.09 16.89 | 5061 12 0.40 15.83 64.43 23.13 3031 12 0.00 13.18 46.90 24.45 3031 12 0.00 13.17 46.90 24.45 3031 12 0.00 13.17 45.90 24.45 3031 11 0.00 12.17 45.31 24.45 3039 11 0.00 17.21 45.33 25.45 3099 11 0.00 21.40 35.97 14.30 | 2972 11 0.00 21.20 40.68 11.35 11.3
 | 3031 12 21.18 46.90 2059 12 21.18 46.90 2059 12 21.21 45.33 3021 11 27.21 45.33 3099 11 21.40 46.34 21.0 40.68 11 21.20 | 2590 11 31.60 31.61 11.05 5174 11 14.48 32.31 15.90 4284 11 17.48 32.23 16.90 4053 10 0.00 13.27 45.99 42.94 | 4402 9 3.29 14.70
4687 10 0.00 20.67
1429 13 0.00 23.73
1771 11 0.00 13.60 |
| V Ma Fe Cu Zn Ga As 22 722 11 0.00 7.82 28.70 210 23 123 13399 10 0.00 46138 2018 1682 | 96 970 3 0.00 6.69 10.31 7.26 23 4226 12 0.00 8.98 21.21 1276 42 3807 9 0.00 8.98 21.21 1276 42 4151 9 0.00 8.04 31.71 2579 24 4151 9 0.00 30.64 41.77 2579 24 4151 9 0.00 30.64 41.77 2579 38 41.51 9 0.00 30.64 41.77 2579 38 41.51 9 0.00 30.64 41.77 2579 38 41.51 9 0.00 30.64 41.71 2577 5 38.00 10.71 38.77 44.74 54.74 54.74 6 30.00 10.00 10.64 10.46 54.74 54.74

 | 22 2190 12 0.000 952 1191 1145
23 3183 9 0.00 9420 1655 1639
665 220 10 0.00 7776 16.22 23.30
11 1685 8 0.00 10.01 9461 29.05

 | 140 5179 11 0.00 0.00 73.53 0.00 18 810 9 0.00 14.12 23.61 <td< td=""><td>457 669 10 0.00 15.15 87.45 13.06 72 922 10 0.00 3.58 39.49 9.30 80 2140 10 0.00 3.58 49.44 9.30 81 2140 10 0.00 82.64 49.34 9.30 82 3155 11 0.00 82.44 9.34 10.41</td><td>240 851 10 0.00 5.13 54.63 855
241 2297 11 3.40 2.72 73.65 8.05
479 922 10 0.00 8.67 63.58 15.04
405 2268 10 0.00 3.07 63.53 15.04
405 2268 10 0.00 3.07 63.23 15.04
405 2268 10 0.00 3.07 63.23 15.04
405 2268 10 0.00 3.07 63.23 15.04</td><td>243 2405 11 0.00 2./0 55/5 10.11
243 166 12 0.00 3.97 44.35 10.11
283 2212 11 0.00 5.77 61.99 9.34
461 1447 12 0.00 7.13 65.60 5.25</td><td>4187 2025 11 0.00 8.17 34.13 15.21
418 2026 12 0.00 8.13 58.02 16.40
261 2355 11 0.00 7.70 49.99 7.19
261 120 12 0.00 9.34 59.04 652
385 2144 11 0.00 1734 6.44 7.54</td><td>521 1330 12 0.00 12.05 64.53 77.4 410 1591 11 0.00 64.55 75.9 45.1 230 2345 11 0.00 12.86 65.6 55.9 45.1 519 118 11 0.00 12.8 66.5 7.44 519 1185 12 0.00 8.41 62.8 7.94 519 1185 12 0.00 8.41 62.65 7.94 341 43.65 7.00 2.65 51.64 7.44 7.44</td><td>2777 6 0.00 50.21 21.34 85.67 3450 9 0.00 53.01 23.66 7.67 4677 7 0.00 5.87 29.66 1.3.3 4556 7 0.00 5.87 29.66 1.3.3 4577 7 0.00 5.87 29.45 13.63 4356 7 0.00 5.73 21.3.49 34.13.63 4357 6 5.03 21.3.4 35.64 35.67 4357 6 5.03 21.3.4 35.67 35.73 4367 6 5.03 21.74 35.67 36.75 4367 9 9.07 9.66 9.07 9.67</td><td>4677 7 5.87 2956 12.33
3919 10 0.00 6.56 41.59 19.35
1056 13 0.00 5.68 40.01 14.11
1622 13 0.00 5.68 40.01 14.11
14.11 13 0.00 6.64 27.71 8.42</td><td>3919 10 6.55 41.59 19.33 1056 13 5.68 40.01 14.11 1622 13 5.68 40.01 14.11 1622 13 5.66 47.77 8.69 1401 13 0.00 6.56 47.77 8.69 1420 11 0.00 8.42 47.28 21.60</td><td>4459 9 0.00 8.55 71.56 32.15 4130 11 8.45 12.8 21.66 32.15 4130 11 8.45 71.36 32.15 31.68 1209 11 0.00 11.53 31.68 41.83 1209 11 0.00 11.53 31.68 41.83</td><td>2434 10 0.00 12.05 34.29 22.75
1905 11 0.000 12.05 34.29 72.75
2249 10 0.000 12.40 28.97 73.75
2249 10 0.000 15.71 42.77 33.39
1596 10 0.000 12.52 32.83 34.40
1506 11 0.99 11.38 34.87 13.84</td><td>1488 11 0.00 17.08 31.72 51.69 1741 10 0.61 11.42 36.88 17.14 1879 10 3.54 16.68 40.19 25.17 1879 10 3.54 16.68 40.19 25.17 1252 11 3.79 12.88 20.88 4110 3331 11 0.00 15.28 25.09 16.89</td><td>5061 12 0.40 15.83 64.43 23.13 3031 12 0.00 13.18 46.90 24.45 3031 12 0.00 13.17 46.90
 24.45 3031 12 0.00 13.17 45.90 24.45 3031 11 0.00 12.17 45.31 24.45 3039 11 0.00 17.21 45.33 25.45 3099 11 0.00 21.40 35.97 14.30</td><td>2972 11 0.00 21.20 40.68 11.35 11.3</td><td>3031 12 21.18 46.90 2059 12 21.18 46.90 2059 12 21.21 45.33 3021 11 27.21 45.33 3099 11 21.40 46.34 21.0 40.68 11 21.20</td><td>192 23300 11 31.60 31.61 11.05 162 53.4 11 14.48 31.61 15.90 162 53.4 11 14.48 31.91 15.90 162 53.4 11 14.78 32.29 15.90 151 4053 10 0.00 13.27 45.94 42.04</td><td>108 4402 9 5.29 14.70
118 458 120 0.00 20.67
117 1429 13 0.00 25.75
68 1771 11 0.00 13.60</td></td<> | 457 669 10 0.00 15.15 87.45 13.06 72 922 10 0.00 3.58 39.49 9.30 80 2140 10 0.00 3.58 49.44 9.30 81 2140 10 0.00 82.64 49.34 9.30 82 3155 11 0.00 82.44 9.34 10.41 | 240 851 10 0.00 5.13 54.63 855
241 2297 11 3.40 2.72 73.65 8.05
479 922 10 0.00 8.67 63.58 15.04
405 2268 10 0.00 3.07 63.53 15.04
405 2268 10 0.00 3.07 63.23 15.04
405 2268 10 0.00 3.07 63.23 15.04
405 2268 10 0.00 3.07 63.23 15.04 | 243 2405 11 0.00 2./0 55/5 10.11
243 166 12 0.00 3.97 44.35 10.11
283 2212 11 0.00 5.77 61.99 9.34
461 1447 12 0.00 7.13 65.60 5.25
 | 4187 2025 11 0.00 8.17 34.13 15.21
418 2026 12 0.00 8.13 58.02 16.40
261 2355 11 0.00 7.70 49.99 7.19
261 120 12 0.00 9.34 59.04 652
385 2144 11 0.00 1734 6.44 7.54 | 521 1330 12 0.00 12.05 64.53 77.4 410 1591 11 0.00 64.55 75.9 45.1 230 2345 11 0.00 12.86 65.6 55.9 45.1 519 118 11 0.00 12.8 66.5 7.44 519 1185 12 0.00 8.41 62.8 7.94 519 1185 12 0.00 8.41 62.65 7.94 341 43.65 7.00 2.65 51.64 7.44 7.44

 | 2777 6 0.00 50.21 21.34 85.67 3450 9 0.00 53.01 23.66 7.67 4677 7 0.00 5.87 29.66 1.3.3 4556 7 0.00 5.87 29.66 1.3.3 4577 7 0.00 5.87 29.45 13.63 4356 7 0.00 5.73 21.3.49 34.13.63 4357 6 5.03 21.3.4 35.64 35.67 4357 6 5.03 21.3.4 35.67 35.73 4367 6 5.03 21.74 35.67 36.75 4367 9 9.07 9.66 9.07 9.67
 | 4677 7 5.87 2956 12.33
3919 10 0.00 6.56 41.59 19.35
1056 13 0.00 5.68 40.01 14.11
1622 13 0.00 5.68 40.01 14.11
14.11 13 0.00 6.64 27.71 8.42 | 3919 10 6.55 41.59 19.33 1056 13 5.68 40.01 14.11 1622 13 5.68 40.01 14.11 1622 13 5.66 47.77 8.69 1401 13 0.00 6.56 47.77 8.69 1420 11 0.00 8.42 47.28 21.60 | 4459 9 0.00 8.55 71.56 32.15 4130 11 8.45 12.8 21.66 32.15 4130 11 8.45 71.36 32.15 31.68 1209 11 0.00 11.53 31.68 41.83 1209 11 0.00 11.53 31.68 41.83 | 2434 10 0.00 12.05 34.29 22.75
1905 11 0.000 12.05 34.29 72.75
2249 10 0.000 12.40 28.97 73.75
2249 10 0.000 15.71 42.77 33.39
1596 10 0.000 12.52 32.83 34.40
1506 11 0.99 11.38 34.87 13.84
 | 1488 11 0.00 17.08 31.72 51.69 1741 10 0.61 11.42 36.88 17.14 1879 10 3.54 16.68 40.19 25.17 1879 10 3.54 16.68 40.19 25.17 1252 11 3.79 12.88 20.88 4110 3331 11 0.00 15.28 25.09 16.89 | 5061 12 0.40 15.83 64.43 23.13 3031 12 0.00 13.18 46.90 24.45 3031 12 0.00 13.17 46.90 24.45 3031 12 0.00 13.17 45.90 24.45 3031 11 0.00 12.17 45.31 24.45 3039 11 0.00 17.21 45.33 25.45 3099 11 0.00 21.40 35.97 14.30 | 2972 11 0.00 21.20 40.68 11.35 11.3
 | 3031 12 21.18 46.90 2059 12 21.18 46.90 2059 12 21.21 45.33 3021 11 27.21 45.33 3099 11 21.40 46.34 21.0 40.68 11 21.20 | 192 23300 11 31.60 31.61 11.05 162 53.4 11 14.48 31.61 15.90 162 53.4 11 14.48 31.91 15.90 162 53.4 11 14.78 32.29 15.90 151 4053 10 0.00 13.27 45.94 42.04 | 108 4402 9 5.29 14.70
118 458 120 0.00 20.67
117 1429 13 0.00 25.75
68 1771 11 0.00 13.60 |
| Ti V Mn Fe Cu Zn Ga As 22 722 11 0.00 782 38.70 210 2299 128 13399 10 0.00 461.38 2018 6682 | 9570 3 000 6.69 10.31 7.26 4226 12 0.00 8.98 21.23 12.76 3807 9 0.00 8.58 21.23 12.76 4151 9 0.00 36.6 43.77 25.79 4155 13 0.00 30.69 43.77 25.79 2805 13 0.00 13.66 43.77 25.79 2805 13 0.00 13.66 44.77 25.79

 | 22 2190 12 0.000 952 1191 1145
23 3183 9 0.00 9420 1655 1639
665 220 10 0.00 7776 16.22 23.30
11 1685 8 0.00 10.01 9461 29.05

 | 140 5179 11 0.00 0.00 73.53 0.00 18 810 9 0.00 14.12 23.61 <td< td=""><td>457 669 10 0.00 15.15 87.24 13.06 72 922 10 0.00 3.58 39.49 9.30 80 2140 10 0.00 3.58 49.44 9.30 81 2140 10 0.00 82.64 49.34 9.30 82 3155 11 0.00 82.44 9.34 10.41</td><td>240 851 10 0.00 5.13 54.63 855
241 2297 11 3.40 2.72 73.65 8.05
479 922 10 0.00 8.67 63.58 15.04
405 2268 10 0.00 3.07 63.53 15.04
405 2268 10 0.00 3.07 63.23 15.04
405 2268 10 0.00 3.07 63.23 15.04
405 2268 10 0.00 3.07 63.23 15.04</td><td>243 2405 11 0.00 2./0 55/5 10.11
243 166 12 0.00 3.97 44.35 10.11
283 2212 11 0.00 5.77 61.99 9.34
461 1447 12 0.00 7.13 65.60 5.25</td><td>4187 2025 11 0.00 8.17 34.13 15.21
418 2026 12 0.00 8.13 58.02 16.40
261 2355 11 0.00 7.70 49.99 7.19
261 120 12 0.00 9.34 59.04 652
385 2144 11 0.00 1734 6.44 7.54</td><td>521 1330 12 0.00 12.05 64.53 77.4 410 1591 11 0.00 64.55 75.9 45.1 230 2345 11 0.00 12.86 65.6 55.9 45.1 519 118 11 0.00 12.8 66.5 7.44 519 1185 12 0.00 8.41 62.8 7.94 519 1185 12 0.00 8.41 62.65 7.94 341 43.65 7.00 2.65 51.64 7.44 7.44</td><td>239 2777 5 0.00 0.201 21.3.8 8.6.7 233 3450 9 0.00 10.32 3.2.6 7.8 234 9 0.00 10.32 3.2.6 7.8 7.8 234 457 7 0.00 10.32 3.2.6 7.8 1.3 1.3 1.4 1.5 2.2.4 1.3 1.3 1.4 1.3 1.3 1.4 1.5 2.4 1.3 1.3 1.4</td><td>307 4677 7 5.87 2096 1233
156 3019 0 0.00 568 41.29 1933
7 1056 13 0 0.00 568 41.2011 14.11
153 1622 13 0.00 568 42.010 1022
156 1401 13 0.00 552 43.00 1022</td><td>156 3919 10 556 41.59 1933 17 1056 13 558 40.10 14.11 15 162.2 13 56.8 40.00 14.11 155 162.2 13 56.8 40.00 14.11 155 162.2 13 9.62 45.00 10.24 156 14.01 13 0.65 47.2 12.82 16.01 156 14.01 13 0.05 44.24 12.82 16.00</td><td>1321 4459 9 0.00 8.55 71.56 32.15 156 4430 11 8.45 4130 11 8.45 21.60 131 4490 9 8.45 14.65 21.60 11 8.45 21.65 21.60 132 4490 9 8.45 11.60 11.60 4.48 4.48 4.48 4.48 4.48 4.48 4.48 4.48 4.44
 4.44 4.44</td><td>2434 10 0.00 12.05 34.29 22.75
1905 11 0.000 12.05 34.29 72.75
2249 10 0.000 12.40 28.97 73.75
2249 10 0.000 15.71 42.77 33.39
1596 10 0.000 12.52 32.83 34.40
1506 11 0.99 11.38 34.87 13.84</td><td>1488 11 0.00 17.08 31.72 51.69 1741 10 0.61 11.42 36.88 17.14 1879 10 3.54 16.68 40.19 25.17 1879 10 3.54 16.68 40.19 25.17 1252 11 3.79 12.88 20.88 4110 3331 11 0.00 15.28 25.09 16.89</td><td>5061 12 0.40 15.83 64.43 23.13 3031 12 0.00 13.18 46.90 24.45 3031 12 0.00 13.17 46.90 24.45 3031 12 0.00 13.17 45.90 24.45 3031 11 0.00 12.17 45.31 24.45 3039 11 0.00 17.21 45.33 25.45 3099 11 0.00 21.40 35.97 14.30</td><td>Z/Z 200 11 000 3160 41159
192 2390 11 000 3160 3161 1150
193 4734 11 000 1738 2225 160
195 4254 11 000 1738 2225 1650
197 301 11 000 1738 2239 1659
197 506 12 150 150 150 150 150 150 150
197 506 12 150 150 150 150 150 150 150 150</td><td>150 2031 12 2.118 4650
206 203 12 2.118 4650
312 3821 11 2.121 4533
312 3821 11 2.143 4537
274 377 11 2.140 4056</td><td>122 2390 11 3160 31.61 11.05
109 3174 11 14.48 32.19 15.90
162 4284 11 17.78 25.25 15.00
459 151 4053 10 0.00 13.27 45.09 42.04</td><td>108 4402 9 5.29 14.70
117 1429 13 0.00 25.67
117 1429 13 0.00 25.75
68 1771 11 0.00 13.60</td></td<> | 457 669 10 0.00 15.15 87.24 13.06 72 922 10 0.00 3.58 39.49 9.30 80 2140 10 0.00 3.58 49.44 9.30 81 2140 10 0.00 82.64 49.34 9.30 82 3155 11 0.00 82.44 9.34 10.41 | 240 851 10 0.00 5.13 54.63 855
241 2297 11 3.40 2.72 73.65 8.05
479 922 10 0.00 8.67 63.58 15.04
405 2268 10 0.00 3.07 63.53 15.04
405 2268 10 0.00 3.07 63.23 15.04
405 2268 10 0.00 3.07 63.23 15.04
405 2268 10 0.00 3.07 63.23 15.04 | 243 2405 11 0.00 2./0 55/5 10.11
243 166 12 0.00 3.97 44.35 10.11
283 2212 11 0.00 5.77 61.99 9.34
461 1447 12 0.00 7.13 65.60 5.25
 | 4187 2025 11 0.00 8.17 34.13 15.21
418 2026 12 0.00 8.13 58.02 16.40
261 2355 11 0.00 7.70 49.99 7.19
261 120 12 0.00 9.34 59.04 652
385 2144 11 0.00 1734 6.44 7.54 | 521 1330 12 0.00 12.05 64.53 77.4 410 1591 11 0.00 64.55 75.9 45.1 230 2345 11 0.00 12.86 65.6 55.9 45.1 519 118 11 0.00 12.8 66.5 7.44 519 1185 12 0.00 8.41 62.8 7.94 519 1185 12 0.00 8.41 62.65 7.94 341 43.65 7.00 2.65 51.64 7.44 7.44

 | 239 2777 5 0.00 0.201 21.3.8 8.6.7 233 3450 9 0.00 10.32 3.2.6 7.8 234 9 0.00 10.32 3.2.6 7.8 7.8 234 457 7 0.00 10.32 3.2.6 7.8 1.3 1.3 1.4 1.5 2.2.4 1.3 1.3 1.4 1.3 1.3 1.4 1.5 2.4 1.3 1.3 1.4
 | 307 4677 7 5.87 2096 1233
156 3019 0 0.00 568 41.29 1933
7 1056 13 0 0.00 568 41.2011 14.11
153 1622 13 0.00 568 42.010 1022
156 1401 13 0.00 552 43.00 1022 | 156 3919 10 556 41.59 1933 17 1056 13 558 40.10 14.11 15 162.2 13 56.8 40.00 14.11 155 162.2 13 56.8 40.00 14.11 155 162.2 13 9.62 45.00 10.24 156 14.01 13 0.65 47.2 12.82 16.01 156 14.01 13 0.05 44.24 12.82 16.00 | 1321 4459 9 0.00 8.55 71.56 32.15 156 4430 11 8.45 4130 11 8.45 21.60 131 4490 9 8.45 14.65 21.60 11 8.45 21.65 21.60 132 4490 9 8.45 11.60 11.60 4.48 4.48 4.48 4.48 4.48 4.48 4.48 4.48 4.44 | 2434 10 0.00 12.05 34.29 22.75
1905 11 0.000 12.05 34.29 72.75
2249 10 0.000 12.40 28.97 73.75
2249 10 0.000 15.71 42.77 33.39
1596 10 0.000 12.52 32.83 34.40
1506 11 0.99 11.38 34.87 13.84
 | 1488 11 0.00 17.08 31.72 51.69 1741 10 0.61 11.42 36.88 17.14 1879 10 3.54 16.68 40.19 25.17 1879 10 3.54 16.68 40.19 25.17 1252 11 3.79 12.88 20.88 4110 3331 11 0.00 15.28 25.09 16.89 | 5061 12 0.40 15.83 64.43 23.13 3031 12 0.00 13.18 46.90 24.45 3031 12 0.00 13.17 46.90 24.45 3031 12 0.00 13.17 45.90 24.45 3031 11 0.00 12.17 45.31 24.45 3039 11 0.00 17.21 45.33 25.45 3099 11 0.00 21.40 35.97 14.30 | Z/Z 200 11 000 3160 41159
192 2390 11 000 3160 3161 1150
193 4734 11 000 1738 2225 160
195 4254 11 000 1738 2225 1650
197 301 11 000 1738 2239 1659
197 506 12 150 150 150 150 150 150 150
197 506 12 150 150 150 150 150 150 150 150
 | 150 2031 12 2.118 4650
206 203 12 2.118 4650
312 3821 11 2.121 4533
312 3821 11 2.143 4537
274 377 11 2.140 4056 | 122 2390 11 3160 31.61 11.05
109 3174 11 14.48 32.19 15.90
162 4284 11 17.78 25.25 15.00
459 151 4053 10 0.00 13.27 45.09 42.04 | 108 4402 9 5.29 14.70
117 1429 13 0.00 25.67
117 1429 13 0.00 25.75
68 1771 11 0.00 13.60 |
| Al K Ca Ti V Ma Fe Ca Za Ga As
22 722 11 000 782 3870 210
2299 128 13599 10 000 6738 2370 210
2299 128 13599 10 000 66138 2018 1682 | 96 970 3 0.00 6.69 10.31 7.26 23 4226 12 0.00 8.98 21.21 1276 42 3807 9 0.00 8.98 21.21 1276 42 4151 9 0.00 8.04 31.71 2579 24 4151 9 0.00 30.64 41.77 2579 24 4151 9 0.00 30.64 41.77 2579 38 41.51 9 0.00 30.64 41.77 2579 38 41.51 9 0.00 30.64 41.77 2579 38 41.51 9 0.00 30.64 41.71 2577 5 38.00 10.71 38.77 44.74 54.74 54.74 6 30.00 10.00 10.64 10.46 54.74 54.74

 | 22 2190 12 0.000 952 1191 1145
23 3183 9 0.00 9420 1655 1639
665 220 10 0.00 7776 16.22 23.30
11 1685 8 0.00 10.01 9461 29.05

 | 140 5179 11 0.00 0.00 73.53 0.00 18 810 9 0.00 14.12 23.61 <td< th=""><th>457 669 10 0.00 15.15 87.24 13.06 72 922 10 0.00 3.58 39.49 9.30 80 2140 10 0.00 3.58 49.44 9.30 81 2140 10 0.00 82.64 49.34 9.30 82 3155 11 0.00 82.44 9.34 10.41</th><th>240 851 10 0.00 5.13 54.63 855
241 2297 11 3.40 2.72 73.65 8.05
479 922 10 0.00 8.67 63.58 15.04
405 2268 10 0.00 3.07 63.53 15.04
405 2268 10 0.00 3.07 63.23 15.04
405 2268 10 0.00 3.07 63.23 15.04
405 2268 10 0.00 3.07 63.23 15.04</th><th>243 2405 11 0.00 2./0 55/5 10.11
243 166 12 0.00 3.97 44.35 10.11
283 2212 11 0.00 5.77 61.99 9.34
461 1447 12 0.00 7.13 65.60 5.25</th><th>4187 2025 11 0.00 8.17 34.13 15.21
418 2026 12 0.00 8.13 58.02 16.40
261 2355 11 0.00 7.70 49.99 7.19
261 120 12 0.00 9.34 59.04 652
385 2144 11 0.00 1734 6.44 7.54</th><th>521 1330 12 0.00 12.05 64.53 77.4 410 1591 11 0.00 64.55 75.9 45.1 230 2345 11 0.00 12.86 65.6 55.9 45.1 519 118 11 0.00 12.8 66.5 7.44 519 1185 12 0.00 8.41 62.8 7.94 519 1185 12 0.00 8.41 62.65 7.94 341 43.65 7.00 2.65 51.64 7.44 7.44</th><th>2777 6 0.00 50.21 21.34 85.67 3450 9 0.00 50.30 23.6 7.67 4677 7 0.00 5.87 29.66 1.33 4556 7 0.00 5.87 29.66 1.33 4577 7 0.00 5.87 29.45 21.33 13.65 4356 7 0.00 5.87 29.46 23.43 13.63 4357 6 5.07 21.49 24.33 13.63 4357 6 5.07 21.24 24.33 13.63 4367 6 5.07 21.24 24.54 13.63 4367 6 5.07 21.74 85.67</th><th>307 4677 7 5.87 2096 1233
156 3019 0 0.00 568 41.29 1933
7 1056 13 0 0.00 568 41.2011 14.11
153 1622 13 0.00 568 42.010 1022
156 1401 13 0.00 552 43.00 1022</th><th>3919 10 6.55 41.59 19.33 1056 13 5.68 40.01 14.11 1622 13 5.68 40.01 14.11 1622 13 5.66 47.77 8.69 1401 13 0.00 6.56 47.77 8.69 1420 11 0.00 8.42 47.28 21.60</th><th>4459 9 0.00 8.55 71.56 32.15 4130 11 8.45 12.8 21.66 32.15 4130 11 8.45 71.36 32.15 31.68 1209 11 0.00 11.53 31.68 41.83 1209 11 0.00 11.53 31.68 41.83</th><th>2434 10 0.00 12.05 34.29 22.75
1905 11 0.000 12.05 34.29 72.75
2249 10 0.000 12.40 28.97 73.75
2249 10 0.000 15.71 42.77 33.39
1596 10 0.000 12.52 32.83 34.40
1506 11 0.99 11.38 34.87 13.84</th><th>1488 11 0.00 17.08 31.72 51.69 1741 10 0.61 11.42 36.88 17.14 1879 10 3.54 16.68 40.19 25.17 1879 10 3.54 16.68 40.19 25.17 1252 11 3.79 12.88 20.88 4110 3331 11 0.00 15.28 25.09 16.89</th><th>5061 12 0.40 15.83 64.43 23.13 3031 12 0.00 13.18 46.90 24.45 3031 12 0.00
13.17 46.90 24.45 3031 12 0.00 13.17 45.90 24.45 3031 11 0.00 12.17 45.31 24.45 3039 11 0.00 17.21 45.33 25.45 3099 11 0.00 21.40 35.97 14.30</th><th>Z/Z 200 11 000 3160 41159
192 2390 11 000 3160 3161 1150
193 4734 11 000 1738 2225 160
195 4254 11 000 1738 2225 1650
197 301 11 000 1738 2239 1659
197 506 12 150 150 150 150 150 150 150
197 506 12 150 150 150 150 150 150 150 150</th><th>3031 12 21.18 46.90 2059 12 21.18 46.90 2059 12 21.21 45.33 3021 11 27.21 45.33 3099 11 21.40 46.34 21.0 40.68 11 21.20</th><th>122 2390 11 3160 31.61 11.05
109 3174 11 14.48 32.19 15.90
162 4284 11 17.78 25.25 15.00
459 151 4053 10 0.00 13.27 45.09 42.04</th><th>108 4402 9 5.29 14.70
118 452 10 0.00 20.67
117 1429 13 0.00 23.75
68 1771 11 0.00 13.60</th></td<> | 457 669 10 0.00 15.15 87.24 13.06 72 922 10 0.00 3.58 39.49 9.30 80 2140 10 0.00 3.58 49.44 9.30 81 2140 10 0.00 82.64 49.34 9.30 82 3155 11 0.00 82.44 9.34 10.41 | 240 851 10 0.00 5.13 54.63 855
241 2297 11 3.40 2.72 73.65 8.05
479 922 10 0.00 8.67 63.58 15.04
405 2268 10 0.00 3.07 63.53 15.04
405 2268 10 0.00 3.07 63.23 15.04
405 2268 10 0.00 3.07 63.23 15.04
405 2268 10 0.00 3.07 63.23 15.04 | 243 2405 11 0.00 2./0 55/5 10.11
243 166 12 0.00 3.97 44.35 10.11
283 2212 11 0.00 5.77 61.99 9.34
461 1447 12 0.00 7.13 65.60 5.25
 | 4187 2025 11 0.00 8.17 34.13 15.21
418 2026 12 0.00 8.13 58.02 16.40
261 2355 11 0.00 7.70 49.99 7.19
261 120 12 0.00 9.34 59.04 652
385 2144 11 0.00 1734 6.44 7.54 | 521 1330 12 0.00 12.05 64.53 77.4 410 1591 11 0.00 64.55 75.9 45.1 230 2345 11 0.00 12.86 65.6 55.9 45.1 519 118 11 0.00 12.8 66.5 7.44 519 1185 12 0.00 8.41 62.8 7.94 519 1185 12 0.00 8.41 62.65 7.94 341 43.65 7.00 2.65 51.64 7.44 7.44

 | 2777 6 0.00 50.21 21.34 85.67 3450 9 0.00 50.30 23.6 7.67 4677 7 0.00 5.87 29.66 1.33 4556 7 0.00 5.87 29.66 1.33 4577 7 0.00 5.87 29.45 21.33 13.65 4356 7 0.00 5.87 29.46 23.43 13.63 4357 6 5.07 21.49 24.33 13.63 4357 6 5.07 21.24 24.33 13.63 4367 6 5.07 21.24 24.54 13.63 4367 6 5.07 21.74 85.67
 | 307 4677 7 5.87 2096 1233
156 3019 0 0.00 568 41.29 1933
7 1056 13 0 0.00 568 41.2011 14.11
153 1622 13 0.00 568 42.010 1022
156 1401 13 0.00 552 43.00 1022 | 3919 10 6.55 41.59 19.33 1056 13 5.68 40.01 14.11 1622 13 5.68 40.01 14.11 1622 13 5.66 47.77 8.69 1401 13 0.00 6.56 47.77 8.69 1420 11 0.00 8.42 47.28 21.60 | 4459 9 0.00 8.55 71.56 32.15 4130 11 8.45 12.8 21.66 32.15 4130 11 8.45 71.36 32.15 31.68 1209 11 0.00 11.53 31.68 41.83 1209 11 0.00 11.53 31.68 41.83 | 2434 10 0.00 12.05 34.29 22.75
1905 11 0.000 12.05 34.29 72.75
2249 10 0.000 12.40 28.97 73.75
2249 10 0.000 15.71 42.77 33.39
1596 10 0.000 12.52 32.83 34.40
1506 11 0.99 11.38 34.87 13.84
 | 1488 11 0.00 17.08 31.72 51.69 1741 10 0.61 11.42 36.88 17.14 1879 10 3.54 16.68 40.19 25.17 1879 10 3.54 16.68 40.19 25.17 1252 11 3.79 12.88 20.88 4110 3331 11 0.00 15.28 25.09 16.89 | 5061 12 0.40 15.83 64.43 23.13 3031 12 0.00 13.18 46.90 24.45 3031 12 0.00 13.17 46.90 24.45 3031 12 0.00 13.17 45.90 24.45 3031 11 0.00 12.17 45.31 24.45 3039 11 0.00 17.21 45.33 25.45 3099 11 0.00 21.40 35.97 14.30 | Z/Z 200 11 000 3160 41159
192 2390 11 000 3160 3161 1150
193 4734 11 000 1738 2225 160
195 4254 11 000 1738 2225 1650
197 301 11 000 1738 2239 1659
197 506 12 150 150 150 150 150 150 150
197 506 12 150 150 150 150 150 150 150 150
 | 3031 12 21.18 46.90 2059 12 21.18 46.90 2059 12 21.21 45.33 3021 11 27.21 45.33 3099 11 21.40 46.34 21.0 40.68 11 21.20 | 122 2390 11 3160 31.61 11.05
109 3174 11 14.48 32.19 15.90
162 4284 11 17.78 25.25 15.00
459 151 4053 10 0.00 13.27 45.09 42.04 | 108 4402 9 5.29 14.70
118 452 10 0.00 20.67
117 1429 13 0.00 23.75
68 1771 11 0.00 13.60 |
| K Ca Ti V Mn Fe Cu Za Ga As
2299 12 1229 11 0.00 782 28,70 2.10
2299 13 13399 10 0.00 45138 20,18 1682
2000 45138 20,18 1682 | 96 970 3 0.00 6.69 10.31 7.26 23 4226 12 0.00 8.98 21.21 1276 42 3807 9 0.00 8.98 21.21 1276 42 4151 9 0.00 8.04 31.71 2579 24 4151 9 0.00 30.69 43.71 2579 24 4151 9 0.00 30.69 43.71 2579 38 4155 13 0.00 10.71 18.02 14.18 57 38.00 10.17 18.02 14.18 26.7 14.18 57 38.00 10.00 10.64 14.00 14.18 26.8 14.18 26.8 14.18 26.8 14.18 26.8 14.18 26.8 14.18 26.8 14.18 26.8 14.18 26.8 14.18 26.8 26.8 26.8 26.8 26.8 26.8 26.8 26.8

 | 22 2190 12 0.000 952 1191 1145
23 3183 9 0.00 9420 1655 1639
665 220 10 0.00 7776 16.22 23.30
11 1685 8 0.00 10.01 9461 29.05

 | 140 5179 11 0.00 0.00 73.53 0.00 18 810 9 0.00 14.12 23.61 <td< td=""><td>457 669 10 0.00 15.15 87.24 13.06 72 922 10 0.00 3.58 39.49 9.30 80 2140 10 0.00 3.58 49.44 9.30 81 2140 10 0.00 82.64 49.34 9.30 82 3155 11 0.00 82.44 9.34 10.41</td><td>240 851 10 0.00 5.13 54.63 855
241 2297 11 3.40 2.72 73.65 8.05
479 922 10 0.00 8.67 63.58 15.04
405 2268 10 0.00 3.07 63.53 15.04
405 2268 10 0.00 3.07 63.23 15.04
405 2268 10 0.00 3.07 63.23 15.04
405 2268 10 0.00 3.07 63.23 15.04</td><td>243 2405 11 0.00 2./0 55/5 10.11
243 166 12 0.00 3.97 44.35 10.11
283 2212 11 0.00 5.77 61.99 9.34
461 1447 12 0.00 7.13 65.60 5.25</td><td>4187 2025 11 0.00 8.17 34.13 15.21
418 2026 12 0.00 8.13 58.02 16.40
261 2355 11 0.00 7.70 49.99 7.19
261 120 12 0.00 9.34 59.04 652
385 2144 11 0.00 1734 6.44 7.54</td><td>521 1330 12 0.00 12.05 64.53 77.4 410 1591 11 0.00 64.55 75.9 45.1 230 2345 11 0.00 12.86 65.6 55.9 45.1 519 118 11 0.00 12.8 66.5 7.44 519 1185 12 0.00 8.41 62.8 7.94 519 1185 12 0.00 8.41 62.65 7.94 341 43.65 7.00 2.65 51.64 7.44 7.44</td><td>239 2777 5 0.00 0.201 21.3.8 8.6.7 233 3450 9 0.00 10.32 3.2.6 7.8 234 9 0.00 10.30 2.3.6 7.8 7.8 7.8 7.8 7.8 7.7 7.0 7.8 7.7 7.0 7.8 7.8 7.8 7.8 7.8 7.8 7.8 7.8 7.8 7.8 7.8 7.8 7.8 7.8 7.8 7.8 7.9 7.8 7.9 <</td><td>307 4677 7 5.87 2096 1233
156 3019 0 0.00 568 41.29 1933
7 1056 13 0 0.00 568 41.2011 14.11
153 1622 13 0.00 568 42.010 1022
156 1401 13 0.00 552 43.00 1022</td><td>156 3919 10 556 41.59 1933 17 1056 13 558 40.10 14.11 15 162.2 13 56.8 40.00 14.11 155 162.2 13 56.8 40.00 14.11 155 162.2 13 9.62 45.00 10.24 156 14.01 13 0.65 47.2 12.82 16.01 156 14.01 13 0.05 44.24 12.82 16.00</td><td>1321 4459 9 0.00 8.55 71.56 32.15 156 4430 11 8.45 4130 11 8.45 21.60 131 4490 9 8.45 14.65 21.60 11 8.45 21.65 21.60 132 4490 9 8.45 11.60 11.60 4.48 4.48 4.48 4.48 4.48 4.48 4.48 4.48 4.44
4.44 4.44</td><td>2434 10 0.00 12.05 34.29 22.75
1905 11 0.000 12.05 34.29 72.75
2249 10 0.000 12.40 28.97 73.75
2249 10 0.000 15.71 42.77 33.39
1596 10 0.000 12.52 32.83 34.40
1506 11 0.99 11.38 34.87 13.84</td><td>1488 11 0.00 17.08 31.72 51.69 1741 10 0.61 11.42 36.88 17.14 1879 10 3.54 16.68 40.19 25.17 1879 10 3.54 16.68 40.19 25.17 1252 11 3.79 12.88 20.88 4110 3331 11 0.00 15.28 25.09 16.89</td><td>5061 12 0.40 15.83 64.43 23.13 3031 12 0.00 13.18 46.90 24.45 3031 12 0.00 13.17 46.90 24.45 3031 12 0.00 13.17 45.90 24.45 3031 11 0.00 12.17 45.31 24.45 3039 11 0.00 17.21 45.33 25.45 3099 11 0.00 21.40 35.97 14.30</td><td>Z/Z 200 11 000 3160 41159
192 2390 11 000 3160 3161 1150
193 4734 11 000 1738 2225 160
195 4254 11 000 1738 2225 1650
197 301 11 000 1738 2239 1659
197 506 12 150 150 150 150 150 150 150
197 506 12 150 150 150 150 150 150 150 150</td><td>150 2031 12 2.118 4650
206 203 12 2.118 4650
312 3821 11 2.121 4533
312 3821 11 2.143 4537
274 377 11 2.140 4056</td><td>122 2390 11 3160 31.61 11.05
109 3174 11 14.48 32.19 15.90
162 4284 11 17.78 25.25 15.00
459 151 4053 10 0.00 13.27 45.09 42.04</td><td>108 4402 9 5.29 14.70
118 452 10 0.00 20.67
117 1429 13 0.00 25.75
68 1771 11 0.00 13.60</td></td<> | 457 669 10 0.00 15.15 87.24 13.06 72 922 10 0.00 3.58 39.49 9.30 80 2140 10 0.00 3.58 49.44 9.30 81 2140 10 0.00 82.64 49.34 9.30 82 3155 11 0.00 82.44 9.34 10.41 | 240 851 10 0.00 5.13 54.63 855
241 2297 11 3.40 2.72 73.65 8.05
479 922 10 0.00 8.67 63.58 15.04
405 2268 10 0.00 3.07 63.53 15.04
405 2268 10 0.00 3.07 63.23 15.04
405 2268 10 0.00 3.07 63.23 15.04
405 2268 10 0.00 3.07 63.23 15.04 | 243 2405 11 0.00 2./0 55/5 10.11
243 166 12 0.00 3.97 44.35 10.11
283 2212 11 0.00 5.77 61.99 9.34
461 1447 12 0.00 7.13 65.60 5.25
 | 4187 2025 11 0.00 8.17 34.13 15.21
418 2026 12 0.00 8.13 58.02 16.40
261 2355 11 0.00 7.70 49.99 7.19
261 120 12 0.00 9.34 59.04 652
385 2144 11 0.00 1734 6.44 7.54 | 521 1330 12 0.00 12.05 64.53 77.4 410 1591 11 0.00 64.55 75.9 45.1 230 2345 11 0.00 12.86 65.6 55.9 45.1 519 118 11 0.00 12.8 66.5 7.44 519 1185 12 0.00 8.41 62.8 7.94 519 1185 12 0.00 8.41 62.65 7.94 341 43.65 7.00 2.65 51.64 7.44 7.44

 | 239 2777 5 0.00 0.201 21.3.8 8.6.7 233 3450 9 0.00 10.32 3.2.6 7.8 234 9 0.00 10.30 2.3.6 7.8 7.8 7.8 7.8 7.8 7.7 7.0 7.8 7.7 7.0 7.8 7.8 7.8 7.8 7.8 7.8 7.8 7.8 7.8 7.8 7.8 7.8 7.8 7.8 7.8 7.8 7.9 7.8 7.9 <
 | 307 4677 7 5.87 2096 1233
156 3019 0 0.00 568 41.29 1933
7 1056 13 0 0.00 568 41.2011 14.11
153 1622 13 0.00 568 42.010 1022
156 1401 13 0.00 552 43.00 1022 | 156 3919 10 556 41.59 1933 17 1056 13 558 40.10 14.11 15 162.2 13 56.8 40.00 14.11 155 162.2 13 56.8 40.00 14.11 155 162.2 13 9.62 45.00 10.24 156 14.01 13 0.65 47.2 12.82 16.01 156 14.01 13 0.05 44.24 12.82 16.00 | 1321 4459 9 0.00 8.55 71.56 32.15 156 4430 11 8.45 4130 11 8.45 21.60 131 4490 9 8.45 14.65 21.60 11 8.45 21.65 21.60 132 4490 9 8.45 11.60 11.60 4.48 4.48 4.48 4.48 4.48 4.48 4.48 4.48 4.44 | 2434 10 0.00 12.05 34.29 22.75
1905 11 0.000 12.05 34.29 72.75
2249 10 0.000 12.40 28.97 73.75
2249 10 0.000 15.71 42.77 33.39
1596 10 0.000 12.52 32.83 34.40
1506 11 0.99 11.38 34.87 13.84
 | 1488 11 0.00 17.08 31.72 51.69 1741 10 0.61 11.42 36.88 17.14 1879 10 3.54 16.68 40.19 25.17 1879 10 3.54 16.68 40.19 25.17 1252 11 3.79 12.88 20.88 4110 3331 11 0.00 15.28 25.09 16.89 | 5061 12 0.40 15.83 64.43 23.13 3031 12 0.00 13.18 46.90 24.45 3031 12 0.00 13.17 46.90 24.45 3031 12 0.00 13.17 45.90 24.45 3031 11 0.00 12.17 45.31 24.45 3039 11 0.00 17.21 45.33 25.45 3099 11 0.00 21.40 35.97 14.30 | Z/Z 200 11 000 3160 41159
192 2390 11 000 3160 3161 1150
193 4734 11 000 1738 2225 160
195 4254 11 000 1738 2225 1650
197 301 11 000 1738 2239 1659
197 506 12 150 150 150 150 150 150 150
197 506 12 150 150 150 150 150 150 150 150
 | 150 2031 12 2.118 4650
206 203 12 2.118 4650
312 3821 11 2.121 4533
312 3821 11 2.143 4537
274 377 11 2.140 4056 | 122 2390 11 3160 31.61 11.05
109 3174 11 14.48 32.19 15.90
162 4284 11 17.78 25.25 15.00
459 151 4053 10 0.00 13.27 45.09 42.04 | 108 4402 9 5.29 14.70
118 452 10 0.00 20.67
117 1429 13 0.00 25.75
68 1771 11 0.00 13.60 |
| Na Mg AJ K Ca Ti V Mn Pe Ca Za Ga As
22 722 11 000 782 3870 210
229 128 1399 10 000 46138 2018 1682 | 296 96 9426 1 20 2 000 66 0101 726
298 23 4226 1 2 000 898 2123 1270
100 42 3007 9 000 1857 1820 1834
818 264 4151 9 0.00 3664 4277 2579
1620 38 4151 9 0.001 3664 4277 2579
850 55 3950 1 3 000 1617 1812 4418

 | 1890 2 2100 23 232 2141 1445<

 | 74 194 194 194 194 194 194 197 10 000 134 000
154 181 9 10 000 141 1311 1350
155 154 155 156 15 150 158 158 158
155 156 158 159 158 158 158 158 158 158
 | 95 47 660 10 000 1051 8224 1367
39 72 922 10 000 358 9249 930
206 80 2140 10 000 558 4829 2037
1307 321 3153 11 000 000 524 10147 | 10 240 257 10 00 213 54.08 255
4.7 240 257 11 240 273 756 263
159 4.57 256 255 10 00.057 253 554
159 4.55 2555 10 00.05 10 253 555
159 4.55 2555 10 00.051 10 253 555 | 100 100 <td>0 0</td> <td>127 221 150 12 0.01 205 734 1091 4.19 1191 1100 653 653 653 653 653 653 754 1091 4.19 1191 1000 653 653 653 753 154 110 100 653 654 754</td> <td>2.39 2777 6 0.00 20.1 21.26 85.77 23.58 12.57 23.56 7.57 23.56 12.56 12.35 7.57 23.56 12.35 7.57 23.56 12.35</td> <td>2337 267 7 5.87 296 1233
156 319 10 0.00 56 41.29 1333
97 1056 13 000 56 40.01 1411
13 122 13 100 56 40.01 0422
206 1401 13 100 56 420 010012</td> <td>23.54 155 3310 10 6.56 4.129 13.35 23.30 97 10.56 13 5.68 40.10 13.13 23.40 157 16.26 13 5.68 40.10 13.13 23.41 155 16.22 13 9.52 45.00 10.27 8.58 25.44 155 162 13 15.65 45.00 10.27 8.95 25.45 156 40.11 15.65 41.30 11
0.06 8.42 41.32 11.35 15.77 8.99</td> <td>1321 4439 9 000 8.55 7.56 22.15 23.43 154 4130 11 8.423 21.36 22.15 22.15 22.15 22.15 22.15 22.15 22.15 22.15 22.16 22.15 22.16 22.15 22.15 22.15 22.15 22.15 22.15 22.16 22.15 22.15 22.16 22.16 22.16 22.16 22.15 22.15 22.16</td> <td>165 244 10 000 1240 249 2170
265 1040 11 000 1240 2497 7374
246 254 10 000 1251 2445 2577 7373
247 1596 10 000 1531 252 254 3440
353 1366 11 099 1138 2447 1348</td> <td>331 448 11 0.00 778 312 5169
330 744 10 0.61 11-22 588 77.14
413 1659 10 3-94 1668 4410 2419 52.17
127 3921 11 379 128 2329 4410
197 3921 11 0.00 1258 2329 4410</td> <td>15 906 12 000 213 203 159 201 12 000 218 203 216 216 204 216</td> <td>2.1 1.1 1.1 2.1 2.1 2.1 2.1 2.1 2.1 2.1 2.1 2.1 2.1 2.1 2.1 2.1 2.1 2.1<td>2.31 149 3031 12 21,16 660 2.23 2.06 3031 12 21,17 6470 6471<!--</td--><td>23/1 192 23/0 110 1105 23/7 192 23/0 11 1105 23/7 193 21/3 11 143 213 150 23/7 193 21/3 11 1177 322 120 1105 23/7 151 243 151 243 120 2137 2150 2100 23/7 315 315 100 100 1127 3250 2100</td><td>268 178 4467 19 5.29 14.70 268 178 4467 19 0.00 20.67 268 178 4567 19 0.00 20.67 268 178 456 13 0.00 20.75 268 177 14.20 0.00 23.75 268 177 11 0.00 23.75 268 177 11 100 23.67 271 68 177 11 0.00 23.75 281 177 11 100 13.06 23.75 281 68 177 11 100 13.06 281 68 177 11 100 13.06</td></td></td> | 0 | 127 221 150 12 0.01 205 734 1091 4.19 1191 1100 653 653 653 653 653 653 754 1091 4.19 1191 1000 653 653 653 753 154 110 100 653 654 754

 | 2.39 2777 6 0.00 20.1 21.26 85.77 23.58 12.57 23.56 7.57 23.56 12.56 12.35 7.57 23.56 12.35 7.57 23.56 12.35
 | 2337 267 7 5.87 296 1233
156 319 10 0.00 56 41.29 1333
97 1056 13 000 56 40.01 1411
13 122 13 100 56 40.01 0422
206 1401 13 100 56 420 010012 | 23.54 155 3310 10 6.56 4.129 13.35 23.30 97 10.56 13 5.68 40.10 13.13 23.40 157 16.26 13 5.68 40.10 13.13 23.41 155 16.22 13 9.52 45.00 10.27 8.58 25.44 155 162 13 15.65 45.00 10.27 8.95 25.45 156 40.11 15.65 41.30 11 0.06 8.42 41.32 11.35 15.77 8.99 | 1321 4439 9 000 8.55 7.56 22.15 23.43 154 4130 11 8.423 21.36 22.15 22.15 22.15 22.15 22.15 22.15 22.15 22.15 22.16 22.15 22.16 22.15 22.15 22.15 22.15 22.15 22.15 22.16 22.15 22.15 22.16 22.16 22.16 22.16 22.15 22.15 22.16 | 165 244 10 000 1240 249 2170
265 1040 11 000 1240 2497 7374
246 254 10 000 1251 2445 2577 7373
247 1596 10 000 1531 252 254 3440
353 1366 11 099 1138 2447 1348
 | 331 448 11 0.00 778 312 5169
330 744 10 0.61 11-22 588 77.14
413 1659 10 3-94 1668 4410 2419 52.17
127 3921 11 379 128 2329 4410
197 3921 11 0.00 1258 2329 4410 | 15 906 12 000 213 203 159 201 12 000 218 203 216 216 204 216 | 2.1 1.1 1.1 2.1 2.1 2.1 2.1 2.1 2.1 2.1 2.1 2.1 2.1 2.1 2.1 2.1 2.1 2.1 <td>2.31 149 3031 12 21,16 660 2.23 2.06 3031 12 21,17 6470 6471
 6471 6471 6471 6471 6471 6471 6471 6471 6471 6471 6471 6471 6471 6471 6471 6471 6471 6471 6471 6471<!--</td--><td>23/1 192 23/0 110 1105 23/7 192 23/0 11 1105 23/7 193 21/3 11 143 213 150 23/7 193 21/3 11 1177 322 120 1105 23/7 151 243 151 243 120 2137 2150 2100 23/7 315 315 100 100 1127 3250 2100</td><td>268 178 4467 19 5.29 14.70 268 178 4467 19 0.00 20.67 268 178 4567 19 0.00 20.67 268 178 456 13 0.00 20.75 268 177 14.20 0.00 23.75 268 177 11 0.00 23.75 268 177 11 100 23.67 271 68 177 11 0.00 23.75 281 177 11 100 13.06 23.75 281 68 177 11 100 13.06 281 68 177 11 100 13.06</td></td> | 2.31 149 3031 12 21,16 660 2.23 2.06 3031 12 21,17 6470 6471 </td <td>23/1 192 23/0 110 1105 23/7 192 23/0 11 1105 23/7 193 21/3 11 143 213 150 23/7 193 21/3 11 1177 322 120 1105 23/7 151 243 151 243 120 2137 2150 2100 23/7 315 315 100 100 1127 3250 2100</td> <td>268 178 4467 19 5.29 14.70 268 178 4467 19 0.00 20.67 268 178 4567 19 0.00 20.67 268 178 456 13 0.00 20.75 268 177 14.20 0.00 23.75 268 177 11 0.00 23.75 268 177 11 100 23.67 271 68 177 11 0.00 23.75 281 177 11 100 13.06 23.75 281 68 177 11 100 13.06 281 68 177 11 100 13.06</td> | 23/1 192 23/0 110 1105 23/7 192 23/0 11 1105 23/7 193 21/3 11 143 213 150 23/7 193 21/3 11 1177 322 120 1105 23/7 151 243 151 243 120 2137 2150 2100 23/7 315 315 100 100 1127 3250 2100 | 268 178 4467 19 5.29 14.70 268 178 4467 19 0.00 20.67 268 178 4567 19 0.00 20.67 268 178 456 13 0.00 20.75 268 177 14.20 0.00 23.75 268 177 11 0.00 23.75 268 177 11 100 23.67 271 68 177 11 0.00 23.75 281 177 11 100 13.06 23.75 281 68 177 11 100 13.06 281 68 177 11 100 13.06 |
| Na Mg AJ K Ca Ti V Ma Fe Ca Za Ga As
22 722 11 000 782 3870 210
229 128 13599 10 000 45138 2018 1682 | 296 96 9426 1 20 2 000 66 0101 726
298 23 4226 1 2 000 898 2123 1270
100 42 3007 9 000 1857 1820 1834
818 264 4151 9 0.00 3664 4277 2579
1620 38 4151 9 0.001 3664 4277 2579
850 55 3950 1 3 000 1617 1812 4418

 | 1890 2 2100 23 232 2141 1445<

 | 74 194 194 194 194 194 194 197 10 000 134 000
154 181 9 10 000 141 1311 1350
155 154 155 156 15 150 158 158 158
155 156 158 159 158 158 158 158 158 158
 | 95 47 660 10 000 1051 8224 1367
39 72 922 10 000 358 9249 930
206 80 2140 10 000 558 4829 2037
1307 321 3153 11 000 000 524 10147 | 10 240 257 10 00 213 54.08 255
4.7 240 257 11 240 273 756 263
159 4.57 256 255 10 00.057 253 554
159 4.55 2555 10 00.05 10 253 555
159 4.55 2555 10 00.051 10 253 555 | 100 100 <td>0 0</td> <td>521 1330 12 0.00 12.05 64.53 77.4 410 1591 11 0.00 64.55 75.9 45.1 230 2345 11 0.00 12.86 65.6 55.9 45.1 519 118 11 0.00 12.8 66.5 7.44 519 1185 12 0.00 8.41 62.8 7.94 519 1185 12 0.00 8.41 62.65 7.94 341 43.65 7.00 2.65 51.64 7.44 7.44</td> <td>2.39 2777 6 0.00 20.1 21.26 85.77 23.58 12.57 23.56 7.57 23.56 12.56 12.35 7.57 23.56 12.35 7.57 23.56 12.35</td> <td>2337 267 7 5.87 296 1233
156 319 10 0.00 56 41.29 1333
97 1056 13 000 56 40.01 1411
13 122 13 100 56 40.01 0422
206 1401 13 100 56 420 010012</td> <td>23.54 155 3310 10 6.56 4.129 13.35 23.30 97 10.56 13 5.68 40.10 13.13 23.40 157 16.26 13 5.68 40.10 13.13 23.41 155 16.22 13 9.52 45.00 10.27 8.58 25.44 155 162 13 15.65 45.00 10.27 8.95 25.45 156 40.11 15.65 41.30 11 0.06 8.42 41.32 11.35 15.77 8.99</td> <td>1321 4439 9 000 8.55 7.56 22.15 23.43 154 4130 11 8.423 21.36 22.15 22.15 22.15 22.15 22.15 22.15 22.15 22.15 22.16 22.15 22.16 22.15 22.15 22.15 22.15 22.15 22.15 22.16
22.15 22.15 22.16 22.16 22.16 22.16 22.15 22.15 22.16</td> <td>165 244 10 000 1240 249 2170
265 1040 11 000 1240 2497 7374
246 254 10 000 1251 2445 2577 7373
247 1596 10 000 1531 252 254 3440
353 1366 11 099 1138 2447 1348</td> <td>331 448 11 0.00 778 312 5169
330 744 10 0.61 11-22 588 77.14
413 1659 10 3-94 1668 4410 2419 52.17
127 3921 11 379 128 2329 4410
197 3921 11 0.00 1258 2329 4410</td> <td>15 906 12 000 213 203 159 201 12 000 218 203 216 216 204 216</td> <td>2.1 1.1 1.1 2.1 2.1 2.1 2.1 2.1 2.1 2.1 2.1 2.1 2.1 2.1 2.1 2.1 2.1 2.1<td>2.31 149 3031 12 21,16 660 2.23 2.06 3031 12 21,17 6470 6471<!--</td--><td>23/1 192 23/0 110 1105 23/7 192 23/0 11 1105 23/7 193 21/3 11 143 213 150 23/7 193 21/3 11 1177 322 120 1105 23/7 151 243 151 213 120 220 23/7 315 3453 10 100 1127 3260 2200</td><td>368 178 4467 19 3.29 14.70 366 178 4467 19 3.00 3.067 368 178 456 19 0.00 3.067 368 178 456 19 0.00 3.067 368 178 167 13 0.00 3.075 368 178 167 147 11 0.00 3.075 378 167 177 11 0.00 3.075 3.06 3.075 378 167 17 19 0.00 3.075 3.00 3.067 3.06 3.075 378 168 17 19 0.00 3.067 3.06 3.06 3.06 3.065 3.06 3.066 3.06 3.067 3.066 3.066 3.066 3.066 3.066 3.066 3.066 3.066 3.066 3.066 3.066 3.066 3.066 3.066 3.066 3.066 3.066</td></td></td> | 0 | 521 1330 12 0.00 12.05 64.53 77.4 410 1591 11 0.00 64.55 75.9 45.1 230 2345 11 0.00 12.86 65.6 55.9 45.1 519 118 11 0.00 12.8 66.5 7.44 519 1185 12 0.00 8.41 62.8 7.94 519 1185 12 0.00 8.41 62.65 7.94 341 43.65 7.00 2.65 51.64 7.44 7.44

 | 2.39 2777 6 0.00 20.1 21.26 85.77 23.58 12.57 23.56 7.57 23.56 12.56 12.35 7.57 23.56 12.35 7.57 23.56 12.35
 | 2337 267 7 5.87 296 1233
156 319 10 0.00 56 41.29 1333
97 1056 13 000 56 40.01 1411
13 122 13 100 56 40.01 0422
206 1401 13 100 56 420 010012 | 23.54 155 3310 10 6.56 4.129 13.35 23.30 97 10.56 13 5.68 40.10 13.13 23.40 157 16.26 13 5.68 40.10 13.13 23.41 155 16.22 13 9.52 45.00 10.27 8.58 25.44 155 162 13 15.65 45.00 10.27 8.95 25.45 156 40.11 15.65 41.30 11 0.06 8.42 41.32 11.35 15.77 8.99 | 1321 4439 9 000 8.55 7.56 22.15 23.43 154 4130 11 8.423 21.36 22.15 22.15 22.15 22.15 22.15 22.15 22.15 22.15 22.16 22.15 22.16 22.15 22.15 22.15 22.15 22.15 22.15 22.16 22.15 22.15 22.16 22.16 22.16 22.16 22.15 22.15 22.16 | 165 244 10 000 1240 249 2170
265 1040 11 000 1240 2497 7374
246 254 10 000 1251 2445 2577 7373
247 1596 10 000 1531 252 254 3440
353 1366 11 099 1138 2447 1348
 | 331 448 11 0.00 778 312 5169
330 744 10 0.61 11-22 588 77.14
413 1659 10 3-94 1668 4410 2419 52.17
127 3921 11 379 128 2329 4410
197 3921 11 0.00 1258 2329 4410 | 15 906 12 000 213 203 159 201 12 000 218 203 216 216 204 216 | 2.1 1.1 1.1 2.1 2.1 2.1 2.1 2.1 2.1 2.1 2.1 2.1 2.1 2.1 2.1 2.1 2.1 2.1 <td>2.31 149 3031 12 21,16 660 2.23 2.06 3031 12 21,17 6470 6471
 6471 6471 6471 6471 6471 6471 6471 6471 6471 6471 6471 6471 6471 6471 6471 6471 6471 6471 6471 6471<!--</td--><td>23/1 192 23/0 110 1105 23/7 192 23/0 11 1105 23/7 193 21/3 11 143 213 150 23/7 193 21/3 11 1177 322 120 1105 23/7 151 243 151 213 120 220 23/7 315 3453 10 100 1127 3260 2200</td><td>368 178 4467 19 3.29 14.70 366 178 4467 19 3.00 3.067 368 178 456 19 0.00 3.067 368 178 456 19 0.00 3.067 368 178 167 13 0.00 3.075 368 178 167 147 11 0.00 3.075 378 167 177 11 0.00 3.075 3.06 3.075 378 167 17 19 0.00 3.075 3.00 3.067 3.06 3.075 378 168 17 19 0.00 3.067 3.06 3.06 3.06 3.065 3.06 3.066 3.06 3.067 3.066 3.066 3.066 3.066 3.066 3.066 3.066 3.066 3.066 3.066 3.066 3.066 3.066 3.066 3.066 3.066 3.066</td></td> | 2.31 149 3031 12 21,16 660 2.23 2.06 3031 12 21,17 6470 6471 </td <td>23/1 192 23/0 110 1105 23/7 192 23/0 11 1105 23/7 193 21/3 11 143 213 150 23/7 193 21/3 11 1177 322 120 1105 23/7 151 243 151 213 120 220 23/7 315 3453 10 100 1127 3260 2200</td> <td>368 178 4467 19 3.29 14.70 366 178 4467 19 3.00 3.067 368 178 456 19 0.00 3.067 368 178 456 19 0.00 3.067 368 178 167 13 0.00 3.075 368 178 167 147 11 0.00 3.075 378 167 177 11 0.00 3.075 3.06 3.075 378 167 17 19 0.00 3.075 3.00 3.067 3.06 3.075 378 168 17 19 0.00 3.067 3.06 3.06 3.06 3.065 3.06 3.066 3.06 3.067 3.066 3.066 3.066 3.066 3.066 3.066 3.066 3.066 3.066 3.066 3.066 3.066 3.066 3.066 3.066 3.066 3.066</td> | 23/1 192 23/0 110 1105 23/7 192 23/0 11 1105 23/7 193 21/3 11 143 213 150 23/7 193 21/3 11 1177 322 120 1105 23/7 151 243 151 213 120 220 23/7 315 3453 10 100 1127 3260 2200 | 368 178 4467 19 3.29 14.70 366 178 4467 19 3.00 3.067 368 178 456 19 0.00 3.067 368 178 456 19 0.00 3.067 368 178 167 13 0.00 3.075 368 178 167 147 11 0.00 3.075 378 167 177 11 0.00 3.075 3.06 3.075 378 167 17 19 0.00 3.075 3.00 3.067 3.06 3.075 378 168 17 19 0.00 3.067 3.06 3.06 3.06 3.065 3.06 3.066 3.06 3.067 3.066 3.066 3.066 3.066 3.066 3.066 3.066 3.066 3.066 3.066 3.066 3.066 3.066 3.066 3.066 3.066 3.066 |
| Na Mg AJ K Ca Ti V Ma Fe Ca Za Ga As
22 722 11 000 782 3870 210
229 128 13599 10 000 45138 2018 1682 | 296 96 9426 1 20 2 000 66 0101 726
298 23 4226 1 2 000 898 2123 1270
100 42 3007 9 000 1857 1820 1834
818 264 4151 9 0.00 3664 4277 2579
1620 38 4151 9 0.001 3664 4277 2579
850 55 3950 1 3 000 1617 1812 4418

 | 1890 2 2100 23 232 2141 1445<

 | 74 194 194 194 194 194 194 197 10 000 134 000
154 181 9 10 000 141 1311 1350
155 154 155 156 195 156 157 155 155 155
155 156 195 195 195 195 155 155 155 155
155 155 155 155 155 15
 | 95 47 660 10 000 1051 8224 1367
39 72 922 100 000 358 9249 930
206 80 2140 10 000 358 4829 2037
1307 321 3153 11 000 000 824 9043 | 10 240 257 10 00 213 54.08 255
4.7 240 257 11 240 273 756 263
159 4.57 256 255 10 00.0 310 256 253 554
159 4.55 2555 10 00.0 310 352 555
159 4.55 2555 10 00.0 310 352 555 | 103 104 11 100 127 103 104 103 104 11 100 127 104
 | 0 | 127 221 150 12 0.01 205 734 1091 4.19 1191 1100 653 653 653 653 653 653 754 1091 4.19 1191 1000 653 653 653 753 154 110 100 653 654 754

 | 2.39 2777 6 0.00 20.1 21.26 85.77 23.58 12.57 23.56 7.57 23.56 12.56 12.35 7.57 23.56 12.35 7.57 23.56 12.35
 | 2337 267 7 5.87 296 1233
156 319 10 0.00 56 41.29 1333
97 1056 13 000 56 40.01 1411
13 122 13 100 56 40.01 0422
206 1401 13 100 56 420 000 1023 | 23.54 155 3310 10 6.56 4.129 13.35 23.30 97 10.56 13 5.68 40.10 13.13 23.40 157 16.26 13 5.68 40.10 13.13 23.41 155 16.22 13 9.52 45.00 10.27 8.58 25.44 155 162 13 15.65 45.00 10.27 8.95 25.45 156 40.11 15.65 41.30 11 0.06 8.42 41.32 11.35 15.77 8.99 | 1321 4439 9 000 8.55 7.56 22.15 23.43 154 4130 11 8.423 21.36 22.15 22.15 22.15 22.15 22.15 22.15 22.15 22.15 22.16 22.15 22.16 22.15 22.15 22.15 22.15 22.15 22.15 22.16 22.15 22.15 22.16 22.16 22.16 22.16 22.15 22.15 22.16 | 165 244 10 000 1240 249 2170
265 1040 11 000 1240 2497 7374
246 254 10 000 1251 2445 2577 7373
247 1596 10 000 1531 252 254 3440
353 1366 11 099 1138 2447 1348
 | 331 448 11 0.00 778 312 5169
330 744 10 0.61 11-22 588 77.14
413 1639 10 354 1666 4410 2413 128 234 4410
127 3931 11 0.00 1528 2529 6430
197 3931 11 0.00 1528 2539 6430 | 15 906 12 000 213 203 159 201 12 000 218 203 216 216 204 216 | 2.1 1.1 1.1 2.1 2.1 2.1 2.1 2.1 2.1 2.1 2.1 2.1 2.1 2.1 2.1 2.1 2.1 2.1 <td>2.31 149 3031 12 21,16 660 2.23 2.06 3031 12 21,17 6470 6471
 6471 6471 6471 6471 6471 6471 6471 6471 6471 6471 6471 6471 6471 6471 6471 6471 6471 6471 6471 6471<!--</td--><td>23/1 192 23/0 110 1105 23/7 192 23/0 11 1105 23/7 193 21/3 11 143 213 150 23/7 193 21/3 11 1177 322 120 1105 23/7 151 243 151 213 120 220 23/7 315 3453 10 100 1127 3260 2200</td><td>268 178 4467 19 5.29 14.70 268 178 4467 19 0.00 20.67 268 178 4567 19 0.00 20.67 268 178 456 13 0.00 20.75 268 177 14.20 0.00 23.75 268 177 11 0.00 23.75 268 177 11 100 23.67 271 68 177 11 0.00 23.75 281 177 11 100 13.06 23.75 281 68 177 11 100 13.06 281 68 177 11 100 13.06</td></td> | 2.31 149 3031 12 21,16 660 2.23 2.06 3031 12 21,17 6470 6471 </td <td>23/1 192 23/0 110 1105 23/7 192 23/0 11 1105 23/7 193 21/3 11 143 213 150 23/7 193 21/3 11 1177 322 120 1105 23/7 151 243 151 213 120 220 23/7 315 3453 10 100 1127 3260 2200</td> <td>268 178 4467 19 5.29 14.70 268 178 4467 19 0.00 20.67 268 178 4567 19 0.00 20.67 268 178 456 13 0.00 20.75 268 177 14.20 0.00 23.75 268 177 11 0.00 23.75 268 177 11 100 23.67 271 68 177 11 0.00 23.75 281 177 11 100 13.06 23.75 281 68 177 11 100 13.06 281 68 177 11 100 13.06</td> | 23/1 192 23/0 110 1105 23/7 192 23/0 11 1105 23/7 193 21/3 11 143 213 150 23/7 193 21/3 11 1177 322 120 1105 23/7 151 243 151 213 120 220 23/7 315 3453 10 100 1127 3260 2200 | 268 178 4467 19 5.29 14.70 268 178 4467 19 0.00 20.67 268 178 4567 19 0.00 20.67 268 178 456 13 0.00 20.75 268 177 14.20 0.00 23.75 268 177 11 0.00 23.75 268 177 11 100 23.67 271 68 177 11 0.00 23.75 281 177 11 100 13.06 23.75 281 68 177 11 100 13.06 281 68 177 11 100 13.06 |
| Year Collected EpiType Na Mg Al K Ca Ti V Min Fe Ca Za Ga As 2006 vain 2006 vain 22 72 11 0.00 782 330 210 2006 vain 22 23 12 11 0.00 64.138 2018 65.01 2006 vain 22 23 13 13 2018 65.01 200 66.01 66.02 64.138 2018 65.02 64.138 2018 65.02 2006 vain 2029 10 0.00 64.138 2018 65.01 65.02 64.138 2018 65.02 | 2006 Natron stores: 266 59 577 3 66 66 13 7.35 2006 Natron stores: 288 23 4.226 1 0.00 88 2.32 1.27 1.27 2.00 88 2.32 1.27 1.27 2.00 86 0.01 1.01 8.27 1.21 1.27 2.00 86 0.01 1.01 8.27 1.21 1.27 2.00 8.45 1.01 8.4 1.01 1.27 1.27 2.00 8.45 1.01 1.65 1.01 1.65 1.01 1.65 1.01 1.05 1.01 1.05 1.01 <td< td=""><td>2005 (atom more.) 1900 (atom more.) 2001 (atom more.)</td><td>2006 Veria 2007 2007 2007 2007 2007 2007 2007 200</td><td>2006 venip 29 47 060 100 for 161 82.82 1104 2006 venip 38 94 92 10 001 358 92.92 2005 2006 venip 38 94 92 10 001 358 92.93 203 2006 venip 26 9 21.40 10 000 358 49.93 203 2006 venip 205 115 11 10 000 006 23.40 10.40</td><td>2006 vent 2006 vent 10 0 213 54,00 855 255 250 251 254,00 855 255 250 251 254,00 855 255 250 251 254,00 251 254,00 250 250 251 254,00 251 255 255 255 255 255 255 255 255 255</td><td>2006 Tail 2006 Tail 200 Section 2010 Section</td><td>2006 tp 2006 tp 2006 tp 2006 tp 2011 [3] [3] [3] [3] [3] [3] [3] [3] [3] [3]</td><td>127 221 150 12 0.01 205 734 1091 4.19 1191 1100 653 653 653 653 653 653 754 1091 4.19 1191 1000 653 653 653 753 154 110 100 653 654 754</td><td>2006 tep 223 277 6 0.001 213.8 85.7 2006 tep 33.450 9 0.001 12.36 7.33 23.67 9 23.66 12.36 7.33 25.67 7 30.66 12.36 7.33 25.67 7 30.66 12.36 7.33 25.67 7 30.66 12.34 3.67 7 30.66 12.34 3.67 13.61</td><td>2006 rep 2.3.7 207 467 7 5.87 296 1233
2.66 rep 1.65 41.3 106 56 41.39 1333
2.006 rep 97 1056 13 0.00 56 40.91 41.1
2.006 rep 1.65 13 0.00 56 40.01 14.1
2.006 rep 2.62 40.01 0.02
2.006 rep 1.66 13 0.02 13 0.00 9.62 40.01 0.12
2.006 rep 1.66 13 0.00 9.62 40.01 0.12</td><td>2006 rp 23.54 155 310 10 6.56 4.129 13.35 2006 rp 23.30 7 10.56 31.9 10 6.56 4.129 13.35 2006 rp 23.30 7 10.55 13 5.68 40.10 14.11 2006 rp 23.41 15 16.22 13 9.52 4.60 12.77 8.59 20.01 4.117 8.55 4.010 13 2.55 4.700 13 3.55 4.010 13 3.55 4.010 13 3.55 4.500 1.27 8.59 4.700 13 3.55 4.710 13 3.55 4.710 13 2.55 4.730 1.32 1.56 4.730 1.32 1.56 4.730 1.32 1.56 4.730 1.32 1.56 4.730 1.32 1.56 4.730 1.32 1.56 4.730 1.32 1.56 4.730 1.32 1.56 4.730 1.32 1.56 4.730</td><td>2006 vaia [132] 4459 9 0.00 8.55 71.56 22.15
2006 vaia 2.4.3 1.54 4.10 11 8.74 1.158 2.130
2006 vaia 2.3.01 1.32 4.459 9 8.25 71.56 2.325
2006 vaia 2.3.00 1.150 1.159 2.148 4.459
2.06 vaia 2.3.00 1.150 1.159 2.148 4.459
2.06 vaia 2.3.00 1.150 2.148 4.459
2.50 1.150 2.150 2.156 4.459
2.51 1.50 2.150 2.150 2.156
2.156 2.156</td><td>2006 mg 243 213 413 2143 2143 2143 2143 2143 21</td><td>2006 tep 2006 tep 2006 tep 2000 r/38 1/2 5 1.68 2006 tep 2006 tep 2000 r/38 1/2 5 5 1.68 2006 tep 2006 tep 2010 r/3 1/2 5 5 5 1/2 7 2000 tep 2010 r/3 1/2 1 2 2 2 2 2 2 1/2 2 1/2 2 2 2 2 2 2</td><td>2006 rp 2013 400 2013 400 2013 400 2013 400 2013 400 2013 400 2013 2010 2010 2014 400 2014 2010 2014 400 2014 2014</td><td>2006 tray 2006 tray 2006 tray 2012 4008 11.59 408 11.59 408 11.59 408 11.50 408 11.50 408 11.50 408 11.50 408 11.50 41.5</td><td>2006 rep 22.31 159 2001 12 21.18 459 2006 rep 22.5 21.08 459 459 2006 rep 22.5 2006 rep 22.5 2006 rep 22.5 2006 rep 22.6 2009 12 21.01 21.01 458 2000 rep 20.000 rep</td><td>2006 tep 23.81 192 23.00 11 21.01 1105 2006 tep 23.67 11 1105 23.21 15.90 2006 tep 23.67 11 14.48 23.19 15.90 2006 tep 23.67 10 12.74 23.25 15.00 2006 tep 23.67 13.74 23.25 15.00 2006 tep 23.66 12.6</td><td>2000 Van
2000 Van
200</td></td<> | 2005 (atom more.) 1900 (atom more.) 2001 (atom more.)

 | 2006 Veria 2007 2007 2007 2007 2007 2007 2007 200
 | 2006 venip 29 47 060 100 for 161 82.82 1104 2006 venip 38 94 92 10 001 358 92.92 2005 2006 venip 38 94 92 10 001 358 92.93 203 2006 venip 26 9 21.40 10 000 358 49.93 203 2006 venip 205 115 11 10 000 006 23.40 10.40 | 2006 vent 2006 vent 10 0 213 54,00 855 255 250 251 254,00 855 255 250 251 254,00 855 255 250 251 254,00 251 254,00 250 250 251 254,00 251 255 255 255 255 255 255 255 255 255 | 2006 Tail 2006 Tail 200 Section 2010 Section
 | 2006 tp 2006 tp 2006 tp 2006 tp 2011 [3] [3] [3] [3] [3] [3] [3] [3] [3] [3] | 127 221 150 12 0.01 205 734 1091 4.19 1191 1100 653 653 653 653 653 653 754 1091 4.19 1191 1000 653 653 653 753 154 110 100 653 654 754
 | 2006 tep 223 277 6 0.001 213.8 85.7 2006 tep 33.450 9 0.001 12.36 7.33 23.67 9 23.66 12.36 7.33 25.67 7 30.66 12.36 7.33 25.67 7 30.66 12.36 7.33 25.67 7 30.66 12.34 3.67 7 30.66 12.34 3.67 13.61
 13.61 13.61 13.61
 | 2006 rep 2.3.7 207 467 7 5.87 296 1233
2.66 rep 1.65 41.3 106 56 41.39 1333
2.006 rep 97 1056 13 0.00 56 40.91 41.1
2.006 rep 1.65 13 0.00 56 40.01 14.1
2.006 rep 2.62 40.01 0.02
2.006 rep 1.66 13 0.02 13 0.00 9.62 40.01 0.12
2.006 rep 1.66 13 0.00 9.62 40.01 0.12 | 2006 rp 23.54 155 310 10 6.56 4.129 13.35 2006 rp 23.30 7 10.56 31.9 10 6.56 4.129 13.35 2006 rp 23.30 7 10.55 13 5.68 40.10 14.11 2006 rp 23.41 15 16.22 13 9.52 4.60 12.77 8.59 20.01 4.117 8.55 4.010 13 2.55 4.700 13 3.55 4.010 13 3.55 4.010 13 3.55 4.500 1.27 8.59 4.700 13 3.55 4.710 13 3.55 4.710 13 2.55 4.730 1.32 1.56 4.730 1.32 1.56 4.730 1.32 1.56 4.730 1.32 1.56 4.730 1.32 1.56 4.730 1.32 1.56 4.730 1.32 1.56 4.730 1.32 1.56 4.730 1.32 1.56 4.730 | 2006 vaia [132] 4459 9 0.00 8.55 71.56 22.15
2006 vaia 2.4.3 1.54 4.10 11 8.74 1.158 2.130
2006 vaia 2.3.01 1.32 4.459 9 8.25 71.56 2.325
2006 vaia 2.3.00 1.150 1.159 2.148 4.459
2.06 vaia 2.3.00 1.150 1.159 2.148 4.459
2.06 vaia 2.3.00 1.150 2.148 4.459
2.50 1.150 2.150 2.156 4.459
2.51 1.50 2.150 2.150 2.156 | 2006 mg 243 213 413 2143 2143 2143 2143 2143 21
 | 2006 tep 2006 tep 2006 tep 2000 r/38 1/2 5 1.68 2006 tep 2006 tep 2000 r/38 1/2 5 5 1.68 2006 tep 2006 tep 2010 r/3 1/2 5 5 5 1/2 7 2000 tep 2010 r/3 1/2 1 2 2 2 2 2 2 1/2 2 1/2 2 2 2 2 2 2 | 2006 rp 2013 400 2013 400 2013 400 2013 400 2013 400 2013 400 2013 2010 2010 2014 400 2014 2010 2014 400 2014 2014 | 2006 tray 2006 tray 2006 tray 2012 4008 11.59 408 11.59 408 11.59 408 11.50 408 11.50 408 11.50 408 11.50 408 11.50 41.5 | 2006 rep 22.31 159 2001 12 21.18 459 2006 rep 22.5 21.08 459 459 2006 rep 22.5 2006 rep 22.5 2006 rep 22.5 2006 rep 22.6 2009 12 21.01 21.01 458 2000 rep 20.000 rep
 | 2006 tep 23.81 192 23.00 11 21.01 1105 2006 tep 23.67 11 1105 23.21 15.90 2006 tep 23.67 11 14.48 23.19 15.90 2006 tep 23.67 10 12.74 23.25 15.00 2006 tep 23.67 13.74 23.25 15.00 2006 tep 23.66 12.6 | 2000 Van
2000 Van
200 |
| 14 Year Analyzed Year Collected EpiType Na Mg AJ K Ca Ti V Mn Fe Ca Za Ga As
2006 2006 vain
2006 v | 2006 Natron stores: 266 59 577 3 66 66 13 7.35 2006 Natron stores: 288 23 4.226 1 0.00 88 2.32 1.27 1.27 2.00 88 2.32 1.27 1.27 2.00 86 0.01 1.01 8.27 1.21 1.27 2.00 86 0.01 1.01 8.27 1.21 1.27 2.00 8.45 1.01 8.4 1.01 1.27 1.27 2.00 8.45 1.01 1.65 1.01 1.65 1.01 1.65 1.01 1.05 1.01 1.05 1.01 <td< td=""><td>Diot Diot <thdiot< th=""> Diot Diot <thd< td=""><td>Out Date with 7.2 140 717 11 0.00 711 236 000 D000 D000 000 1 0 0 1.1 2.5 0.00 1.1 2.5 0.00 1.21 2.6 0.00 1.1 2.6 1.0 0.00 1.1 2.6 1.0 0.0 1.1 2.6 1.0 0.0 1.1 2.6 1.0 0.0 1.1 2.6 1.0 0.0 1.1 2.6 1.0 0.0 1.0 0.0 1.1 2.6 1.0 0.0 1.0 0.0 1.1 2.6 1.0 0.0 1.1 2.6 1.0 0.0 1.0 0.0 1.0 0.0 1.0 0.0 1.0 0.0 1.0 0.0 1.0 0.0 1.1 2.6 1.0 0.0 1.0 0.0 1.0 0.0 1.0 0.0 1.0 0.0 1.0 0.0 1.0 0.0 1.0 0.0 1.</td><td>2006 2006 vulne 200 2006 vulne 200</td><td>2006 vent 2006 vent 10 0 213 54,00 855 255 250 251 254,00 855 255 250 251 254,00 855 255 250 251 254,00 251 254,00 250 250 251 254,00 251 255 255 255 255 255 255 255 255 255</td><td>0.06 0.006 0.006 0.001 0.010 0.010 0.011 0.010 0.011 0.010 0.011</td><td>0.00 0.000 mp 10 10 10 10 11 13 13 13 13 13 13 13 13 13 13 13 13 13 13 13 13 13 14 13 14 13 14 13 14</td><td>2006 vein 127 221 130 11 000 653 734 2006 vein 1091 4.19 1191 1191 0.00 653 653 653 653 653 653 653 653 653 653 653 653 753 734 11 0.00 153 665 753 734 11 0.00 153 665 753 734 11 0.00 153 665 733 734 11 0.00 153 665 734 744 734 734 744 743 73 73 73 73 73 73 73 73 73 73 73 74 745 74 745 74 745 74 745 74 745 74<!--</td--><td>2006 2006 etc. 229 277 6 0.00 213 73.45 9 0.001 223.45 7 0.001 223.45 7 23.45 7 0.001 223.45 7 23.45 7 23.45 7 23.45 23.45 7 23.45 7 23.45 <th2< td=""><td>2006 2006 rep 23.37 207 4677 7 587 596 123 2006 2006 rep 21 21 20 25 296 123 2006 2006 rep 7 1 15 319 10 20 205 123 2006 2006 rep 7 166 13 00 566 401 411 2006 2006 rep 131 153 152 13 00 562 401 411 2006 2006 rep 153 153 10 66 10 1053 2006 2006 rep 105 10 10 66 10 10 10 10 60 562 401 141 2006 2006 rep 2006 rep 2006 rep 562 10 10 60 652 421 411 10 60 652 10 10 65 10 10 10 65 1</td><td>2006 2006 erg 23.4 155 39.9 10 6.56 4.19 13.3 2006 2006 erg 2006 erg 2004 2006 10 14.11 15.3 158.4
40.11 14.11 15.6 40.11 14.11 15.6 40.11 14.11 15.6 40.11 14.11 15.6 40.11 14.11 15.6 40.11 14.11 15.6 40.11 14.11 15.6 40.11 14.11 15.6 40.11 14.11 15.6 40.11 14.12 15.6 40.11 14.12 15.6 40.11 14.12 15.6 41.20 11.3 05.6 41.20 14.</td><td>2006 2006 vela 1321 4459 9 000 8.55 71.56 22.15 2006 2006 vela 23.43 1154 1136 113 1136 23.25 21.66 23.15 23.16 20.06</td><td>2016 2006 <th< td=""><td>2006 2006 value 331 438 11 0.00 7.058 17.5 5.69 2006 2006 value 2005 2006 value 200 200 200 200 200 200 200 200 200 200 200 200 200 200 200 10 0.00 128 2520 630 410 2006 2006 value 200 10 0.00 128 2520 630 10 100 128 520 520 520 520 520 520 520 520 520 520 520</td><td>2006 2006 rep 2013 2016 rep 2016 rep 2011 rep 2013 rep 2014 rep 201</td><td>200 2006</td><td>2006 <th< td=""><td>206 2000 trg 2341 192 2360 1103 1161 1105 206 2000 trg 23.57 193 2174 11 14.48 1219 150 206 2000 trg 23.57 195 2174 11 14.48 219 150 206 2000 trg 23.57 195 2174 11 14.48 219 150 200 2000 trg 11.78 223 100 11.77 223 100 2174 11 14.48 219 150 200 2000 127 219 100 217 219 200 200 200 216 216 200 200 200 200 212 216 210 200 200 200 212 210 212 215 100 212 215 212 216 212 216 212 212 212 212 216 212 212 216 212 216 212<!--</td--><td>D00 D000 voit </td></td></th<></td></th<></td></th2<></td></td></thd<></thdiot<></td></td<> | Diot Diot <thdiot< th=""> Diot Diot <thd< td=""><td>Out Date with 7.2 140 717 11 0.00 711 236 000 D000 D000 000 1
 0 0 1.1 2.5 0.00 1.1 2.5 0.00 1.21 2.6 0.00 1.1 2.6 1.0 0.00 1.1 2.6 1.0 0.0 1.1 2.6 1.0 0.0 1.1 2.6 1.0 0.0 1.1 2.6 1.0 0.0 1.1 2.6 1.0 0.0 1.0 0.0 1.1 2.6 1.0 0.0 1.0 0.0 1.1 2.6 1.0 0.0 1.1 2.6 1.0 0.0 1.0 0.0 1.0 0.0 1.0 0.0 1.0 0.0 1.0 0.0 1.0 0.0 1.1 2.6 1.0 0.0 1.0 0.0 1.0 0.0 1.0 0.0 1.0 0.0 1.0 0.0 1.0 0.0 1.0 0.0 1.</td><td>2006 2006 vulne 200 2006 vulne 200</td><td>2006 vent 2006 vent 10 0 213 54,00 855 255 250 251 254,00 855 255 250 251 254,00 855 255 250 251 254,00 251 254,00 250 250 251 254,00 251 255 255 255 255 255 255 255 255 255</td><td>0.06 0.006 0.006 0.001 0.010 0.010 0.011 0.010 0.011 0.010 0.011</td><td>0.00 0.000 mp 10 10 10 10 11 13 13 13 13 13 13 13 13 13 13 13 13 13 13 13 13 13 14 13 14 13 14 13 14</td><td>2006 vein 127 221 130 11 000 653 734 2006 vein 1091 4.19 1191 1191 0.00 653 653 653 653 653 653 653 653 653 653 653 653 753 734 11 0.00 153 665 753 734 11 0.00 153 665 753 734 11 0.00 153 665 733 734 11 0.00 153 665 734 744 734 734 744 743 73 73 73 73 73 73 73 73 73 73 73 74 745 74 745 74 745 74 745 74 745 74<!--</td--><td>2006 2006 etc. 229 277 6 0.00 213 73.45 9 0.001 223.45 7 0.001 223.45 7 23.45 7 0.001 223.45 7 23.45 7 23.45 7 23.45 23.45 7 23.45 7 23.45 <th2< td=""><td>2006 2006 rep 23.37 207 4677 7 587 596 123 2006 2006 rep 21 21 20 25 296 123 2006 2006 rep 7 1 15 319 10 20 205 123 2006 2006 rep 7 166 13 00 566 401 411 2006 2006 rep 131 153 152 13 00 562 401 411 2006 2006 rep 153 153 10 66 10 1053 2006 2006 rep 105 10 10 66 10 10 10 10 60 562 401 141 2006 2006 rep 2006 rep 2006 rep 562 10 10 60 652 421 411 10 60 652 10 10 65 10 10 10 65 1</td><td>2006 2006 erg 23.4 155 39.9 10 6.56 4.19 13.3 2006 2006 erg 2006 erg 2004 2006 10 14.11 15.3 158.4 40.11 14.11 15.6 40.11 14.11 15.6 40.11 14.11 15.6 40.11 14.11 15.6 40.11 14.11 15.6 40.11 14.11 15.6 40.11 14.11 15.6 40.11 14.11 15.6 40.11 14.11 15.6 40.11 14.12 15.6 40.11 14.12 15.6 40.11 14.12 15.6 41.20 11.3 05.6 41.20 14.</td><td>2006 2006 vela 1321 4459 9 000 8.55 71.56 22.15 2006 2006 vela 23.43 1154 1136 113 1136 23.25 21.66 23.15
23.16 20.06</td><td>2016 2006 <th< td=""><td>2006 2006 value 331 438 11 0.00 7.058 17.5 5.69 2006 2006 value 2005 2006 value 200 200 200 200 200 200 200 200 200 200 200 200 200 200 200 10 0.00 128 2520 630 410 2006 2006 value 200 10 0.00 128 2520 630 10 100 128 520 520 520 520 520 520 520 520 520 520 520</td><td>2006 2006 rep 2013 2016 rep 2016 rep 2011 rep 2013 rep 2014 rep 201</td><td>200 2006</td><td>2006 <th< td=""><td>206 2000 trg 2341 192 2360 1103 1161 1105 206 2000 trg 23.57 193 2174 11 14.48 1219 150 206 2000 trg 23.57 195 2174 11 14.48 219 150 206 2000 trg 23.57 195 2174 11 14.48 219 150 200 2000 trg 11.78 223 100 11.77 223 100 2174 11 14.48 219 150 200 2000 127 219 100 217 219 200 200 200 216 216 200 200 200 200 212 216 210 200 200 200 212 210 212 215 100 212 215 212 216 212 216 212 212 212 212 216 212 212 216 212 216 212<!--</td--><td>D00 D000 voit </td></td></th<></td></th<></td></th2<></td></td></thd<></thdiot<> | Out Date with 7.2 140 717 11 0.00 711 236 000 D000 D000 000 1 0 0 1.1 2.5 0.00 1.1 2.5 0.00 1.21 2.6 0.00 1.1 2.6 1.0 0.00 1.1 2.6 1.0 0.0 1.1 2.6 1.0 0.0 1.1 2.6 1.0 0.0 1.1 2.6 1.0 0.0 1.1 2.6 1.0 0.0 1.0 0.0 1.1 2.6 1.0 0.0 1.0 0.0 1.1 2.6 1.0 0.0 1.1 2.6 1.0 0.0 1.0 0.0 1.0 0.0 1.0 0.0 1.0 0.0 1.0 0.0 1.0 0.0 1.1 2.6 1.0 0.0 1.0 0.0 1.0 0.0 1.0 0.0 1.0 0.0 1.0 0.0 1.0 0.0 1.0 0.0 1.
 | 2006 2006 vulne 200 2006 vulne 200 | 2006 vent 2006 vent 10 0 213 54,00 855 255 250 251 254,00 855 255 250 251 254,00 855 255 250 251 254,00 251 254,00 250 250 251 254,00 251 255 255 255 255 255 255 255 255 255 | 0.06 0.006 0.006 0.001 0.010 0.010 0.011 0.010 0.011 0.010 0.011
 | 0.00 0.000 mp 10 10 10 10 11 13 13 13 13 13 13 13 13 13 13 13 13 13 13 13 13 13 14 13 14 13 14 13 14 | 2006 vein 127 221 130 11 000 653 734 2006 vein 1091 4.19 1191 1191 0.00 653 653 653 653 653 653 653 653 653 653 653 653 753 734 11 0.00
 153 665 753 734 11 0.00 153 665 753 734 11 0.00 153 665 733 734 11 0.00 153 665 734 744 734 734 744 743 73 73 73 73 73 73 73 73 73 73 73 74 745 74 745 74 745 74 745 74 745 74 </td <td>2006 2006 etc. 229 277 6 0.00 213 73.45 9 0.001 223.45 7 0.001 223.45 7 23.45 7 0.001 223.45 7 23.45 7 23.45 7 23.45 23.45 7 23.45 7 23.45 <th2< td=""><td>2006 2006 rep 23.37 207 4677 7 587 596 123 2006 2006 rep 21 21 20 25 296 123 2006 2006 rep 7 1 15 319 10 20 205 123 2006 2006 rep 7 166 13 00 566 401 411 2006 2006 rep 131 153 152 13 00 562 401 411 2006 2006 rep 153 153 10 66 10 1053 2006 2006 rep 105 10 10 66 10 10 10 10 60 562 401 141 2006 2006 rep 2006 rep 2006 rep 562 10 10 60 652 421 411 10 60 652 10 10 65 10 10 10 65 1</td><td>2006 2006 erg 23.4 155 39.9 10 6.56 4.19 13.3 2006 2006 erg 2006 erg 2004 2006 10 14.11 15.3 158.4 40.11 14.11 15.6 40.11 14.11 15.6 40.11 14.11 15.6 40.11 14.11 15.6 40.11 14.11 15.6 40.11 14.11 15.6 40.11 14.11 15.6 40.11 14.11 15.6 40.11 14.11 15.6 40.11 14.12 15.6 40.11 14.12 15.6 40.11 14.12 15.6 41.20 11.3 05.6 41.20 14.</td><td>2006 2006 vela 1321 4459 9 000 8.55 71.56 22.15 2006 2006 vela 23.43 1154 1136 113 1136 23.25 21.66 23.15 23.16 20.06</td><td>2016 2006 <th< td=""><td>2006 2006 value 331 438 11 0.00 7.058 17.5 5.69 2006 2006 value 2005 2006 value 200 200 200 200 200 200 200 200 200 200 200 200 200 200 200 10 0.00 128 2520 630 410 2006 2006 value 200 10 0.00 128 2520 630 10 100 128 520 520 520 520 520 520 520 520 520 520 520</td><td>2006 2006 rep 2013 2016 rep 2016 rep 2011 rep 2013 rep 2014 rep 201</td><td>200 2006</td><td>2006 2006
 2006 2006 <th< td=""><td>206 2000 trg 2341 192 2360 1103 1161 1105 206 2000 trg 23.57 193 2174 11 14.48 1219 150 206 2000 trg 23.57 195 2174 11 14.48 219 150 206 2000 trg 23.57 195 2174 11 14.48 219 150 200 2000 trg 11.78 223 100 11.77 223 100 2174 11 14.48 219 150 200 2000 127 219 100 217 219 200 200 200 216 216 200 200 200 200 212 216 210 200 200 200 212 210 212 215 100 212 215 212 216 212 216 212 212 212 212 216 212 212 216 212 216 212<!--</td--><td>D00 D000 voit </td></td></th<></td></th<></td></th2<></td> | 2006 2006 etc. 229 277 6 0.00 213 73.45 9 0.001 223.45 7 0.001 223.45 7 23.45 7 0.001 223.45 7 23.45 7 23.45 7 23.45 23.45 7 23.45 7 23.45 <th2< td=""><td>2006 2006 rep 23.37 207 4677 7 587 596 123 2006 2006 rep 21 21 20 25 296 123 2006 2006 rep 7 1 15 319 10 20 205 123 2006 2006 rep 7 166 13 00 566 401 411 2006 2006 rep 131 153 152 13 00 562 401 411 2006 2006 rep 153 153 10 66 10 1053 2006 2006 rep 105 10 10 66 10 10 10 10 60 562 401 141 2006 2006 rep 2006 rep 2006 rep 562 10 10 60 652 421 411 10 60 652 10 10 65 10 10 10 65 1</td><td>2006 2006 erg 23.4 155 39.9 10 6.56 4.19 13.3 2006 2006 erg 2006 erg 2004 2006 10 14.11 15.3 158.4 40.11 14.11 15.6 40.11 14.11 15.6 40.11 14.11 15.6 40.11 14.11 15.6 40.11 14.11 15.6 40.11 14.11 15.6 40.11 14.11 15.6 40.11 14.11 15.6 40.11 14.11 15.6 40.11 14.12 15.6 40.11 14.12 15.6 40.11 14.12 15.6 41.20 11.3 05.6 41.20 14.</td><td>2006 2006 vela 1321 4459 9 000 8.55 71.56 22.15 2006 2006 vela 23.43 1154 1136 113 1136 23.25 21.66 23.15 23.16 20.06</td><td>2016 2006 <th< td=""><td>2006 2006 value 331 438 11 0.00 7.058 17.5 5.69 2006 2006 value 2005 2006 value 200 200 200 200 200 200 200 200 200 200 200 200 200 200 200 10 0.00 128 2520 630 410 2006 2006 value 200 10 0.00 128 2520 630 10 100 128 520 520 520 520 520 520 520 520 520 520 520</td><td>2006 2006 rep 2013 2016 rep 2016 rep 2011 rep 2013 rep 2014 rep 201</td><td>200 2006</td><td>2006 2006
 2006 <th< td=""><td>206 2000 trg 2341 192 2360 1103 1161 1105 206 2000 trg 23.57 193 2174 11 14.48 1219 150 206 2000 trg 23.57 195 2174 11 14.48 219 150 206 2000 trg 23.57 195 2174 11 14.48 219 150 200 2000 trg 11.78 223 100 11.77 223 100 2174 11 14.48 219 150 200 2000 127 219 100 217 219 200 200 200 216 216 200 200 200 200 212 216 210 200 200 200 212 210 212 215 100 212 215 212 216 212 216 212 212 212 212 216 212 212 216 212 216 212<!--</td--><td>D00 D000 voit </td></td></th<></td></th<></td></th2<> | 2006 2006 rep 23.37 207 4677 7 587 596 123 2006 2006 rep 21 21 20 25 296 123 2006 2006 rep 7 1 15 319 10 20 205 123 2006 2006 rep 7 166 13 00 566 401 411 2006 2006 rep 131 153 152 13 00 562 401 411 2006 2006 rep 153 153 10 66 10 1053 2006 2006 rep 105 10 10 66 10 10 10 10 60 562 401 141 2006 2006 rep 2006 rep 2006 rep 562 10 10 60 652 421 411 10 60 652 10 10 65 10 10 10 65 1 | 2006 2006 erg 23.4 155 39.9 10 6.56 4.19 13.3 2006 2006 erg 2006 erg 2004 2006 10 14.11 15.3 158.4 40.11 14.11 15.6 40.11 14.11 15.6 40.11 14.11 15.6 40.11 14.11 15.6 40.11 14.11 15.6 40.11 14.11 15.6 40.11 14.11 15.6 40.11 14.11 15.6 40.11 14.11 15.6 40.11 14.12 15.6 40.11 14.12 15.6 40.11 14.12 15.6 41.20 11.3 05.6 41.20 14. | 2006 2006 vela 1321 4459 9 000 8.55 71.56 22.15 2006 2006 vela 23.43 1154 1136 113 1136 23.25 21.66 23.15 23.16 20.06 | 2016 2006 <th< td=""><td>2006 2006 value 331 438 11 0.00 7.058 17.5 5.69 2006 2006 value 2005 2006 value 200 200 200 200 200 200 200 200 200 200 200 200 200 200 200 10 0.00 128 2520 630 410 2006 2006 value 200 10 0.00 128 2520 630 10 100 128 520 520 520 520 520 520 520 520 520 520 520</td><td>2006 2006 rep 2013 2016 rep 2016 rep 2011 rep 2013 rep 2014 rep 201</td><td>200 2006</td><td>2006 2006 2006 2006 2006 2006 2006 2006 2006
 2006 <th< td=""><td>206 2000 trg 2341 192 2360 1103 1161 1105 206 2000 trg 23.57 193 2174 11 14.48 1219 150 206 2000 trg 23.57 195 2174 11 14.48 219 150 206 2000 trg 23.57 195 2174 11 14.48 219 150 200 2000 trg 11.78 223 100 11.77 223 100 2174 11 14.48 219 150 200 2000 127 219 100 217 219 200 200 200 216 216 200 200 200 200 212 216 210 200 200 200 212 210 212 215 100 212 215 212 216 212 216 212 212 212 212 216 212 212 216 212 216 212<!--</td--><td>D00 D000 voit </td></td></th<></td></th<> | 2006 2006 value 331 438 11 0.00 7.058 17.5 5.69 2006 2006 value 2005 2006 value 200 200 200 200 200 200 200 200 200 200 200 200 200 200 200 10 0.00 128 2520 630 410 2006 2006 value 200 10 0.00 128 2520 630 10 100 128 520 520 520 520 520 520 520 520 520 520 520 | 2006 2006 rep 2013 2016 rep 2016 rep 2011 rep 2013 rep 2014 rep 201 | 200 2006 | 2006 2006 <th< td=""><td>206 2000 trg 2341 192 2360 1103 1161 1105 206 2000 trg 23.57 193 2174 11 14.48 1219 150 206 2000 trg 23.57 195 2174 11 14.48 219 150 206 2000 trg 23.57 195 2174 11 14.48 219 150 200 2000 trg 11.78 223 100 11.77 223 100 2174 11 14.48 219 150 200 2000 127 219 100 217 219 200 200 200 216 216 200 200 200 200 212 216 210 200 200 200 212 210 212 215 100 212 215 212 216 212 216 212 212 212 212 216 212 212 216 212 216 212<!--</td--><td>D00 D000 voit </td></td></th<> | 206 2000 trg
 2341 192 2360 1103 1161 1105 206 2000 trg 23.57 193 2174 11 14.48 1219 150 206 2000 trg 23.57 195 2174 11 14.48 219 150 206 2000 trg 23.57 195 2174 11 14.48 219 150 200 2000 trg 11.78 223 100 11.77 223 100 2174 11 14.48 219 150 200 2000 127 219 100 217 219 200 200 200 216 216 200 200 200 200 212 216 210 200 200 200 212 210 212 215 100 212 215 212 216 212 216 212 212 212 212 216 212 212 216 212 216 212 </td <td>D00 D000 voit </td> | D00 D000 voit |

Year Analyzed Ye	2006 2006 2006 2006 2006 2006 2006	2006 2006 2006 2006 2006 2006 2006 2006	2006 2006 2006 2006 2006 2006 2006	2008 2009 2009 2009 2009 2009 2009 2009	2006 2006 2006 2006 2006 2006	2006 2006 2006 2006 2006	2006 2006 2006 2006	2006 2005 2006 2006 2006 2006	2006 2006 2006 2006	2006	2005 2005 2006 2006 2006 2006	2006 2006 2006 2006	888888 888888 888888888888888888888888
Year Collected Epi Type	2006 vein 2006 vein 2006 vein 2006 vein 2006 vein 2006 vein 2006 vein 2006 vein	2006 rep 2006 rep 2006 rep 2006 rep 2006 vej 2006 vejn 2006 vejn	2006 vein 2006 vein 2006 vein 2006 vein 2006 vein 2006 rep 2006 rep	2006 rep 2006 rep 2006 rep 2006 rep 2006 rep	2006 vein 2006 vein 2006 vein 2006 vein 2006 vein 2006 vein	2006 vein 2006 vein 2006 vein 2006 vein 2006 vein	2006 vein 2006 vein 2006 vein 2006 vein 2006 vein	2006 vein 2006 vein 2005 vein 2006 vein 2006 vein	2006 skarn assoc. 2006 skarn assoc. 2006 skarn assoc. 2006 skarn assoc.	2006 skarn assoc. 2006 skarn assoc. 2006 skarn assoc. 2006 skarn assoc.	200b starm assoc. 2006 starm assoc. 2006 starm assoc. 2006 vein 2006 vein 2006 vein	2006 vein 2006 vein 2006 vein 2006 vein 2006 vein	2006 vein 2006 vein 2006 vein 2006 vein
Na	36 85 137 288 288 288 69			56			550 402 148 148	385 7 7 8 12 8	:				
ЗW	465 459 698 1494 896 896 879 1107 879 1107 1247			2134 2030 1936			724 698 597 2202 1090	319 572 505 505 505 505	ł				
	25.05 24.72 25.69 25.19 25.19 25.53 24.58 24.58 24.58 23.24			24.63 26.51 26.12 26.12			21.07 21.07 22.33 23.33 23.33 23.33 23.33 23.33 23.33 23.33 23.33 23.33 23.33 24.60 23.33 24.60 25.33 25.35 25.55	2461 2461 26.92 26.93					
×	11 23 23 23 23 23 23 23 23 23 23 23 23 23			163 46 3545 35				3866888 8668888 86688888 8668888 86688 866888 866888 8668888 8668888 866888 866888 866888 866888 866					
ឹ				4885			888888	12222323	1				
τi	23 23 23 22 22 23 23 23 23 23 23 23 23 2	3165 3165 3165 3165 3165 3165 3165 3165	18.89197.29 28.89197.29 288			285 216 395 216 295 40				272 218 1910 1910	1329 1478 2119 2119 847	535 541 2029 541 385 385	880 1039 1233 1039 1039 1039 1039 1039 1039 1039 10
>	151 151 152 153 154 154 154 154 154 154 154 154 154 154												
Ma	51 4053 58 4402 58 4402 58 1771 58 1771 58 3342 5171 2510 57 2349 57 2349 57 2349 57 2349 57 2349 50 1852 59 1852												
Fe													
C.	9 9 9 5 5 5 5 9 9 9 9 7 9 9 9 9 9 9 9 9 9 9 9 9 9 9 9				00 0 0 0 0 0 0 0 0 0 0 0 0 0 0 0 0 0 0			7 9 9 27.9 27.9				2 2 853 2 49853 2 5339 5 5 5 5 5 5 5 5 5 5 5 5 5 5 5 5 5 5 5	
a Zn	1327 1327 1476 2373 2373 1360 1020 11274 11274 11278 11278 11278 11278 11278		0000 1537 0000 1537 00000 1537 000000000000000000000000000000000000					14.34 14.34 13.99 12.128				0 28.99 3 28.53 9 127.22 8 29.03 8 20.03 8 20.	
ß	24 4 2 8 8 8 9 2 4 4 2 8 8 9 2 4 4 5 8 8 9 2 4 4 5 8 8 9 2 4 4 5 8 8 9 2 4 4 5 8 8 9 2 4 4 5 8 8 9 2 4 4 5 8 8 9 2 4 4 5 8 8 9 2 4 4 5 8 8 9 2 4 4 5 8 8 9 2 4 4 5 8 8 9 2 4 4 5 8 8 9 2 4 4 5 8 8 9 2 4 4 5 8 8 9 2 4 4 5 8 8 9 2 4 4 5 8 8 9 2 4 5 8 9 2 4 4 5 8 9 2 4 5 8 9 2 4 5 8 9 2 4 5 8 9 2 4 5 8 9 2 4 5 8 9 2 4 5 8 9 2 4 5 8 9 2 4 5 8 9 2 4 5 8 9 2 4 5 8 9 2 4 5 8 9 2 4 5 8 9 2 4 5 8 9 2 4 5 8 9 2 4 5 8 9 2 4 5 8 9 2 6 8 9 2 4 5 8 9 2 2 4 5 8 9 2 2 4 5 8 9 2 2 4 5 8 9 2 2 4 5 8 9 2 2 4 5 8 9 2 2 4 5 8 9 2 4 5 8 9 2 2 4 5 8 9 2 2 4 5 8 9 2 2 4 5 8 9 2 4 5 8 9 2 2 4 5 8 9 2 2 4 5 8 9 2 4 5 8 9 2 4 5 8 9 2 4 4 5 8 9 2 4 5 8 9 2 4 4 5 8 9 2 4 4 5 8 8 6 6 6 6 6 6 6 6 6 6 6 6 6 6 6 6 6	5 5 5 5 5 5 5 5 5 5 5 5 5 5 5 5 5 5 5	- 4 8 C 6 C 7 7 7 7 8 C 8 C 8 C 8 C 8 C 8 C 8 C 8	4 11.98 6 11.98 6 12.26 7 24.24 7 26.24 7 26.24 26	199449944 199449944	54.61 58.17 58.09 58.17 50.69 55.36 50.69 55.36	2514 2514 2514 2514 2514 2514 2514 2514	22 22 22 22 22 22 22 22 22 22 22 22 22					
As	42.04 41.12 52.23 98.82 97.95 98.82 97.95 98.82 97.95 97.95 97.95 97.95 97.95 97.05 97.95 97.05		19.02 19.02 19.02 21.58 28.54 28.15 32.14 28.15 32.14 80.80 80.80	36.02 48.82 32.14 80.80 36.02	48.82 49.83 17.80 44.95 37.05 37.05	40.80 41.55 81.69 81.09 79.93 78.74	49.83 17.80 44.95 37.05	03.58 40.80 81.69 81.69 79.93	38./4 6.68 8.10 8.10 6.14	653 653 000 653 000	9.01 12.52 2.80 0.00 71.88	84.52 83.57 53.17 95.14 88.50	76.43 69.26 92.29 65.85
s	565.83 795.34 820.96 342.10 445.85 584.47 552.84 401.03 533.38 533.38	170.01 320.97 798.23 343.72 343.72 380.60 314.42 314.42	579,55 498,44 498,44 439,81 624,18 572,58 572,58 618,20	424.95 572.58 618.20 424.95	468.09 652.90 378.98 468.96 416.69 677.80	502.77 713.08 529.98 529.98 505.47	652.90 569.51 378.98 468.96 416.69	627,89 502,77 713,08 488,37 505,47 505,47	222.16 748.59 966.94 373.45 604.54	765.48 384.54 192.32 124.62	692.15 851.89 534.21 764.70 735.95	645.78 614.08 351.62 568.20 542.68 592.11	532.90 482.32 418.65 418.65
×	53.25 25.50 18.96 18.96 10.32 10.32 10.32 10.32 10.47 8.97 7.45 8.97 7.45 8.97 7.45 8.97	22.72 23.09 46.32 32.05 4.93	2326 2326 2327 2327 1372 1372 1372 1372 1372 1372	1923 131 11.10 5.67 1923	151 4733 41.18 11.26 11.26	56.68 56.68 26.35 10.27 12.21	47.33 37.57 41.18 49.64	28.57 56.68 47.00 26.35 10.27 12.21	2692 2012 2012 2012 2012 2012 2012 2012 20	4.68 2.43 8.46 4 11.36 11 8.14 12 8.14 12	2.00 5.61 5.61 19.56 50.90	36.14 35.61 13.61 17.85 12.29 29.01	16.11 27.02 2 28.71 1 20.27 4 20.27 4 65 84
Zr M	2.12 2.12 2.12 2.100 2.100 1.2,46 2.12 2.23 2.100 1.2,46 2.12 2.12 2.12 2.12 2.12 2.12 2.12 2.1	10000000000000000000000000000000000000	222 0 0 0 0 0 0 0 0 0 0 0 0 0 0 0 0 0 0	234 01 086 01 129 234 01	0.86 80.80 04 75.29 0.0 75.29 0.0 75.29 0.0 75.29 0.0	47.75 0.00 98.10 0.00 11.08 0.00 10.24 0.00 17.51 0.00	80.80 91.83 75.29 3.90	45.21 98.10 98.10 11.08 11.08	291 992 0.0 1833 0.0 1833 0.0 1833 0.0	25.20 0.0 3.93 0.0 12.47 0.0 10.65 0.00 0.0 10.65 0.00 0.0 10.65 0.00 0.00 0.00 0.00 0.00 0.00 0.00	233.73 0.00 20.45 0.00 2.48 0.00 5.03 0.00 6.44 0.25	6.37 0.00 4.63 0.00 2.36 1.19 1.05 0.00 1.89 0.00 1.89 0.00	7.30 0.2v 8.47 0.00 8.45 0.00 1.46 0.00 650 0.00
Mo Sn	202 2 2 2 2 2 2 2 2 2 2 2 2 2 2 2 2 2 2	5554454 5554 5554 5554 555 555 555 555	000 552 000 552 000 551 000 513 000 513 000 513 000 551 000 551 000 551 000 551 000 551 000 551 000 551 000 551 000 551 000 552 000 555 000 555 0000 0000 00000000	454 336 335 454 454 431	3.86 7.50 6.20 6.20 6.20 6.20	572 596 505 505 505	7.08 6.02 6.20 6.20	572 572 533 537 505 505 505	3.92 0.00 0.88 1.748 1.77	121 230 337 347	1.73 0.00 0.39 3.74	3.87 3.92 4.15 4.15 7.14 7.14 7.14 7.14	4.70 15.27 6.03 4.95
ß	15.12 15.12 15.15 15.15 21.00 2.63 2.63 2.63 10.09 11.44 8.91 8.91 8.91 8.91 8.91	0.68 2.38 2.38 2.38 2.38 2.38	201 1.61 1.83 1.83 1.98 1.98 9.08	7.41 3.66 9.08 10.89 7.41	3.66 17.79 5.01 4.19 6.01	8.30 14.30 10.66 10.66	17.79 5.01 4.19	20.68 8.30 10.06 10.06	1.83 19.69 0.00 0.61 0.76	5 9 7 F F	12 12 12 12 12 12 12 12 12 12 12 12 12 1	6.76 6.50 3.89 6.85 3.62 3.62	5 2 2 5 2 6 2 9 2 9 2 9 2 9 2 9 2 9 2 9 2 9 2 9
Ba	131 107 107 106 116 107 106 116 107 107 107 107 107 107 107 107 107 107	0.80 12,40 19,67 1.25 0.71 0.78	1.10 5.35 3.49 5.82 5.82 5.82 5.82 5.82 5.82 5.82 5.82	20.47 5.82 5.82 20.47 20.47	146 2.73 8.16 2.83 2.83 2.83 2.83 2.83 2.83 2.83 2.83	3.39 3.39 3.18 3.18	2.73 6.71 8.16 2.83 7.27	7.84 3.94 3.39 3.83 3.18	3.79 1.89 0.74 1.20	2.57 0.74 8.29 4.87	2.31 0.65 5.26 5.26	6.15 6.13 6.87 5.59 5.59 5.59	5.36 6.14 5.63 14.26
La	2108 1256 705 529 529 508 508 508 529												
Ce	3737 2495 2495 2495 2444 2444 2444 2125 3125 3125 3125 3125 3125 3125 3125												
Pr	124 124 125 125 125 125 125 125 125 125 125 125												
S PN	37112 23718 672 672 1046 1046 118 305 118 118												
Sm Eu	854 0.78 4.50 0.78 3.17 0.31 1.42 0.50 1.42 0.50 1.42 0.50 1.42 0.50 1.02 0.45 0.46 0.48												
e Gd	244 244 244 244 244 244 244 244												
â	00000000000000000000000000000000000000	640600000 58060040 54080888	8 4 4 5 5 5 6 7 6 9 7 7 6 9 7 7 7 7	26 0 0 0 0 0 0 0 0 0 0 0 0 0 0 0 0 0 0 0	 2 0.23 2 30 8 75 8 75 1 43 1 143 1 239 	901 1907 1908 1908 1908 1908	2.39 11.43 11.43 11.43 11.43	441 9.07 3.61 1.95 1.95	0.91 0.39 0.39 0.39 0.34 0.35	0.28	0.24	2.251 2.251 2.208 2.251 2.08	3.11 5.12 5.12 5.12
5	4	0120 0120 0120 0120 0120 0120 0120 0120	1022333 112233 1123 1123	208 0.51 0.51 0.51 0.51 0.51 0.51 0.51 0.51	0.25 4.61 3.81 5.60 5.60 5.60 1.24	5 2 2 5 2 1 2 2 5 2 1 2 2 5 2 1 2 2 5 2 1 2 2 5 2 1 2 2 5 2 1 2 2 5 2 1 2 2 5 2 1 2 2 2 2	5.60 5.60 1.24 1.24	2.80 5.48 5.25 2.59 1.21 1.21	1.11 0.63 0.43 0.16	0.49	0.00 0.40 0.54 0.54 0.54 0.54	3312 3312 141 141 141	1.62 3.37 2.38 2.38
Yb L	4.11 0 1.206 0 1.39 0 1.37 0 0.88 0 0.88 0 0.88 0 0.98 0 0.99 0 0.90 0 000 0 000 0 000 0 0000000000	446666466 26666666666666666666666666666	3.04 0. 2.73 0. 2.74 0. 2.75 0	120 00 00 00 00 00 00 00 00 00 00 00 00 0	0.0 4.32 0.1 4.41 0.6 4.61 0.6 5.71 0.5 0.93 0.1	3.14 0.4 5.24 0.8 2.46 0.6 0.95 0.1 1.52 0.2	1.29 0.2 4.32 0.5 4.41 0.6 4.41 0.6 5.71 0.5 5.71 0.5 0.5 0.5 0.5 0.5 0.5 0.5 0.5 0.5 0.5	3.14 0.49 5.24 0.87 4.66 0.69 2.46 0.46 0.95 0.14 1.52 0.25	1.29 0.2 1.26 0.26 0.26 0.26 0.26 0.26 0.26 0.26 0	0.55 0.00	0.41 0.07 0.71 0.10 3.36 0.57 0.11 3.36 0.56	2.11 0.33	1.36 0.21 3.52 0.51 3.54 0.51 2.69 0.35
Lu Pb	0.034 3556 0.034 3556 0.034 3773 0.012 3370 0.012 2344 0.012 23484 0.012 23484 0.012 23484 0.012 23484 0.012 23484 0.012 23484	8 2 2 2 2 2 2 2 2 2 2 2 2 2 2 2 2 2 2 2	51 22 33 25 21 35 25 21 26 25 2	8 8 8 9 8 8 8 8 8 8 8 8 8 8 8 8 8 8 8	2000 2000 2000 2000 2000 2000 2000 200	80.888 80.8888 80.88888 80.8888					5.10 5.10 5.10 5.10 5.10	32.81 30.58 22.69 22.69	21.12
B	0.05		8 0.02 5 0.12 5 0.15 9 0.03 8 0.00 8 0.00 9 0.00 00 00 00 00 00 00 00 00 00 00 00 00								0.05 0.05 0.05 0.05 0.05 0.05 0.05 0.05	640 640 640 640 640 640 640 640 640 640	0.35

Appendix 2.7 – Individual laser ablation-inductively coupled plasma mass spectrometry spot analyses of plagioclase (LA-ICPMS) generated for this thesis. All values reported in ppm; blank values indicate below detection limit concentrations.

Th U	1 1 1 1 1 1 1 1 1 1 1 1 1 1 1 1 1 1 1	0.15 0.08 2.63 0.47 2.60 0.14 0.76 0.11 0.08 0.03 0.12	0.42 0.42 0.06 0.03 0.02 0.02 0.02 0.01 0.01 0.01 0.01 0.01	0.11 0.06 0.02 0.02 0.02 0.02 0.02 0.02
Pb Bi	0 000 0 000		14.00 1.68 1.68 2.566 1.108 4.76 0.02 5.57 5.57 5.57 5.55 5.55 5.55 5.55 5.5	2.256 11.77 11.77 2.125 6.654 6.654 4.407 4.404 4.404 4.413 6.888 8.896 6.888 6.888 6.888 6.656 6.553 6.5556 6.55566 6.5556 6.5556 6.5556 6.55566 6.5556
Dy Er Yb Lu	L L <thl< th=""> <thl< th=""> <thl< th=""> <thl< th=""></thl<></thl<></thl<></thl<>	0.42 0.39 0.35 0.06 0.25 0.20 0.54 0.10 0.18 0.15 0.27 0.04 0.10 0.09 0.47 0.15 0.01	9.27 5.11 5.03 0.80 0.72 0.67 1.16 0.18 0.10 0.09 0.07 0.01 0.03 0.03 0.00 0.07 0.03 0.03 0.00 0.01 0.03 0.05 0.01 0.03 0.06 0.01	0.02 0.14 0.04
P9	0.26 0.26 0.05 0.004 0.01 0.01 0.01 0.01 0.02	0.44 0.27 0.27 0.27	0.43 0.43 0.00 0.00 0.00 0.00 0.03	0.11 0.16 0.10 0.10
Eu	0.023 0.027 0.027 0.027 0.027 0.027 0.028 0.015 0.015 0.028 0.028 0.028 0.028 0.028 0.028 0.028 0.028 0.028 0.028 0.028 0.028 0.028 0.028 0.028 0.028 0.028 0.028 0.027 0.0000000000			$\begin{array}{c} 0.52\\ 0.63\\ 0.63\\ 0.52\\ 0.52\\ 0.52\\ 0.58\\$
Sm			0.50 0.50 0.21 0.14 0.14 0.03	0.12 0.19 0.19 0.20 0.13
PN				0.54 0.77 0.77 0.77 0.77 0.77 0.77 0.99 0.99
Å.				0.36 0.29 0.29 0.21 0.25 0.25 0.25 0.25 0.25 0.25 0.25 0.25
రి			o.	7.17 7.17 7.17 7.17 7.17 7.17 7.17 7.17 6.94 7.17 6.94 7.17 6.94 7.17 6.94 7.17
La	99-959099959999995999979494949		4	446 426 426 426 426 427 428 448 </th
Ba		215.34 337.75 539.66 539.66 195.24 195.24 132.66 132.66 2009.50	5484,6 641,6 641,5 783,4 783,4 783,4 783,4 783,4 125,5 116,5 116,5 116,5 116,5 116,5 116,5 116,5 116,5 116,5 116,5 116,5 116,5 116,5 116,5 116,5 116,5 116,5 116,5 112,5 11,5 11	143.63 152.81 152.81 152.81 147.64 147.64 147.32 126.74 96.72 96.72 96.72 96.72 96.72 97.23 97.24 97.2
Sb		=	1 3.29 1.0.87 1.0.4 1.0.4 1.0.8 1.0.	
Sn		(4	0.20 0.20 0.20 0.20	0.81
Mo		2.03 2.03 2.03 2.03 2.03 2.03 2.03 2.03		0.28
Z		00 m m		0.10 0.10 0.10
Y	76 2265 76 2265 76 2265 76 2265 76 2265 70 223 70 223 70 003 70 0000 70 00000 70 0000 70 0000 70 0000 70 0000 70 0000 70 0000000000			
Sr	495.76 495.76 5 495.731 6 857.31 74283 857.31 71326 1013.26 71326 1112.52 71326 1112.52 71356 1516.47 1015.07 1015.07 11516.44 1516.44 11516.44 1536.35 11516.44 1536.35 11516.44 1536.35 11516.44 1536.35 11516.44 1536.35 11516.44 1536.35 11516.44 1536.35 11516.44 1536.35 11516.44 11236.35 11516.44 11236.35 1149.32 1149.32 1149.32 1149.32 1129.44 1129.44 1129.44 1129.44 1129.41 1129.47 1129.41 1129.47 1129.41 1129.47 1129.41 1129.47	206.0 234.0 250.2 250.2 250.2 1001.5 277.8 271.1	3679 36622 26222 2622 2869 2842 4384 43845 2542 13585 32055 13585 13585 13585 135857 135857 135857 135857 135857 135857 135857 135857 1357757 1357757 1357757 1357757 13577577 1357757777777777	1161.52 910.52 901.52 901.52 1252.57 1252.57 1252.54 1252.54 1252.54 1252.54 1121.51 1056.11 1056.51 1040.17 931.83 11040.17 931.83 11602.86 11602.86 11602.86 11675.56 11755.56 117555.56 11755.56 11755.56 11755.56 11755.56 11755
As			4.80 4.80 4.09 4.09 1.33 1.33 1.33 1.33 1.33 1.33 1.33 1.3	
G	550 18/95 551 18/95 551 18/95 551 18/95 551 18/95 551 18/95 552 18/57 552 18/57 552 18/57 553 18/57			
Zn		881 8 8 8 8 8 8 8 8 8 8 8 8 8 8 8 8 8 8	234.32 234.32 234.32 24.08 9.77 55.39 6.95 55.39 6.95 55.39 6.95 2.87 2.87 2.87 2.87 2.87 2.87 2.87 2.87	
õ	ğ	8.12 8.12 8.12 8.12 1.55 1.0 1.0 1.0 1.0 1.0 1.0 1.0 1.0 1.0 1.0	0.02 2.18 0.05 0.05 0.05 1.19 1.19	12.16 19.48 1.73 1.73 1.47 1.47 1.47 1.47
Fe	1274.72 5589.24 14564.93 14564.93 6409.64 7123.96 640.90 3121.04 760.75 1038.20 1177.93 780.75 1177.93 1177.93 780.75 1177.93 780.75 1177.93 780.75 1177.58 1076.19 1076.19 1076.19 1076.19 1076.12 1076.12 1076.12 1076.12 1077.13 10	998.17 1695.29 1174.42 3231.90 3878.80 3878.80 3878.80 1164.75 5909.29 11603.59 991.22	13187.18 51161.67 31353.58 21254.76 47132.20 111673.01 1930.64 1930.64 1930.64 1945.04 13945.04 13945.04 13945.04 1391.30	1838.48 1831.48 1948.14 1948.14 1559.28 1559.28 1654.27 1610.46 1654.27 1610.46 1619.15 2011.82 2011.8
Wn	2005.35 2155.75 2155.75 2155.75 20045 2005 200	159.95 390.90 54.97 54.97 107.57 192.68 63.56 63.56 63.56 63.56 63.56 63.56 63.56 021.43 021.43	583.21 (876.97 455.98 99.64 41.02 22.38 22.38 22.38 22.38 22.38 22.38 22.38 22.38 22.38 22.38 22.38 22.38 22.36 22.38 22.38 22.36 22.38 22.38 22.36 23.50 23.50 23.50 23.50 24.50 25 24.50 25 24.50 25 24.50 25 24.50 25 24.50 25 24.50 25 25 25 25 25 25 25 25 25 25 25 25 25	y 200 5,46 5,46 33,11 33,134 34,13434,134 34,134 34,134 34,13434,134 34,134 34,134 34,134 34,134 34,13434,134 34,134 34,134 34,13434,134 34,134 34,134 34,13434,134 34,134 34,134 34,13434,134 34,134 34,13434,134 34,134 34,13434,134 34,134 34,13434,134 34,134 34,13434,134 34,134 34,13434,134 34,134 34,13434,134 34,13434,134 34,134 34,13434,134 34,13434,134 34,134 34,13434,134 34,13434,134 34,134,13434,134 34,134,13434,134,134,134,134,134,134,134,134,134,1
Α		5.97 39.58 11.04 20.30 2.57 2.57 9.55 9.55		0.28 2.13 4.17 2.13 0.82
ii	9909 9909 9102 9112 912 91	2.65 5.13 5.13 7.15 7.15 7.15 7.15 7.15 7.15	2 5 1 2 1 2 8 8 7 2 1 2 8 9 2 2 9 2 9 2 9 2 9 2 9 2 9 2 9 2 9	12325888888686698488888888888888888888888888
Ca	108282 233 1187466 101 1187466 101 23383 1 23383 1 23383 1 23384 1 23409 3 38863 1 38863 1 38863 1 38863 1 38863 1 38863 1 38863 1 38863 1 38863 1 38863 1 38863 1 38863 1 38863 1 38863 1 39205 3 54087 3 54087 3 54081 5 54081 5 54081 5 54081 5 54083 5 53243 5 53243 5 533243 5 <t< th=""><th></th><th></th><th></th></t<>			
×	12627 11 11567 10 11566 11 11566 11 11566 10 11566 10 11566 10 11566 10 11566 10 119316 337 119316 337 119316 337 119316 337 119316 337 119316 337 119316 337 119316 3323 119318 56 119318 56 119318 56 119318 56 119318 56 119318 56 119318 56 11938 56 11938 56 11938 56 11938 56 11938 56 11938 57 11938 57 11938 57 11938			
VI				
	<u>EEEEEZEEEZZZZZZZZZZZZZZZZZZZZZZZZZZZZ</u>			
Mg				
R	24965 104455 57127 50942 55292 55292 55292 86036 7036 443877 446666 7036 443877 446666 7036 7036 448578 446666 7036 7036 7036 7036 7036 7036 7036	3475 3082 3398 3398 3398 4721 3024 5724 8764 8764 8764 7317	734 7221 8969 8969 7024 7024 10494 10494 49699 44044 44521 44521 44521 50455 50455	74711 74711 6625 6903 49805 4727 4605 38865 38865 38865 38865 49745 550766 49745 550215 5505 550
Date Collected	22 22 22 22 22 22 22 22 22 22 22 22 22	00 00 00 00 00 m m m m m	20.00.00.00.00.00.00.00.00.00.00.00.00.0	
Mineral	place place	plag plag plag plag plag plag plag	plag plag plag plag plag plag plag	yara piag piag piag piag piag piag piag pia
Sample #	353226 353226 353226 353226 353226 353226 353226 353226 353226 353226 353226 353219 353419 353419 353419 353419 353419 353419 353419 353419 353419 353419 353419 3534100 3534100 3534100000000000000000000000000000000000	354510 354510 354510 354510 354510 354510 355195 355195	355195 355195 355195 355195 355195 355195 355195 355195 355195 355195 355195 355195 355195 355195 355195 355195 355195 8A08GS019 BA08GS0	RAMBCS019 BAMBCS019 BAMBCS019 BAMBCS019 BAMBCS019 BAMBCS015 BAMBCS

continued	
2.7	
Appendix	

Th U									0.14 0.10				0.03									0.40 0.15							0.10 0.05		0.03	0.02										0.03 0.02		0.59 0.24		0.07	10.0 10.0	000			
ä									0.06												0.03										0.04													10.0		01.0					
4ª	6.47 6.44 6.44	6.03	5.86	5.75	4.80	4.67	4.50	3.94	6.56	4,90	3.91	3.04	5.33	5.19	4.89	4.76	4.68	434	3.75			431	5.59	5.36	4.45	4.45	4.20	3.72				5.93	6.28	6.23	6.03	5.80	5.77	5.87	5.74	5.69 5.49	5.14	5.06	7.21	3.27	8.89	6.09 6.09	6.11	3.15	0.54	0.43	0.39
b Lu																					0 0.06	~								0.02	4 0.03											0.02		0.03		_		000			
Er Yb																					0.29 0.50							0.14		0.06	0.21 0.14												100		24 0.04	70.0 20.0 10.0					
Dy												0.06										n 200						0.35 0.		0.15 0.											202	0.06	00.0		0.06 0.0					0.12	
в												0.09					0.10		60'0		0.49		0.11					0.78		0.18					110	11.0						0.11 (0	0.16 (0.04	10.0			0.13 0	
Eu	0.34 2 0.47 2 0.45	7 0.42	0.36	0.43	110	0.32	0.27	0.12	0.16						0.40)	0.54	0.41		0.45		0.57	0.51	0.52	0.39	0.52					0.41					0.42				0.43	0.45	0.34			0.24				0.13	0.13
Sm	3 0 0.12 9 0.12					2.	4	4	6		0.10 0.10			0.18	2 0.17	2			~		4.0					10		0.00		0.32	0.52				0.08			0.16		0.11		0.17		0.26				90'0		0.19	
PN	55 0.83 11 0.80 18 0.89					9 0.72																																				13								0.88	
ч Ч	19 0.35 91 0.41 43 0.48					11 0.29																																				0.45								0.17	
La	4.85 5.19 5.71 5.91 5.31 6.43							67 67 67	28 1.4	74 0. 15 0.1	40 0.0 78 6.5	27 4.5	28 6.6	25.25	94 4.6	17 44 50 44	79 4.6 19	85 4.4	35 4.6	31 4.2	96 102 7 6 6	20 07 20 07	30 6.9	18 45 10 45																		6 6.14									
																														46 5.00												45 4.66							-	9 0.95 2 0.48	-
Ba	115.09 105.37 88.04	16 86	86	242		462	26				181.	77.	26	119.	126.	137.83	134.	128.	182.	120.	102.	105.	159.53	263.	148	113.	126.	4700.0	134.	110.	128.	98.4	103.4	6, 5	787	87 87 87 87 87 87 87 87 87 87 87 87 87 8	. 66	118.5	126.1	114.0		206.45	103.0					116.4	13.4	2.5 8.8 8.8	11.7
e Sb		0.50			0.35	0.65			0.89	0.4		0.48	02.0	2				27		t	2 8	3									,	ç									0 0 30		r	7 0.19	0.46	0.18		_			5
Mo Sn		0				0						0.	ć	ò				0.54			1410 8210	5										9970									0.40	5		1.25 0.27				17:0			0.47
z.									0.14	61.						0.07			10			0.63						0.34	2								0.00	3			0.45	2	č		83	3 8	0.07				ß
7	80	0.05		0.22		0.17					5 =	0.34	52 53	28			2 65								12	83	29 ¥	2.03 0		3	3.18	8	0.07	<u> </u>	4 %	8			ç	z z			a c			1 126	ч,	t vo	vo e	'n	7 0.25
			101				5 R																	7 G														76 0.05	82	88 0.0	16 0.0	32 0.24	20 0.0 20 0.0	12	6 6 6 6 7 6	88	85 0.0	000	80.00	20 80 80	12 0.07
	1331.97 1554.55 1523.78	1604	1460	813		1126	2717	892	606	1407	1257	1377	1391	1219	1195	1100	1135	1039	1041	868	820	1549	1216	1169	1189.	1001	854	1556.	936.	1336.	1310.	1400.	1489.	1430.	1417.	1581.	1424	1319.	1578.	1264	1300.	1320	1452.				1355.8	895.0	8502	697.9	732.4
As As	20 F	8 15	5 8	3.2	38 2.21	38	: 5	0	5 5	7 2	1 00	9	<u>x</u>	2 99	9	e ye	.4	6		2 0	0 4	- vo	× •	v	4	4 (NO		00		<i>∞</i> ,	1	4,	et r	< .		- +t	5	~ ~		~ ~		~ ~	0.71		0.94			_		
Ca	78 22.84 28 23.00 63 22.43	38 242	59 20.4	61 30.	07 31.8	18 23.7	51 25.5	41 24.0	22 31.2	12 23.3	69 27.8	35 23.3	35 23.8 58 25.6	71 24.4	43 21.5	11 26.5 38 24.6	51 25.6	10 23.7	79 26.7	8777 Q7	5 23.3	88 243	33 24.5	52 25 2	51 27.3	9 23.0	25.2	4 36.4	0 22.9	5 23.1	7 23.2	3 22.5	4 22.9	0 22.0 3 22 0	6 21.J	0 24.2	9 21.7	1 24.0	3 25.5(1 2430	1 22.55	3 22.69	2 23 87	34.01 0	7 17 7 7 17 7 7 17 7	8 20.75	21.15	2 18.15	5 17.80	15.13	5 16.73
νZ	1.78 3.28 3.63	t (i	vie	i fé	4	4 v	. 41 . 41	1	Ξ.8	ξ e			m d	r m	4	ų 4	5	2				4	4.0	0.4	9	4.			4.0				66		7 6	- C1 -	- 7 2 4 2 4	4.0	с, с Г, с	3.4								16	66	4 6 T	1.5
3											2.97									55.9								1.39			5C C										17.55			2.14							
	949.31 1201.09 999.99																																																		
Mn	32.68 22.13 27.22	23.50	21.96	273.95	35.86	473.53	60.24	44.56	246.32	28.71	25.12	38.17	43.59	35.98	37.46	40.87	39.19	36.07	30.42	030.07	44.39	36.27	32.10	32.64	36.31	39.39	51.93	200.56	41.70	33.91	407.55	23.95	24.43	10.22	27.78	26.39	21.09	36.23	31.89	28.06	32.54	32.69	20.86	864.36 00.24	41.35	67.18	38.00	63.47	34.92	29.27	33.31
>					0.45		1.35		10.04 5.65			0.33			0.20			0.25										8.17 L			3.07										0.18			6.77 3						0.61	
=	26.80 32.85 41.20	37.43	31.67 28.66	50.52	5.99	32.03 16.65	4.82	9.83	11.57	41.56	56.03	96.26 50.30	54.87	42.67	43.92	37.50	2.51	1.97	51		5	86	45.58	40.79	58.04	43.87 38.63	49.15	28.69	71.08	41.96	43.94	32.73	37.21	26.49	27.65	47.37	27.73	35.03	69.42 39.33	32.16	9 8	41.80	0, 8I	06	1 2	23	2i f	17	z s	19	59
5	2 57615 9 59012 69254	1441	51676 51639	6364	57675	1414	4398	1167	7619 3485	4935	2797	5305	4154	8423	6206	1968	0134	2715	2227	2001	8861	2698	1680	3867																											
4	2402 5 2399 5 1543 6	2066 6	2348 t 2077 6	14824 6	34040 5	16449 8 1496 7	5829 7	2014 7	3385 7	1206 6	5805 6	630 7	1688 7	2515 6	2453 6	2422 6:	2385 7.	4539 6.	7812 5.	35836 32	1619 7	2824 6	2421 6	3553 62	2505 6	1833 6. 2634 6.	12864 51	39748 64.	2450 6.	1337 6.	4014 75 2253 65	2070 55	1935 60 2018 60	1778 62	2270 61	1582 65	11691	2010 65	2352 65	1307 66	1870 65	4838 65	2450 58	7784 65	2299 60.	2718 54	2290 60	8994 52	203 105 1370 08/	111 021	157 103
R	5 144000 1 144000 3 144000	44000	44000 44000	44000	44000	44000 14000	44000	44000	44000	20000	50000	50000	0000	0000	0000	0000	0000	0000	0000	0000	0000	0000	0000	7000	0000	0000	0000	0000	0000	0000	0000	1000	1000	0001	1000	1000	1000	0000	0000	0000	800	0000	000	000	000	1000	000	1 0000	000	000	000
Mg	8283	1.85 	64 X	3734 1	301	29 1	262 1	39 1	211	45 1: 54	42 1:	78 1.	4 52 7 1	90 1	11 12 11 12 11 12	1 23	83 11	139 1:	160 1:	715 15	91 16	103 15	67 15	103 14	93 15	22 E2 24 E2	680 15	940 15	200 15	44 15	582 15 47 15	41 14	38 14	55 1 1 1 1 1 1	49 14	51 14	50 14	31 15.	50 151 15	38 15	20 IS(22 IS(145 151	55 14 14 14	295 14	11 100	260 14	59 14 27 14	396 15(229 151 150 150	175 ISC	282 15(
EV.	51007 51256 39745	7243	8174 7265	8926	4228	4708 7317	0434	7452	1267	3145	1527	4803 2507	3948	5235	5008	1831	1324	5654	1890	190 4	5064	6005	2986	116	1696 201	860 696	183	1327 1	1/0	705	1 561	296	534 124	157	11	614	024	942	108	443 645	203	370	395	167 21 378 3	744 3	402	210	479 8	121	316 2	118 2
cted																																																			
	2008 2008 2008																																																		
	plag plag																																																		
	BA08GS026 BA08GS026 BA08GS026 BA08GS026 BA08GS026	8GS026	8GS026	8GS026	8GS026	8GS026	3GS026	SGS026	GS026	6CS030	tGS030	6CS030 6CS030	CS033A	SGS033A	ICS033A	GS033A	3GS033A	SGS033A	SUS033A	SGS033A	8GS033A	SGS033A	(CS033B (CS033B	GS033B	GS033B	GS033B	GS033B	GS033B	GS033B	GS034	GS034	GS036	GS036 GS036	GS036	GS036	GS036 CS036	GS036	GS037	GS037	GS037	GS037	GS037 GS038	GS038	GS038 GS038	GS038	5S038	55038	3S047	-S047	S047	3S047

7 continued	
Appendix 2.	

	U H	2.94 1.37 0.50 0.73	0.05 0.00 0.46 0.22 0.01 0.04 0.01 0.04 0.05 0.03 0.05 0.03 0.00 0.00		0.73 0.24 0.82 0.07 0.82 0.07 0.56 0.07 0.20 0.04 0.02 0.02 0.04 0.01 0.02 0.02 0.02 0.02	0.001 0.001 0.001 0.001 0.001 0.034 1.148 0.03 0.03 0.05 0.03 0.05 0.03 0.05 0.03 0.05 0.03 0.05 0.03 0.05 0.03 0.05 0.03 0.05 0.03 0.05 0.03 0.05 0.03 0.05 0.03 0.05 0.05
	Pb Bi		0.04	0.00	1.54 0.02 (3.70 0.01 (3.70 0.01 (3.70 0.01 (3.70 0.01 (6.57 0.01 (6.57 0.01 (5.66 1.7 (6.17 (5.66 0.01 (3.32 0.01 (3.56 0.01 (0.03
	1 Dy Er Yb Lu	38 2.57 1.14 0.72 0.06 0.31 0.91 2.34 0.49 0.05 0.05 0.03 0.05 0.01 0.01 0.01	8 0.08 0.03 0.01 80 0.29 0.11 0.01 80 0.29 0.11 0.01 80 0.29 0.11 0.01 14 0.10 0.04 0.05 17 0.13 0.09 0.00 10 0.13 0.09 0.00 10 0.13 0.09 0.00 11 0.12 0.02 0.01 0.03 0.03 0.00 0.00	0.02 0.03 0.04 0.00 0.00 0.00 0.00 0.01 0.01 0.01	0.03 0.02 0.03 0.03 0.04 0.05 0.05 0.05 0.05 0.04 0.04 0.04	0.01 0.00 0.02 0.01 0.00 0.03 2.30 3.81 0.77 1.3.03 2.30 3.81 0.77 1.3.03 2.30 3.81 0.77 1.1.18 1.03 0.75 0.03 0.47 0.03 0.03 0.03 0.03 0.03 0.03 0.03 0.0
	Sm Eu Gd	3.56 0.14 0.07 0.11	0.07 0.49 0.10 0.26 0.07 0.00	0.002 0.000 0.10 0.40 0.01 0.40 0.07 0.35 0.00 0.02 0.46 0.49 0.03 0.05 0.03 0.06	0.15 0.57 0.13 0.18 0.41 0.22 0.42 0.42 0.12 0.42 0.43 0.15 0.42 0.43 0.10 0.59 0.08 0.44 0.03 0.44 0.03 0.44 0.03 0.44 0.04 0.44 0.04 0.04 0.04	
	Ce Pr Nd	3,47 0.15 0.01 0.47 0.32	4.97 0.37 1.06 0.49 0.07 0.22 5.92 0.80 2.62 5.92 0.26 0.81 1.58 0.16 0.63 1.58 0.48 1.36 6.14 0.47 1.13 4.95 0.41 0.88 4.95 0.41 0.88 4.95 0.41 0.88	0.35 0.35 0.35 0.35 0.36 0.21 0.21 0.21 0.21 0.20 0.46 0.30 0.30 0.30 0.30 0.30 0.30 0.30 0.3	4455 043 114 440 029 1109 440 029 1109 588 042 132 140 588 042 132 140 588 042 130 442 133 142 140 588 042 141 588 042 141 588 042 141 559 024 075 559 048 127 559 048 127 550	
	Ba La (13.33 1.07 1.07 4.67 4.01 0.17	3.84 3.84 3.43 3.43 3.43 3.43 3.43 3.43	4.18 3.50 3.56 3.66 5.54 2.73 0.05	3 2 2 2 2 2 2 2 2 2 2 2 2 2 2 2 2 2 2 2	2264.26 3.51 5.54 2.52 4.23 2.54 5.54 4.23 2.54 3.54 4.23 2.54 4.23 2.54 4.59 2.54 4.59 2.54 4.51 2.54 4.51 2.54 2.55 2.55 1.51 2.55 2.55 1.51 2.55 2.55
	Mo Sn Sb	1.59 .06 0.30	0.07 0.00 0.04 0.04 0.11 0.18 0.17 0.22 0.04 0.22 0.04 0.22 0.15 0.20 0.20 0.30	0.25 0.23 0.23 0.21 0.22	0.25 0.31 0.34 0.34 0.23 0.23 0.23 0.25 0.07 0.26 0.06	0.22 0.20 0.45 0.95 0.43 0.43 0.43 0.43 0.20 0.21 0.19 0.19
	Y Zr M	10.65 5.97 4.68 210.48 0.22 0.00 0.18 0.02 0 0.12 0.01 0.22 0.03	· - +	0.01	13.06 110.20 110.20 1.94 0.35 0.31 0.04 0.04 0.04 0.01	000 001 001 001 001 001 001 001 001 001
	As Sr		1.70		1.45 889.89 1156.34 1156.34 1156.35 0.48 1156.35 1366.35 1209.86 1366.35 1209.56 1228.55 1208.55 1208.55 1208.55 1208.55 1208.55 1208.55 1208.55 1208.55 1208.55 1208.55 1208.	109436 119435 114835 114835 114835 114835 1139436 183786 183786 183686 183686 183686 133230 133051 1141138420 1141138420 1141138420 1141138420 1134610 1141138420 1134610 1141138420 1134610 1141138420 1134610 1141138420 1134610 1141138420 1134610 1141138420 1134610 1141138420 1134610 1141138420 1134610 1141138420 1134610 1141138420 1134610 1141138420 1134610 1141138420 1134610 1141138420 1134610 1141138420 1134610 1141138420 1141148420 1141148420 11411444400 11411484400 114114840000000000
	t Zn Ga	27.15 6.68 4.26 4.26 1.81	11,22 2.17 2.12 2.77 7.49 2.616 2.08 6.18 2.54 6.18 2.6440 5.12 2.444 0.65 22.69 5.87 2.244 0.65 22.69 2.68 2.244 2.78 2.440 2.78 2.440	2093 4.35 20.76 4.33 20.76 5.61 25.57 5.64 22.95 5.64 22.95 5.64 22.95 5.64 22.95 5.64 22.95 5.64 22.95 5.65 22.45 3.76 22.47 3.76 22.47 3.77 22.47 3.76 22.47 3.77 22.47 3.77 22.74 3.76 22.74 3.77 22.74 3.75 22.		94,12 5,266 5,266 5,266 5,266 5,226 5,226 5,226 5,226 5,226 5,226 5,226 5,265 5,700 5,226 5,265 5,700 5,265 5,700 5,265 5,700 5,265 5,700 5,266 5,276
	Fe Cu	65547.99 2 4025.24 2 985.03 1378.02 1504.25 1209.71			2384.00 2584.00 2584.00 1747.60 0.8 1747.60 0.8 1747.60 0.8 1721.10 1088.94 111028.10 11362.10 11394.03 11302.21 11302.21 11302.21 0.5 11202.21 11202.21 11202.21 11202.21 12202.20 12002.20 12002.20 12002.20 12002.20 12002.20 12002.20 12002.20 120	1459.57 3.51 1429.57 3.51 1818.67 3.51 1818.67 11 167 1773.40 1773.40 1773.40 1773.40 1773.40 1773.40 1773.40 2223.40 429.52 09 1966.55 00 1966.55 00 1966.55 00 1966.55 00 1966.55 00 1966.87 10 1265.71 10 1265
	Ma	326.91 600.23 3.00 64.81 2.44 44.77 2.44 44.77 49.41 0.26 89.58 0.48 44.18	0.05 6.41 42.57 6.41 42.57 7.84 500.91 0.80 73.44 0.80 73.44 0.26 41.66 41.68	(1)	0.88 (0.000) 0.89 (0.000) 0.89 (0.000) 0.80 (0.000) 0.000 (0.000) 0.0000 (0.0000) 0.0000 (0.0	51.94 43.73 43.73 43.73 43.73 16.37 16.37 39.73 16.39 53.90 55.90 65.90 65.90 65.90 65.90 65.90 65.90 53.45 37.43 37.44 37.43 37.44 37.43 37.444 37.444 37.444 37.444 37.44477 37.44477 37.44477 37.44477 37.4447777777777
	ц,	1173.41 34.86 0.86 34.21 34.31 34.31	7.04 8.97 38.89 3.61 3.61 2.1.57 2.1.57 2.0.72 2.0.55	26.25 26.25 35.68 67.62 8.68 26.88 27.62 27.62 27.62 27.62 27.62 27.62 27.62	876-20 876-20 62.06 59.05 59.05 71.07 21.07 23.60 23.60 23.60 23.60 23.4.02 24.5 63.70 34.02 24.5 24.02 24.5 24.5 25.45	29.77 0.33 29.77 0.35 51.77 0.35 51.77 0.35 40125 4394 40125 4394 40125 433 4015 135 17702 9396 17702 9396 17702 9397 0.36 5165 734 7462 403 74.72 10 31.67 23 34.77 13 31.77
	K Ca	9550 6839 28523 7440 28523 7440 1661 6974 1585 64061 1585 64061 1540 65390	1122 1122 24743 24743 1353 1353 1353 1353 1355 1355 1355 13	760 6053 1537 66102 1639 64456 1434 67046 793 78228 1042 48258 1543 65547 1543 65547 1243 71276 11005 78255 11005 78255	1576 76052 2072 72302 2072 72302 1988 65790 1988 65899 1876 45 52612 1764 52512 17545 52612 17545 52512 17545 52051 1754 51294 1977 61294 1977 61294 18769 53034 18769 53034 1876 53034 1876 53034 1876 53034 1876 53034 1876 53034 1876 53034 1876 53034 1877 530 1877 50 1877 50 1977 50 19775 50 1977 50	23028 47614 1296 71451 3537 42625 3637 42625 4697 43617 4697 43617 4697 43617 4697 43617 4107 5683 33016 5683 33016 5683 15719 41615 4158 4677 4158 46777 4158 4677 4158 46774158 4677 4158 46774158 4677 4158 4677 4158 4677 4158 46774158 4677 4158 4677 4158 46774158 4677 4158 467774158 46777 4158 467774158 46777 4158 4677774158 467777 4158 46777777777777777777777777777777777777
ed	Mg	7 22619 150000 7 995 150000 5 982 140000 5 42 140000 9 49 140000 9 49 140000 1 774 140000	751 110 110 110 110 110 110 110 110 110 1	530 51 51 52 51 55	261 145000 261 145000 97 145000 997 145000 997 145000 997 145000 142 145000 142 145000 143 145000 143 145000 143 145000 143 145000 144 145000 154 145000 154 145000 154 145000 154 145000 154 145000 154 145000 154 145000 155 145000 156 145000 157 145000 158 1450000 158 1450000 158 1450000 158 145000000000000000000000000000000000000	731 56 55 56 56 56 342 128 342 168 801 168 801 168 901 801 801 801 801 801 81 86 178 801 801 81 86 178 801 801 801 801 801 801 801 801 801 80
Appendix 2.7 continued	cted Na	5811 13717 35896 39845 39845 39775	39491 45339 45339 45339 35452 354545 354545 35540 35540 35540 35550	45639 40337 42377 39204 39204 109798 41881 41881 45501 35541 355541 3555541 355541 355541 355541 355541 3555541 3555541 3555541 3555541 3555541 3555541 3555541 3555541 35555541 3555541 35555541 35555541 35555555555	32222 329849 30999 30999 30995 32406 46078 44878 44878 44878 44878 338801 338801 338801 338801 338801 338801 338801 338801 34304 343004 34304 34004 34004 34004 34004 34004 34004 34	42797 36697 73704 663354 65354 66805 68805 68805 68805 43247 43927 41901 457260 45728 45728 24573 24578
vendix 2.	Mineral	plag plag plag plag plag	n n n n n n n n n n n n n n n n n n n	piag piag piag piag piag piag	piac piac piac piac piac piac piac piac	phas 2008 phas 2008 phag 2008
App	Sample #	BA08GS047 BA08GS047 BA08GS052A BA08GS052A BA08GS052A BA08GS052A BA08GS052A BA08GS052A BA08GS052A	BA08GS052A BA08GS052A BA08GS052A BA08GS052A BA08GS052A BA08GS052A BA08GS052A BA08GS052A BA08GS052A BA08GS052A BA08GS052A	BA08G5052B BA08G5055B BA08G50555B BA08G5055B BA08G5055B BA08G5055B BA08G5055B BA08G5055B BA08G5055B BA08G5055B BA08G5055B BA08G5055B BA08G5055B BA08G5055B BA08G5055B BA08G5055B BA08G5055B BA08G50555B BA08G50555B BA08G50555B BA08G50555B BA08G50555B BA08G50555B BA08G50555B BA08G50555B BA08G50555B BA08G50555B BA08G50555B BA08G50555B BA08G50555B BA08G505555B BA08G50555B BA08G50555B BA08G50555B BA08G50555B BA08G50555B BA08G50555B BA08G50555B BA08G50555B BA08G50555B BA08G505555B BA08G50555B BA08G50555B BA08G50555B BA08G50555B BA08G50555B BA08G505555B BA08G50555B BA08G50555B BA08G50555B BA08G50555B BA08G50555B BA08G50555B BA08G505555B BA08G50555B BA08G505555B BA08G50555B BA08G50555B BA08G50555B BA08G50555B BA08G50555B BA08G50555B BA08G505555B BA08G50555B BA08G50555B BA08G50555B BA08G50555B BA08G50555B BA08G50555B BA08G50555B BA08G50555B BA08G50555B BA08G5055555B BA08G505555555555555555555555555555555555	BA08GS052B BA08GS052B BA08GS052B BA08GS052B BA08GS052B BA08GS052B BA08GS052B BA08GS054 BA08GS0555 BA08GS0555 BA08GS05555 BA08GS0555555555 BA08GS055555555555555555555555555555555555	BA08CS054 BA08CS054 BA08CS054 BA08CS054 BA08CS054 BA08CS054 BA08CS054 BA08CS054 BA08CS054 BA08CS054 BA08CS054 BA08CS054 BA08CS054 BA08CS054 BA08CS054 BA08CS054 BA08CS054 BA08CS054 BA08CS054 BA08CS055 BA08CS

Appendix 2.8 – Individual laser ablation-inductively coupled plasma mass spectrometry spot analyses of hornblend (LA-ICPMS) generated for this thesis. All values reported in ppm; blank values indicate below detection limit concentrations.

	0.00 0.00	<u>7</u> 2 3 3 2 2 2																														
U HI	0 00 000 000 000 000 000 000 000 000 0	0.46 0. 0.13 0.0 0.11 0.0 0.14 0.0 0.14 0.0 0.0 0.0																														
Bi	0.02 0.03 0.03 0.03 0.03 0.03 0.03 0.03	0.07																														
4a	5 5 0.23 0 0 0.11 0 0 0.11 0 0 0.12 0 0 0.12 0 0 0.12 0 0 0.12 0 0 0.12 0 0 0.12 0 0 0.12 0 0 0.12 0 0 0.12 0 0 0.12 0 0 0.12 0 0 0.12 0 0 0.12 0 0 0.12 0 0 0.12 0 0 0.12 0 0 0.12 0 0 0.12 0 0 0.12 0 0.12 0.12 0 0.12 0.12 0 0.12 0.12 0 0.12																															
p Lu	164 0.25 1.56 0.23 1.57 0.23 1.57 0.23 1.57 0.23 1.57 0.23 1.57 0.23 1.57 0.23 1.59 0.20 1.59 0.20 1.59 0.20 1.51 0.23 1.52 0.23 1.53 0.24 1.50 0.20 1.12 0.15 1.12 0.15 1.12 0.15 1.12 0.15 1.12 0.15 1.12 0.15 1.12 0.15 1.12 0.15 1.12 0.15 1.12 0.15 1.12 0.15 1.12 0.15 1.12 0.15 1.12 0.15 1.12 0.15 1.12 0.15 1.12 0.15 1.12 <th>9 0.83 6 0.89 8 0.85 5 0.33 0.67 0.67</th>	9 0.83 6 0.89 8 0.85 5 0.33 0.67 0.67																														
Yb	2. 2. 2. 2. 2. 2. 2. 2. 2. 2. 2. 2. 2. 2																															
y Er	$ \begin{array}{c} 4.38\\ 2.32\\ 3.40\\ 3.50$	6,4,6,6,8,4 2,6,6,6,6,4,6																														
Gd Dy	4.25 4.25 3.51 3.51 3.56 3.56 3.57 3.56 3.56 3.56 3.57 3.56 3.56 3.56 3.57 3.56 3.56 3.56 3.56 3.56 3.57 3.56 3.56 3.56 3.57 4.27 3.53 3.58 3.53 3.58 3.59 3.59 3.59 5.59 3.59 5.59 3.53 3.53 3.53 3.53 3.53 3.53 3.53 3.53 3.53 3.53 3.53 3.53 3.54 5.59 3.574 5.53 3.53 5.53 3.53 5.53 3.53 5.53 3.53 5.53 5.53 5.53 5.53 5.53 5.53 </th <th>245 31 30 30 30 30 30 30 30 30 30 30 30 30 30</th>	245 31 30 30 30 30 30 30 30 30 30 30 30 30 30																														
Eu G	0.091 0.011 1.1.12 0.054 0.054 0.054 0.057 0.054 0.057 0.054 0.057 0.054 0.057 0.054 0.057 0.054 0.057 0.054 0.057 0.054 0.057 0.054 0.057 0.054 0.057 0.057 0.057 0.057 0.057 0.057 0.057 0.057 0.057 0.057 0.057 0.057 0.057 0.057 0.057 0.057 0.057 0.057 0.057 0.057 0.057 0.057 0.057 0.057 0.057 0.057 0.057 0.057 0.057 0.057 0.057 0.057 0.057 0.057 0.057 0.057 0.057 0.057 0.057 </th <th>253 259 251 251 251 253 253 253 253 253 253 253 253 253 253</th>	253 259 251 251 251 253 253 253 253 253 253 253 253 253 253																														
Sm	160 3.3.44 3.3.44 3.3.44 1.78 3.3.44 1.78 3.3.44 3.3.44 1.78 3.3.44 3.3.44 1.78 3.3.45 3.3.46 3.3.47 3.3.47 3.3.48 3.3.49 3.3.49 3.3.49 3.3.49 3.3.49 3.3.49 3.3.55	9.70 9.59 9.59 3.92 1.98 2.98 1.024 2.024 2.024																														
PN	5.36 5.36 7.03 8.100 7.48 8.452 5.329 6.529 7.525 5.529 7.526 6.529 7.525 7.525 7.526 7.526 7.525 7.525 7.525 7.525 7.525 7.526 7.5257 7.525 7.525 7.5257 7.5257 7.5257 7.5257 7.5257 7	35.48 36.01 34.36 11.88 11.88 29.04 37.51																														
놊	0.996 0.996 0.996 0.996 0.9970 0.9970 0.9970 0.9970 0.9970 0.9970 0.9970 0.9970 0.9970 0.9970000																															
c	3.344 3.344 3.241 3.241 3.241 3.241 3.241 3.241 3.241 3.241 3.241 3.241 3.241 3.241 3.241 3.241 3.241 3.241 3.252 3.253 3.253 3.253 3.254 3.2559 3.2559 3.2559 3.2559 3.2	42.02 41.20 12.43 34.78 34.78																														
La	0.89 0.89 0.87 0.87 0.87 0.88 0.88 0.88 0.88 0.88	11.72 10.04 3.17 9.39 9.67																														
Ba	75.33 75.33 75.33 75.88 75.88 75.88 75.88 75.86 88.02	65.79 38.79 38.83 50.25 67.60 19.25																														
sb	0.15 0.21 0.27 0.295 0.295 0.295 0.295 0.281 0.281 0.281 0.281 0.24 0.12 0.12	0.32																														
o Sn	1.23 1.24 1.25	2.16 2.14 1.36 1.36 2.15 2.15																														
W	20.20 217.00 217.00 119.38 19.38 19.38 19.38 19.38 11.57 11.57 11.57 11.57 11.57 11.57 11.56	2 2 2 2 1 2 2 2 1 2 2 2 2 1 2 2 2																														
z	·	6 9 9 9 9 9 9 9 6 7 8 9 9 8																														
×	34 18,22 35 18,15,55 36 18,15,55 37 18,15,55 38 18,15,55 39 18,15,55 31 18,55 32 18,15,55 31 16,55 32 16,15,55 33 16,15,55 34 16,15,55 35 17,35 36 10,50 37 10,50 38 38,17 39 36,25 36 36,25 37 37,35 38 38,35 38 38,17 38 38,17 38 38,17 38 38,17 38 38,17 38 38,17 38 38,17 38 38,17 38 38,17 38 38,17 38 38,17 38 38,17 38	288 5 1 0 0 0 0 0 0 0 0 0 0 0 0 0 0 0 0 0 0																														
\$	28733 28535 28535 282515 282515 282515 282515 282515 282515 282555 282515 282555 282515 2825555 28255555 2825555 2825555 2825555 2825555 2825555 2825555 2825555 2825555 2825555 282555555 28255555 28255555555	53.6 53.6 96.2 36.8 36.8																														
As	5 2 2 2 2 2 2 2 2 2 2 2 2 2 2 2 2 2 2 2	108193																														
Ga	[32] 17.47 [35] 17.47 [35] 15.99 [35] 15.99 [35] 15.99 [35] 15.99 [35] 15.99 [35] 15.99 [35] 15.99 [35] 15.11 [35] 15.15 [35] 15.	2 19 7 19 7 19 7 19 7 19 7 19 7 19 7 19																														
Zn	 6.53 38.22 1.46 33.47 1.46 33.47 1.45 33.47 1.45 33.47 1.45 33.47 1.45 33.48 1.45 35.55 1.55 35.58 1.55 35.58 1.56 42.66 1.53 76 42.66 1.53 77 62 23.97 1.53 39.27 1.53 39.21 1.53 39.21 1.53 39.21 1.53 39.21 1.54 197.56 1.52 197.10 1.52 197.14 1.52 197.14 1.52 197.14 1.52 197.14 1.52 197.14 1.53 197.15 1.54 197.56 1.52 197.14 1.52 197.14 1.52 197.15 1.52 197.14 1.52 197.14 1.53 1150 1110 1110 1110 1110 1110 1110 11	1 206. 230. 7 198. 8 238.38																														
5		2.5 2.6 2.6 2.6 2.6 2.6 2.6 2.6 2.6 2.6 2.6																														
Fe	3 1004.18 3 1004.18 9996705 9996705 9995705 9996705 9956705 9996705 995571 9955571 99557571 9955571 9955575 9955575 995557 9955575 995557 9955557 995557 9955557 995557 9955557 995557 9955557 995557 9955557 995557 9955557 995557 9955557 995557 9955557 995557 995557 995557 995557 995557 995557 995557 995557 995557 995557 995557 995557 995557 995557 995557 995557 995557 995557 995557 995557 995557 995557 995557 995557 995557 995557	125532 125532 1255346 122346 1225841 120696																														
Mn	12 5.8 7.80 5.8 7.81 7.81 7.80 7.82 </th <th>3352 3352 4000 2750 3701 4224</th>	3352 3352 4000 2750 3701 4224																														
V	14675 66 14675 66 14375 66 133282 77 133282 77 13378 66 13378 66 13378 66 13378 66 13378 66 13378 66 13378 67 13378 67 14418 66 12143 66 1316 62 1316 62 1318 771 1418 66 1318 771 1418 66 1518 771 1518 771 1518 771 1518 67 1537 43 1538 54 1537 44 7715 44 7715 44 7355 41 7355 41 7355 43 <tr t<="" th=""><th>22 33 472 372 33 472 372 33 472 372 33 472 372 33 472 372 33 472 372 33 472 372 372 372 372 372 372 372 372 372 3</th></tr> <tr><th></th><th>88000 14 88000 14 88000 14 88000 14 88000 14 88000 14 88000 14 88000 14 88000 14 88000 15 88000 15 88000 15 88000 15 88000 15 88000 15 88000 15 88000 16 88000 17400 88000 17400 88000 17400 88000 17400 88000 17400 88000 17400 88000 17400 17400 17400 17400 17400 17400 17400 17400 17400 17400 17400 17400 17400 17400 17400 174000 177400</th><th>8888888 888888888888888888888888888888</th></tr> <tr><th></th><th></th><th></th></tr> <tr><th></th><th></th><th>55789 5520 46171 4220 67798 4860 49720 5254 49720 5254</th></tr> <tr><th>F</th><th></th><th></th></tr> <tr><th>Mg</th><th>11 102369 73 100559 73 100552 73 100552 73 100552 73 100552 73 100552 73 100552 73 100553 73 100553 70 100553 70 100553 70 100553 70 100553 70 100553 70 100553 70 9010553 70 100553 70 9010553 70 905360 70 905360 70 905360 8 905360 8 905360 8 905360 9 105577 8 893456 8 893456 8 893456 8 893456 8 893456 8 893456 9</th><th>9475 9475 8650 9633</th></tr> <tr><th></th><th>19101 19701 19703 16659 17548 17549 17549 17549 17550 17550 17550 18253 17550 17550 18253 15889 158914 15535 15535 15535 15535 15535 15535 15535 15535 15535 15535 15535 15535 15535 15535 15535 15535 15535 15535 15535 15356 15357 15358 15358 15358 15358 15358 15358 15358 15358 15358 15358 15358<</th><th></th></tr> <tr><th>Year</th><th>2008 2008 2008 2008 2008 2008 2008 2008</th><th>2008 2008 2008 2008</th></tr> <tr><th>leral</th><th></th><th></th></tr> <tr><th></th><th></th><th></th></tr> <tr><th>Sample #</th><th>353226 353219 353419 9 354019 355013 354019 355013 354019 355013 354019 355013 354019 355013 354019 355013 354019 355013 354019 355013</th><th>BA08GS033 BA08GS033 BA08GS033 BA08GS033 BA08GS033 BA08GS033</th></tr>	22 33 472 372 33 472 372 33 472 372 33 472 372 33 472 372 33 472 372 33 472 372 372 372 372 372 372 372 372 372 3		88000 14 88000 14 88000 14 88000 14 88000 14 88000 14 88000 14 88000 14 88000 14 88000 15 88000 15 88000 15 88000 15 88000 15 88000 15 88000 15 88000 16 88000 17400 88000 17400 88000 17400 88000 17400 88000 17400 88000 17400 88000 17400 17400 17400 17400 17400 17400 17400 17400 17400 17400 17400 17400 17400 17400 17400 174000 177400	8888888 888888888888888888888888888888						55789 5520 46171 4220 67798 4860 49720 5254 49720 5254	F			Mg	11 102369 73 100559 73 100552 73 100552 73 100552 73 100552 73 100552 73 100552 73 100553 73 100553 70 100553 70 100553 70 100553 70 100553 70 100553 70 100553 70 9010553 70 100553 70 9010553 70 905360 70 905360 70 905360 8 905360 8 905360 8 905360 9 105577 8 893456 8 893456 8 893456 8 893456 8 893456 8 893456 9	9475 9475 8650 9633		19101 19701 19703 16659 17548 17549 17549 17549 17550 17550 17550 18253 17550 17550 18253 15889 158914 15535 15535 15535 15535 15535 15535 15535 15535 15535 15535 15535 15535 15535 15535 15535 15535 15535 15535 15535 15356 15357 15358 15358 15358 15358 15358 15358 15358 15358 15358 15358 15358<		Year	2008 2008 2008 2008 2008 2008 2008 2008	2008 2008 2008 2008	leral						Sample #	353226 353219 353419 9 354019 355013 354019 355013 354019 355013 354019 355013 354019 355013 354019 355013 354019 355013 354019 355013	BA08GS033 BA08GS033 BA08GS033 BA08GS033 BA08GS033 BA08GS033
22 33 472 372 33 472 372 33 472 372 33 472 372 33 472 372 33 472 372 33 472 372 372 372 372 372 372 372 372 372 3																																
	88000 14 88000 14 88000 14 88000 14 88000 14 88000 14 88000 14 88000 14 88000 14 88000 15 88000 15 88000 15 88000 15 88000 15 88000 15 88000 15 88000 16 88000 17400 88000 17400 88000 17400 88000 17400 88000 17400 88000 17400 88000 17400 17400 17400 17400 17400 17400 17400 17400 17400 17400 17400 17400 17400 17400 17400 174000 177400	8888888 888888888888888888888888888888																														
		55789 5520 46171 4220 67798 4860 49720 5254 49720 5254																														
F																																
Mg	11 102369 73 100559 73 100552 73 100552 73 100552 73 100552 73 100552 73 100552 73 100553 73 100553 70 100553 70 100553 70 100553 70 100553 70 100553 70 100553 70 9010553 70 100553 70 9010553 70 905360 70 905360 70 905360 8 905360 8 905360 8 905360 9 105577 8 893456 8 893456 8 893456 8 893456 8 893456 8 893456 9	9475 9475 8650 9633																														
	19101 19701 19703 16659 17548 17549 17549 17549 17550 17550 17550 18253 17550 17550 18253 15889 158914 15535 15535 15535 15535 15535 15535 15535 15535 15535 15535 15535 15535 15535 15535 15535 15535 15535 15535 15535 15356 15357 15358 15358 15358 15358 15358 15358 15358 15358 15358 15358 15358<																															
Year	2008 2008 2008 2008 2008 2008 2008 2008	2008 2008 2008 2008																														
leral																																
Sample #	353226 353219 353419 9 354019 355013 354019 355013 354019 355013 354019 355013 354019 355013 354019 355013 354019 355013 354019 355013	BA08GS033 BA08GS033 BA08GS033 BA08GS033 BA08GS033 BA08GS033																														

			145 1073			01000						1.06 57.0				4						4 4 4			<
			241 005		54 4105 56 4530	81000				1 282.20					59							6.05		1 0.28	0.10
			808 308		9 5512	81000			2 17	216.92		512			5 C C	~~						1.43 6.20		4 5 2 2 3	00
			772 1012		35 3780	81000				220.12		45.0			2.19	•						6.37		 6	0
			5601 CDC		50 /451 22 5487	8/000				0 106.65		177.			0.8							1.07		io i	
			607 1087		28 7484	86000				115.40		205.6			60	1 0.22						61 2		nc	
			953 1015.		15 6284	86000				3 44.98		237.6			1.40							1.45		2	
			452 1036. 500 10074		0086 50	000/2				50.54		137.4			0.35	9 0.14						0.83		-	
			456 10182		1 7653	86000				46.74		193.1			0.50							1.126		- o	
			011 10675		0 7864	86000		36 9991		3 44.64		192.1			0.6							10		+ 00	
			805 1128		15 7343	87000		52 9435		1 43.51		1862			0.89	•						1.23		. 4	
			187 1046.		201 201 201 201	87000		18 11761		289.48		1.47 20.0				0.61						0.77		4 0.02	
			214 10/8 702 054A		0005 0	000/2		11 11/02		175.00		2961 2962			61							1.10		<i>с</i> ,	
					17 6978	86000		93 10376				5 866			501							1.47		~ ~	00
					1 7432	86000		11 10015				207.4			0.1								50 11	4.6	> <
					8 8546	87000		6696 09				203.5			56.0								14 02	; - 1	$\circ \circ$
					0 7015	86000		48 10066				233.4			0.91								.16 0.3		0.01
1000 1000 <th< td=""><td></td><td></td><td></td><td></td><td>9120 F</td><td>000020</td><td></td><td>26/01 62</td><td></td><td></td><td></td><td>1107</td><td></td><td></td><td>5 0 0</td><td></td><td></td><td></td><td></td><td></td><td></td><td>6</td><td></td><td>S</td><td>0</td></th<>					9120 F	000020		26/01 62				1107			5 0 0							6		S	0
100 101 000 101 <td></td> <td></td> <td></td> <td></td> <td>7 6747</td> <td>87000</td> <td></td> <td>30 10323</td> <td></td> <td></td> <td></td> <td>232.1</td> <td></td> <td></td> <td>7/10</td> <td></td> <td></td> <td></td> <td></td> <td></td> <td></td> <td>1.05</td> <td></td> <td><u> </u></td> <td>ω c</td>					7 6747	87000		30 10323				232.1			7/10							1.05		<u> </u>	ω c
M MM MM </td <td></td> <td></td> <td></td> <td></td> <td>6 6734</td> <td>87000</td> <td></td> <td>57 10121</td> <td></td> <td></td> <td></td> <td>229.1</td> <td></td> <td></td> <td>100</td> <td></td> <td></td> <td></td> <td></td> <td></td> <td></td> <td>3 6</td> <td></td> <td>- L</td> <td></td>					6 6734	87000		57 10121				229.1			100							3 6		- L	
Max Max <td></td> <td></td> <td></td> <td></td> <td>7 5156</td> <td>86000</td> <td></td> <td>38 11999</td> <td></td> <td></td> <td></td> <td>234.2</td> <td></td> <td></td> <td>1.37</td> <td></td> <td></td> <td></td> <td></td> <td></td> <td></td> <td>2.09</td> <td></td> <td>5 0.04</td> <td></td>					7 5156	86000		38 11999				234.2			1.37							2.09		5 0.04	
0 0					9 6743	87000		76 10367				261.4			E1.1							1.47		.+	
100 100 <td></td> <td></td> <td></td> <td></td> <td>CC8/ 7</td> <td>00002</td> <td></td> <td>0556 82</td> <td></td> <td></td> <td></td> <td>188.</td> <td></td> <td></td> <td>660</td> <td></td> <td></td> <td></td> <td></td> <td></td> <td></td> <td>0.80</td> <td></td> <td>~</td> <td></td>					CC8/ 7	00002		0556 82				188.			660							0.80		~	
10 9 363 657 757 756 757					7 133	277500		7012 05			17.22 17.22 17.22				0.01 0.63	200						06.0			
1000 100000 1000000 1000000 100000000000000 <th></th> <th></th> <th></th> <th></th> <th>8 62</th> <th>77500</th> <th></th> <th>77 5006</th> <th></th> <th></th> <th>41.20</th> <th></th> <th></th> <th></th> <th>0.01 0.01</th> <th>241</th> <th></th> <th></th> <th></th> <th></th> <th></th> <th>- 90°.0</th> <th></th> <th></th> <th></th>					8 62	77500		77 5006			41.20				0.01 0.01	241						- 90°.0			
0000 000000 00000 00000 <th< th=""><th></th><th></th><th></th><th></th><th>8 4325</th><th>77500</th><th></th><th>43 13900</th><th>1.4</th><th></th><th>29.96</th><th>-</th><th></th><th></th><th>2.12</th><th>0.29</th><th></th><th></th><th></th><th></th><th></th><th>3.18</th><th></th><th></th><th></th></th<>					8 4325	77500		43 13900	1.4		29.96	-			2.12	0.29						3.18			
Mix Color Mix					3 4307	00511		56 12335 11 12067-			23.23				0.07 1.93	90.06						4.31			
Mix Dools Gets Sign Sign <th< th=""><th></th><th></th><th></th><th></th><th>1004 0</th><th>00577</th><th></th><th>10/21 1/</th><th></th><th></th><th>07.42</th><th>~</th><th></th><th></th><th>CC7 NCC 210</th><th>012</th><th></th><th></th><th>-</th><th></th><th></th><th>4.56</th><th></th><th></th><th></th></th<>					1004 0	00577		10/21 1/			07.42	~			CC7 NCC 210	012			-			4.56			
bit 2008 1557 1505 1535 2535 1535 2535					4 2535	77500		70 10772			20.12				0.18 I.34	0.13						230		0.10	
Min Jule Jule <thjule< th=""> <thjule< th=""> <</thjule<></thjule<>					6 6471	86500		97 10148.	0	52.62		259.9			1.50	_						1.52			
Mole Total Total <tht< th=""><th></th><th></th><th></th><th></th><th>8 6548 r 100r</th><th>86500</th><th></th><th>27 10502</th><th>۵,</th><th>57.99</th><th></th><th>249.2</th><th></th><th></th><th>1.17</th><th>_</th><th></th><th></th><th></th><th></th><th></th><th>1.47</th><th></th><th></th><th></th></tht<>					8 6548 r 100r	86500		27 10502	۵,	57.99		249.2			1.17	_						1.47			
NI 2008 iside 0005 101 77301 0001 117 720 231 231 231 2					C121 C	86500		57 12574 17 10870	x r	121.83		232.1			1.43							2.58			
bit 2008 1901 9907 111 555 137 9505 111 555 334 137 0503 137 555 334 137 0503 137 555 334 137 0503 135 137 0503 135 334 137 0503 135 137 0503 135 334 137 0503 135 137 0503 135 137 0503 135 137 0503 137 0503 137 0503 137 0503 137 137 0503 135 137 0503 135 137 0503 135 137 0503 135 137 0503 137 137 0503 135 137 137 0503 135 137 1030 137 137 137 0503 137 137 0503 137 1030 137 137 137 137 137 137 137 137 137					1 6037	86500		10467	4 ~	69.67		1.55C			1.1	_						818			
bit 2008 1673 7353 658 650 175 176 021 656 239 176 176 021 656 239 176 176 021 156 023 156 127 165 239 230 156 127 1035 156 127 1035 156 127 1035 156 127 1035 156 127 1035 153 130 103 126 124 105 123 136 124 105 123 136 124 105 123 136 124 105 123 136 124 105 123 124 105 123 124 105 123 124 105 123 123 124 105 123 124 105 123 124 105 123 123 124 105 123 123 124 105 123 124 105 123 123 124 <th< th=""><th></th><th></th><th></th><th></th><th>9 6562</th><th>86500</th><th></th><th>58 11671:</th><th></th><th>91.80</th><th></th><th>248.7</th><th></th><th></th><th>131</th><th></th><th></th><th></th><th></th><th></th><th></th><th>187</th><th></th><th></th><th></th></th<>					9 6562	86500		58 11671:		91.80		248.7			131							187			
Imit 2008 1557 1554 155					3 6385	86500		AI 10724.		82.00	15.13	252.5			1.12							1.65			
Mix 2008 1537 1538 1535 1534 1535 1534 1535 1534 1535 1534 1535 1534 1535					9 5885	86500		10450		70.10	14.76	208.9			1.16	_						1.59 (
Ni 2008 1673 10995 573 6104 1035 1036 173 1036 173 1036 173 1036 173 1036 173 1036 173 1036 173 1036 173 1138 1138 1100 113 113 1100 113 1100 113 1100 113 1100 113 1100 113 1100 113 1100 113 1100 113 1100 113 1100 113 1100 113 1100 113 1100 113 1100 113 1100 111 1100 111 1100 111 1100 1111 <					7600 0	20000		CU16 10		49.10	41.01 17 11	2147			271							22			
bit 2008 16559 10559 10559 10559 10559 1055 175 125 155					3 5572	87000		8 98490		60.17	16.56	213.4			121							5 6 1			
bit 2008 B170 U0102 TTOPT End S27 0.41 TTO 0.35 1.35 1.15 0.15 1.17 0.36 2.37 0.41 1.70 0.35 1		-			3 5823	87000		·2 10194		60.70	16.27	220.6			1.00		0.51	2.57 0.				1 67			
bit 2008 8131 13062 77307 650 653 653 654 058 5547 051 146 055 155 115 055 115 055 115 055 115 055 115 055 115 055 115 055 115 055 115 055 115 055 115 055 115 055 115 055 115 055 115 055 115 055 117 055 155		-			9 6031	87000		VZ 75954		30.77	11.83	199.3			0.76		0.41	1.70 0.				101			
MR Z008 ISSS 12869 GFS 70 GFS 70 GS 25 GS 26 GS 26 <thg 27<="" th=""> GS 26 GS 26 <t< td=""><td></td><td></td><td></td><td></td><td>7 6970</td><td>87000</td><td></td><td>52 7803(</td><td></td><td>34,99</td><td>11.90</td><td>175.5</td><td></td><td></td><td>0.68</td><td></td><td>0.31</td><td>1.46 0.</td><td></td><td></td><td></td><td>1.04 (</td><td></td><td></td><td></td></t<></thg>					7 6970	87000		52 7803(34,99	11.90	175.5			0.68		0.31	1.46 0.				1.04 (
Discription Discription <thdiscription< th=""> <thdiscription< th=""></thdiscription<></thdiscription<>					C117 /	8/000		1905/ 1		55.85	12.25	185.7			0.65		0.43	0 0 [8]				E			
bbi 2008 1555 1956 658 657 1970 7816 666 1017 1787 70.57 737 1738 1737 1520 786 559 56 757 757 757 757 757 757 757 757 757					9 4741	87000		3 96620		19.65	16.21 1	21 233.6			15.0		05.U 7.73 14	0.880					13 0.22		
bit 2008 1637 573 7737 5744 7747 1564 154 4681 051 310 068 513 240 034 355 355 355 356 356 356 356 351 366 361 370 323 356 356 356 1375 1375 355 1364 1375 356 356 351 356					8 6371	87000		7 7780.		47.92	10.87	152.9			0.82		0.30	.38					14 0.31		
Init 2008 15/47 13/25 25/46 500 13/55 13/56 13/57 13/56 13/57 13/56 13/					9 5062	87000		5 114799		84.32	17.27	217.8			1.34		0.51	8.10 O.					24 0.54		
Min 2008 1135 Vict. Vic					5 5463	87000		0 8079 2022		35.60	12.86	201.1			16.0		440	89					14 0.41		
Min 2008 1737 7064 5677 2473 0464 12.5 04.5 24.5 14.6 04.2 14.6 14.7 10.3 24.5 14.6 04.2 14.6 14.7 10.3 24.5 14.6 04.2 14.6 04.2 14.6 04.2 14.6 04.2 14.6 04.2 14.6 04.2 14.6 04.2 14.6 04.2 14.6 04.2 14.6 04.2 14.6 04.7 04.6 04.2 04.6 04.7 04.6 04.7 04.6 04.7 04.6 04.7 04.6 04.7 04.6 04.7 04.6 04.7 04.6 04.7 04.6 04.7 04.6 04.7 04.6 04.7 04.6 04.7 04.6 04.7 04.6 04.7 04.6 04.7 04.6 04.7 04.7 04.7 04.7 04.7 04.7 04.7 04.7 04.7 04.7 04.7 04.7 04.7 04.7 04.7					6114	8/000		66/3 51		10.05	13.72	215.3			06.0		44.0	5.05 5.05					15 0.42	0.03	
bi 2008 11264 80738 60008 3638 6600 6406 426 974 7069 0.92 4248 1142 19482 973 759 059 3282 048 156 106 108 048 155 159 111 101 0.13 0.70 hill 2008 1559 650 954 119 8000 0448 155 159 1567 50 959 1567 50 959 1567 50 958 156 155740 9544 419 8600 1565 756 1561 152107 140 9572 158 159 156 158 159 1567 150 951 1567 156 156 156 156 156 156 156 156 156 156					1 2412	86000		0 54210		39.53	10.91	120.31			06'0 8 04		4 G	12					15 0.35	_	
bh 2008 1616 672-40 96-65 547 59 599 13167 2.549 198.7 1359 12.51 0.15 101 359 053 2.43 056 3.70 188 055 2.25 2.73 161 129 016 0.58 bh 2008 1616 67844 8866 547 8800 2136 556 156 122107 140 9572 1781 2581 1215 12.56 121 42.82 0.99 359 053 2.52 2.73 161 129 012 0.27 bh 2008 1788 12014 7602 7115 8600 381 654 013 7519 0.95 72 1781 2581 1215 12.51 0.112 42.82 0.99 139 0.97 141 224 129 029 047 hh 2008 1788 12014 7602 7115 8600 381 654 013 7594 0.16 2.23 1127 8122 017 364 0.12 125 12.50 110 014 0.38 hh 2008 1788 12014 7602 715 8600 381 654 015 7134 1234 1234 1234 1234 124 124 124 1234 120 012 0.29 hh 2008 1745 11858 7457 4954 8600 881 654 13 7594 0.15 2.53 1127 812 0.79 853 0.41 178 0.41 29 127 0.54 210 2.54 210 2.27 130 050 0.13 0.29 hh 2008 1745 11863 7497 746 8600 881 667 838 1298 1298 183.6 1102 654 0.29 833 0.41 124 0.41 234 129 0.27 0.41 202 hh 2008 1745 11863 7407 746 8600 881 667 328 1298 1129 183.6 1102 654 0.29 835 0.41 128 0.45 2.22 130 0.050 0.13 0.29 hh 2008 1745 11863 773 2428 0800 966 521 211 98390 0.44 58 7153 7075 705 706 70.45 140 0.55 120 220 104 0.20					8 3638	86000		4 70695		42.48	11.42	194.8			0.59		0.48	6 0 96					12 0 72		
hbi 2008 16105 78784 53866 5167 86000 1246 5151 1207 140 9577 1781 2381 1235 11260 121 42.855 0.69 3.39 0.87 6.18 2.79 109 3.70 4.14 2.34 192 0.29 0.47 hbi 2008 1788 12014 6205 1715 8600 2341 654 6.13 73196 0.36 236 0.128 165.50 1092 5.82 0.71 3654 0.51 146 235 144 2.34 107 10.14 0.30 hbi 2008 1786 11589 7454 954 7394 0.76 3.33 12.47 19725 11.72 8.12 0.77 3854 0.14 2.34 107 10.51 4.23 0.20 hbi 2008 1765 11850 7454 954 7594 0.75 3.7319 0.56 256 1120 154 2.33 0.41 1.78 0.41 239 1.77 0.54 2.10 2.47 100 14 0.30 hbi 2008 1765 11850 79007 7364 86000 954 586 647 7594 0.76 3.23 12.47 19725 11.72 8.12 0.77 3820 9.67 730 660 120 0.24 2.10 0.54 0.10 170 0.30 hbi 2008 1765 11867 79616 0.35 8821 667 684 8341 0.88 3658 129 157 0.54 0.12 0.54 2.10 2.41 2.03 0.56 0.13 0.29 hbi 2008 7064 1568 7774 246 86000 9856 567 7364 2.77 7809 0.54 2.77 180 100 0.29 207 126 129 0.59 0.13 0.29 hbi 2008 7156 757 242 200 960 13 0.29 0.14 0.29 hbi 2008 7156 752 72 108 0.96 15 0.25 1.20 0.54 0.13 0.26 0.13 0.25 0.26 0.96 0.51 2.70 2.36 0.13 0.27 0.13 0.18 hbi 2008 7157 727 200 700 0.04 13 77 75 0.07 70 0.01 0.10 0.18 0.14 0.10 0.18 0.14 0.20 0.10 0.14 0.13 0.18 0.14 0.14 0.14 0.14 0.14 0.14 0.14 0.14					4419	86000		9 131637		135.75	26.49	198.6			0.15 1.01		0.53	43 0.					16 0.58		
mb 2008 17868 112014 7068 2118 8000 854 654 613 73196 0.55 2.860 1128 1653 0.1028 552 0.002 552 0.07 1364 0.58 2.46 1.07 1.10 0.14 0.30 mb 2008 17468 11588 7458 943 8600 964 566 7593 0.76 3.233 12.47 19725 11.22 8.12 0.79 3833 0.41 1.78 0.41 2.30 1.77 0.52 1.20 0.96 0.13 0.29 mb 2008 17464 11862 74964 9600 8821 667 684 8341 0.88 3653 11.20 614 0.20 843 0.82 1.66 0.32 1.90 0.59 2.13 0.97 0.14 0.29 mb 2008 17464 11862 77572 426 8600 986 649 7398 0 0.44 58.71 1.80 1800 1935 553 0.99 194 1.26 0.45 1.90 0.59 0.13 0.29 mb 2008 17461 15167 7772 426 8600 956 642 277 11.80 1800 1935 553 0.99 194 1.26 0.45 1.66 0.35 2.26 0.98 0.46 1.54 1.90 0.59 0.13 0.29 mb 2008 1751 15167 7752 426 8600 956 542 277 11.80 1800 1935 553 0.90 166 0.35 2.26 0.94 0.45 1.37 0.34 2.00 10.020 mb 2008 1751 15167 7752 426 8600 956 542 773 1.80 1300 132 7445 787 7517 144 126 0.54 660 557 757 0.07 306 451 375 0.05 0.04 10.01 8					5 5167	86000		1 122107		95.72	17.81	268.1			1.21		69.0	39 0.			•••		29 0.47		
ING 2008 17454 118259 74354 8000 8954 564 524 531 127 512 1172 512 0.79 5855 0.41 128 0.45 231 25 125 0.56 0.13 0.29 hbi 2008 17454 118629 7754 5468 6600 8821 667 654 5341 10.88 5638 12.59 1130 0.54 2010 254 210 2.57 123 0.57 0.10 hbi 2008 1754 118629 7757 5468 6600 956 664 2773 1130 1360 1325 554 0.95 156 0.55 252 0.98 0.46 154 100 23 0.18 hbi 2008 1752 1052 500 956 563 1751 95390 0.44 587 153 12455 787 7515					2 7115	86000		3 7319t		28.60	11.28	165.50			0.71		0.26	.46 0.					I4 0.30		
www. zowa trowz 72,040 1504 1504 1504 1504 1504 1504 1504 1					6460 t	80000		45651 U		52.33	12.47	197.2			0.79		0.41	.78 0.		2.10	42 1.30		13 0.29		
bi 2008 15152 108621 7573 2425 2000 9965 42 1211 98580 044 587 1531 23455 2087 2014 1140 200 612 2723 2425 2000 9965 42 2019 98590 044 587 1531 23455 2087 2014 1140 200 612 2014 2010 010 010 010 010 010 010 010 010 01				. (.		86000		7 78809		0000C	11 80	180.61	0350	40.0 7 80	10.0		7 19	2 0 0 7 7		7 77 7	271 QC		14 0.25		
						86000		1 98590	-	58.87	15.31	234.5	5 20.87	20.15	144		960	87 0 87 0		58	75 U 750		01.0 01.0	200	